STANISLAUS COUNTY PLANNING COMMISSION

July 21, 2022

STAFF REPORT

GENERAL PLAN AMENDMENT AND REZONE APPLICATION NO. PLN2021-0108 JAMES BATES RV AND BOAT STORAGE

REQUEST: REQUEST TO AMEND THE GENERAL PLAN AND ZONING DESIGNATIONS OF

18.5 ACRES, FROM URBAN TRANSITION (UT) AND GENERAL AGRICULTURE (A-2-10) TO PLANNED DEVELOPMENT (P-D), TO ALLOW FOR DEVELOPMENT CONSISTENT WITH PERMITTED USES IN THE PLANNED INDUSTRIAL (P-I)

ZONING DISTRICT.

Section, Township, Range:

General Plan Designation:

Community Plan Designation:

Williamson Act Contract No.:

Supervisorial District:

Assessor's Parcel:

Area of Parcel(s): Water Supply:

Sewage Disposal:

Existing Zoning:

Sphere of Influence:

Environmental Review:

Surrounding Land Use:

Present Land Use:

Referrals:

<u>APPLICATION INFORMATION</u>

Property Owner: Eagles and Spartans, LLC (James Bates and

David Bates)

Applicant: James Bates, Data Path, Inc.

Agent/Engineer: Kevin Genasci, Siegfried Engineering
Location: Litt Road, on the southeast corr

Litt Road, on the southeast corner of Plainview and Litt Roads, west of Terminal Avenue and the Burlington Northern Santa Fe

(BNSF) Railroad, in the Modesto area.

1-3-9

One (Supervisor B. Condit) 084-003-011 and -012

See Exhibit J

Environmental Review Referrals 9.6 and 8.9 acres (total 18.5 acres)

City of Modesto City of Modesto Urban Transition

General Agriculture (A-2-10)

City of Modesto

N/A N/A

Negative Declaration

Irrigated crops

Agricultural lands, planted in row crops and orchards, with scattered single-family dwellings in all directions; the BNSF Railroad to the east; Rainbow Fields, Derrel's Mini Storage, and the City of Riverbank to the north; Bel Passi Baseball field to the west; and the City of Modesto's Northeast Corporation Yard, Mary Grogan Community Park, and James Enochs High School to the

south.

RECOMMENDATION

Staff recommends the Planning Commission recommend that the Board of Supervisors approve this request based on the discussion below and on the whole of the record provided to the County. If the Planning Commission decides to recommend approval of this project, Exhibit A provides an overview of all of the findings required for project approval.

PROJECT DESCRIPTION

This is a request to amend the General Plan and zoning designations of 18.5 acres, from Urban Transition (UT) and General Agriculture (A-2-10) to Planned Development (P-D), to allow for development consistent with permitted uses in the Planned Industrial (P-I) zoning district. Specifically, the applicant proposes the development of a recreational vehicle (RV) and boat storage facility; however, other P-I uses may be developed on the site in the future with a use permit. Chapter 21.42 – Planned Industrial District (P-I) of the Stanislaus County zoning ordinance, listing out the currently permitted uses, is provided as Exhibit E of this report.

The project proposes to construct 15 storage buildings, each with a maximum of 28 enclosed RV and boat parking spaces, for a total of 235,000 square feet of buildings with up to 420 parking spaces, and one 1,000 square-foot office, with restrooms, to be constructed in three phases (see Exhibit B – *Maps*, *Site Plan*, *and Elevations*).

Phase 1 will include construction of the office, fencing, landscaping, all required road improvements, the parking lot, signage, on-site lighting, and six (6) storage buildings, approximately 17,000 square feet in size each, for a total of approximately 102,000 square feet of enclosed RV and boat parking spaces. Phase 1 is proposed to begin within three (3) years of project approval.

Phases 2 and 3 will include construction of the remaining square footage of enclosed RV and boat parking spaces, consisting of nine (9) additional buildings made up of approximately 133,000 additional square feet of building space. Phases 2 and 3 are proposed to be initiated based on market demand.

The storage buildings will include electrical for battery charging purposes. No vehicle maintenance and dumping services will occur on-site. Parking areas and drive aisles are proposed to be paved. The site will be fenced with an 8-foot-tall block wall and will be open to customers through a secured access gate, 24 hours a day, seven days a week. One to two employees will be on-site between 9 a.m. and 5 p.m., seven days a week. The project anticipates a maximum of 33 customers per day.

A 6-foot-tall monument sign is proposed to be installed at the gate entry along Litt Road. On-site lighting will include wall lighting on the storage buildings and parking lot light poles, which are proposed to be 15 feet in height. Signage, lighting, landscaping, on-site parking facilities, along with street frontage improvements, along Litt Road will be developed to the City of Modesto's standards. Access will be provided by two driveways, one will be entrance only and the other will be exit only, on Litt Road. The project is proposed to be served with public water and sewer by the City of Modesto. All stormwater will be maintained on-site via an on-site storm drainage basin.

SITE DESCRIPTION

The 18.5-acre project site is located on Litt Road, on the southeast corner of Plainview and Litt Roads, west of Terminal Avenue and the Burlington Northern Santa Fe (BNSF) Railroad, in the Modesto area. The site is made up of two legal parcels, 9.6 and 8.9 acres in size, and is currently planted in irrigated forage crops.

Surrounding land uses include agricultural lands, planted in row crops and orchards, with scattered single-family dwellings in all directions; the BNSF Railroad to the east; Rainbow Fields, Derrel's Mini Storage, and the City of Riverbank to the north; Bel Passi Baseball field to the west; and the City of Modesto's Northeast Corporation Yard, Mary Grogan Community Park, and James Enochs High School to the south. The project is located within the City of Modesto's LAFCO adopted Sphere of Influence.

ISSUES

One letter of opposition has been received from a Modesto resident, Irene Frobose (who owns a 43-acre parcel planted in almonds on the north side of Plainview Road, across from the project site), stating opposition to the project due to concerns with incompatibility of the proposed use with the surrounding agricultural operations and with traffic impacts (see Exhibit G – Opposition letter, received June 23, 2022).

Although the project site has a zoning designation of General Agriculture (A-2-10), it is located within the Local Agency Formation Commission (LAFCO) adopted Sphere of Influence (SOI) of the City of Modesto and is designated as Business-Commercial-Residential (BCR) in the City of Modesto's General Plan Land Use Diagram and as Urban Transition (UT) in the Land Use Element of the Stanislaus County General Plan. The Land Use Element of the General Plan states the purpose of the UT designation is to ensure that land remains in agricultural usage until urban development consistent with a city's general plan designation is approved. Generally, urban development will only occur upon annexation to a city, but such development may be appropriate prior to annexation provided the development is not inconsistent with the land use designation of the general plan of the affected city. The City of Modesto has provided written support of the proposed project and requested that the project meet the City's standards for roadway improvements, including widening, paying, curb, gutter, and sidewalk, as well as landscaping and on-site parking facilities. Additionally, the City of Modesto stated that Claus Road, currently running north to south approximately 1/4 mile east of the project site, is planned to be realigned along the eastern portion of the property, along the Burlington Northern Santa Fe railway, and requested that the developer provide an irrevocable offer of street right-of-way dedication of 165 feet wide for Claus Road including a Class I bikeway. These development standards have been applied to the project.

The project proposes to allow for customer access 24 hours a day, seven days a week, with 33 customers per day on average anticipated, and one to two employees on-site between 9 a.m. and 5 p.m., seven days a week. The County's Agricultural Element's Agricultural Buffer Guidelines states that new or expanding uses approved by a discretionary permit in the A-2 zoning district or on a parcel adjoining the A-2 zoning district should incorporate a minimum 150-foot-wide agricultural buffer setback, or 300-foot-wide buffer setback for people-intensive uses, to physically avoid conflicts between agricultural and non-agricultural uses. Public roadways, utilities, drainage facilities, rivers and adjacent riparian areas, landscaping, parking lots, and similar low peopleintensive uses are permitted uses within the buffer setback area. Alternatives may be approved provided the decision-making body finds that the alternative provides equal or greater protection than the existing buffer standards. Parking is a permitted use within the buffer setback area and, as such, the proposed enclosed parking spaces (the storage buildings) meet the buffer requirements. The proposed on-site office is located 100 feet from the A-2 zoned parcel to the west, which is 50 feet less than the 150-foot agricultural buffer requirement. The applicant is proposing an alternative buffer consisting of a reduced setback and the proposed 8-foot-tall block wall and landscaping around the perimeter of the wall. Any alternative buffer and setback design standards proposed by a project applicant must be referred to the Stanislaus County's Agricultural Commissioner as part of the planning review process prior to consideration by the Planning Commission. The Planning

Commission shall consider the Agricultural Commissioner's referral response in making a determination on the proposed alternative. In no case shall the required standard be reduced, unless the proposed alternative is found to provide equal or greater protection to surrounding agricultural areas. The County's Agricultural Commissioner was referred the project and has not stated any issues with the proposed agricultural buffer alternative. Staff believes that conflicts between surrounding agricultural uses is not anticipated to occur as the office activities will occur indoors and will include intermittent customers and one to two employees per day during operating hours and that the alternative can be found to provide equal protection to the existing buffer standards.

A Vehicle Turning Analysis, looking at passenger vehicles towing boats and for 30-foot motorhomes (referred in the Analysis as "project design vehicles"), was completed by KD Anderson and Associates, Inc., dated March 30, 2022 (see Attachment 5 of Exhibit H - Initial Study, with attachments). The Analysis focused on two intersections, Plainview Road at Litt Road and Plainview Road at Terminal Road, to identify whether the intersections can accommodate the project design vehicles. The Analysis included a swept path analysis and a tracking path analysis. The swept path illustrates the widest path swept by the sides and overhang of the vehicle while the tracking path illustrates the wheel paths of the project design vehicle. The results of these paths indicated whether a project design vehicle can travel the route without leaving the roadway, and whether the project design vehicle envelope could be impeded by existing conditions. The Plainview Road/Terminal Road intersection is a four-way intersection with stop control along Plainview Road. A rail line is present west of and paralleling Terminal Road, with about 100 feet separating the centerlines of both. The rail line was considered with regard to storage of eastbound project design vehicles at the intersection assuming the railroad gates are activated while a vehicle is waiting to enter the intersection. Additionally, all utility poles and railroad structures (crossing gates) were considered with regard to the swept path of the project design vehicles while the tracking path was used to determine whether the project design vehicles would leave the roadway. Based on the ability of the project design vehicles to complete turns at the intersection, the Analysis identifies whether improvements are needed to allow project-related vehicles to make turns without leaving the paved surface, encroaching into an opposing travel lane or interfering with existing facilities off the travel way. The spatial database used for the Analysis included Google Earth imagery from September 2020. The Analysis determined that both project design vehicle types can complete westbound to southbound left turns at the Plainview Road/Litt Road intersection. However, to allow motorhomes to complete the northbound to eastbound right turn at the intersection additional paving will be required in the southeast quadrant, which has been incorporated into the project's development standards. Both project design vehicles can complete turns from and to Terminal Road at the Plainview Road intersection.

Upon reviewing the Vehicle Turning Analysis, the City of Modesto concurred with its conclusion and recommendation for additional paving on the southeast quadrant of the Plainview/Litt Road intersection. The County's Department of Public Works also reviewed the Analysis and requested that, in addition to the passenger vehicles towing boats or 30-foot motorhomes, that a 40-foot recreational vehicle (RV) and pickup truck/40-foot RV combo be analyzed. Additionally, County Public Works identified that the other planned industrial uses that have been requested to be permitted by the project would require additional traffic analysis prior to being approved. The applicant responded to County Public Works request with clarification that the size of the parking stalls will not allow for 40-foot RVs which is why they were not included in the Analysis. Ultimately, County Public Works accepted the Analysis and the requirement for additional paving along the Litt Road/Plainview Road intersection, but required that prior to development of any additional planned industrial uses that additional Analysis be performed prior to approval. Accordingly, the requirement for paving of the Litt Road/Plainview Road intersection and a requirement that additional land use entitlements be obtained, in the form of a use permit, prior to development of any additional uses

permitted in the planned industrial zoning district, and any additional environmental review be performed as appropriate, have been incorporated into the development standards for the project. Additionally, County Public Works is requiring that all access to and from the project site be taken from Litt Road and that road improvements be made to the applicable city standards.

County Public Works was originally requiring that the developer pay their fair share for improvements to the intersection of Plainview Road and Terminal Avenue. However, in lieu of paying its fair share, County Public Works would also allow the developer to make improvements to the intersection of Plainview Road and Terminal Avenue and the at-grade railroad crossing to accommodate an appropriate project design vehicle for the proposed use, to the satisfaction of the Department of Public Works. Due to safety concerns associated with the railroad crossing, County Public Works has amended its condition to require that prior to issuance of any grading permit or building permit, that the applicant complete a vertical and horizontal vehicular movement analyses and make required improvements identified by said analysis to the intersection of Plainview Road and Terminal Avenue and the at-grade railroad crossing to accommodate any vehicle for the proposed use. This project has been referred to the Burling Northern Santa Fe Railroad and no comments have been received.

GENERAL PLAN CONSISTENCY

General Plan Amendments affect the entire County and any evaluation must give primary concern to the County as a whole; therefore, a fundamental question must be asked in each case: "Will this amendment, if adopted, generally improve the economic, physical and social well-being of the County in general?" Additionally, the County in reviewing General Plan amendments shall consider how the levels of public and private service might be affected; as well as how the proposal would advance the long-term goals of the County. In each case, in order to take affirmative action regarding a General Plan Amendment application, it must be found that the General Plan Amendment will maintain a logical land use pattern without detriment to existing and planned land uses and that the County and other affected government agencies will be able to maintain levels of service consistent with the ability of the government agencies to provide a reasonable level of service. In the case of a proposed amendment to the Land Use diagrams of the Land Use Element, an additional finding that the amendment is consistent with the goals and policies of the General Plan must also be made.

This project includes a request to amend the General Plan Land Use designation of two parcels from Urban Transition (UT) to Planned Development (P-D). The Land Use Element of the General Plan states the purpose of the UT designation is to ensure that land remains in agricultural usage until urban development consistent with a city's general plan designation is approved. Generally, urban development will only occur upon annexation to a city, but such development may be appropriate prior to annexation provided the development is not inconsistent with the land use designation of the general plan of the affected city. If this is to occur, a change in the General Plan designation consistent with the adopted goals and policies to some other land use designation shall be required. The Land Use Element of the General Plan describes the P-D designation as a designation intended for land which, because of demonstrably unique characteristics, may be suitable for a variety of uses without detrimental effects on other properties.

The project site is located in the City of Modesto's Local Agency Formation Commission (LAFCO) adopted Sphere of Influence (SOI). The project site is designated as Business-Commercial-Residential (BCR) in the City of Modesto's General Plan Land Use Diagram. For projects located within a LAFCO adopted SOI, the County's General Plan SOI policy states that development, other than agricultural uses and churches, which requires discretionary approval from incorporated cities, shall be referred to the City for preliminary approval. The project shall not be approved by the

County unless written communication is received from the City memorializing their approval. If approved by the City, the City should specify what development standards are necessary to ensure that development will comply with city development standards. Goal Five, Policy 26 of the Land Use Element states that development must meet the applicable development standards of the affected city. Approval from a city does not preclude the County's decision-making bodies from exercising discretion, and they may either approve or deny the project.

As discussed in the Issues section above, in accordance with the County's General Plan SOI policy, the project was referred to the City of Modesto, who responded with support for the project and a request that the project be developed to City standards and that a street right-of-way dedication for the realignment of Claus Road be provided.

As discussed in the Issues section of this report, the project is proposing an alternative buffer consisting of a reduced setback and the proposed 8-foot-tall block wall and landscaping around the perimeter of the wall. Staff believes that conflicts between surrounding agricultural uses is not anticipated to occur as the office activities will occur indoors and will include intermittent customers and one to two employees per day during operating hours and that the alternative can be found to provide equal protection to the existing buffer standards.

During the project referral process, a response was received from the Department of Conservation (DOC) requesting the use of permanent agricultural conservation easements, on land of at least equal quality and size, to compensate for the loss of agricultural land resulting from this project. While the project site is currently in agricultural production and zoned General Agriculture (A-2), the current UT designation recognizes that the site is in transition and will ultimately be developed into a non-agricultural use. Goal Two, Policy 2.15, Implementation Measure One, of the Stanislaus County General Plan's Agricultural Element states that farmland mitigation should be applied consistent with the Farmland Mitigation Program Guidelines presented in Appendix B of the Agricultural Element of the General Plan. According to Appendix B, the Farmland Mitigation Program shall apply to any development project requiring a General Plan or Community Plan amendment from 'Agriculture' to a residential land use designation of the Stanislaus County General Plan. Accordingly, the Farmland Mitigation Program is not applicable to the proposed project as it does not involve an amendment from an 'Agricultural' designation to a residential designation.

Staff believes that the proposed project is consistent with the General Plan policies discussed above.

ZONING ORDINANCE CONSISTENCY

The project proposes to rezone the project site from General Agriculture (A-2-10) to Planned Development (P-D) to allow for development consistent with permitted uses in the Planned Industrial (P-I) zoning district. Specifically, the applicant proposes the development of a recreational vehicle (RV) and boat storage facility; however, other P-I uses may be developed on the site in the future with a use permit.

To approve a rezone, the Planning Commission must find that it is consistent with the General Plan. Pursuant to the General Plan, land within a P-D designation should be zoned A-2 until development occurs through P-D zoning. Therefore, if approved, the proposed new P-D zoning would be consistent with the General Plan.

As stated in the Project Description and General Plan Consistency discussion of this report, the project will need to meet City of Modesto development standards including, but not limited to landscaping, fencing, lighting, parking, and road improvements. Development Standards identified

by the City of Modesto have been added to the project to ensure all development occurs to City standards.

Staff believes that the proposed project is consistent with the zoning ordinance.

ENVIRONMENTAL REVIEW

Pursuant to the California Environmental Quality Act (CEQA), the proposed project was circulated to interested parties and responsible agencies for review and comment and no significant issues were raised (see Exhibit J – *Environmental Review Referrals*). An initial study was circulated from June 7, 2022 to July 11, 2022 (see Exhibit H – *Initial Study, with Attachments*).

The San Joaquin Valley Air Pollution Control District (SJVAPCD) responded to an Early Consultation project referral requesting that a more detailed preliminary review of the project's construction and operational emissions and potential air impacts related to Toxic Air Contaminants, Ambient Air Quality Standards, and Hazards and Odors be addressed. Accordingly, an Air and Health Risk Assessment Memo, dated March 23, 2022, was prepared by BaseCamp Environmental, Inc. The analysis found that the project would have less than significant impacts to air quality, health risk, and greenhouse gases. The Air and Health Risk Assessment Memo was incorporated into the Initial Study prepared for the project (see Attachment 1 of Exhibit H - Initial Study, with attachments). In response to the CEQA Initial Study referral, the SJVAPCD noted that, according to the project documentation, the total proposed area of new floor surface area is approximately 235,000 square feet. The total new proposed floor surface area input into the CalEEMod model to calculate emissions from the project was 111,850 square feet; however, the SJVAPCD noted that although there is a discrepancy in the square footage of proposed new construction in the project description and the CalEEMod run, it is anticipated that project specific annual criteria pollutant emissions from construction and operation are not expected to exceed any of the significant thresholds as identified in the District's Guidance for Assessing and Mitigating Air Quality Impacts (GAMAQI). The SJVAPCD response also recommended the project incorporate the cleanest offroad construction practices, vegetative barriers, electric lawn care equipment, solar power systems, and electric vehicle charging. The Initial Study found the project to be below the thresholds of significance for air quality, energy, and greenhouse gases without application of these recommended best practices and accordingly the recommendations may be implemented at the discretion of the developer.

A referral response was received from the Stanislaus County Environmental Review Committee and from the County Department of Public Works requesting that a Traffic Impact Assessment be prepared for the project. As discussed in the Issues section of this report a Vehicle Turning Analysis was completed by KD Anderson and Associates, Inc., dated March 30, 2022. The Analysis looked at passenger vehicles towing boats and for 30-foot-long motorhomes at two intersections, Plainview Road at Litt Road and Plainview Road at Terminal Road, to identify whether the intersections can accommodate the project design vehicles. The Analysis determined the need for additional paving to be installed at the southeast quadrant of the Plainview Road/Litt Road intersection, which has been incorporated into the development standards applied to this project. A development standard requiring improvements to the intersection of Planview Road and Terminal Avenue and at the atgrade railroad crossing have also been added to the project to address safety concerns. Impacts associated with the project are expected to have a less than significant impact with development standards in place.

Accordingly, a Negative Declaration has been prepared for approval, prior to action on the project. The project is considered to have a less than significant impact with mitigation measures included (see Exhibit I – *Negative Declaration*). Development Standards reflecting referral responses have

also been placed on the project (see Exhibit C – Development Standards).

Note: Pursuant to California Fish and Game Code Section 711.4, all project applicants subject to the California Environmental Quality Act (CEQA) shall pay a filing fee for each project; therefore, the applicant will further be required to pay **\$2,605.00** for the California Department of Fish and Wildlife (formerly the Department of Fish and Game) and the Clerk-Recorder filing fees. The attached Conditions of Approval ensure that this will occur.

Contact Person: Kristin Doud, Deputy Director, (209) 525-6330

Attachments:

Exhibit A - Findings and Actions Required for Project Approval

Exhibit B - Maps, Site Plan, and Elevations

Exhibit C - Development Standards Exhibit D - Development Schedule

Exhibit E - Chapter 21.42 – Planned Industrial District (P-I)

Exhibit F - City of Modesto Response Letter, dated February 15, 2022

Exhibit G - Opposition letter, received June 23, 2022

Exhibit H - Initial Study, with attachments

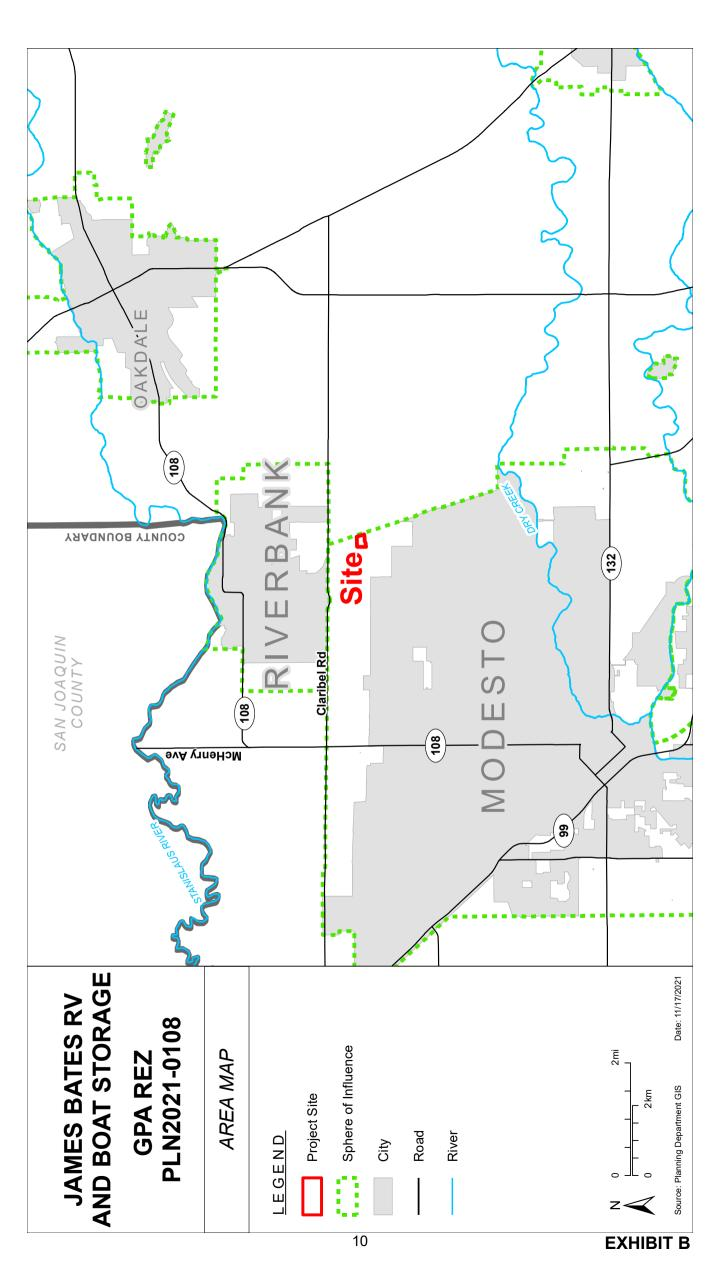
Exhibit I - Negative Declaration

Exhibit J - Environmental Review Referrals

 $I:\pLanning\staff\ Reports\gpa\subseteq 2021\plue\subseteq 21-0108\ -\ JAMES\ BATES\ RV\ \&\ BOAT\ STORAGE\plue\subseteq 2000\label{eq:lanning} LANNING\ COMMISSION\subseteq 21-0108\ -\ JAMES\ BATES\ RV\ \&\ BOAT\ STORAGE\subseteq 2000\subseteq 21-0108\ -\ JAMES\ BATES\ RV\ \&\ BOAT\ STORAGE\subseteq 2000\subseteq 21-0108\ -\ JAMES\ BATES\ RV\ \&\ BOAT\ STORAGE\subseteq 2000\subseteq 21-0108\ -\ JAMES\ BATES\ RV\ \&\ BOAT\ STORAGE\subseteq 2000\subseteq 21-0108\ -\ JAMES\ BATES\ RV\ \&\ BOAT\ STORAGE\subseteq 2000\subseteq 21-0108\ -\ JAMES\ BATES\ RV\ \&\ BOAT\ STORAGE\subseteq 2000\subseteq 21-0108\ -\ JAMES\ BATES\ RV\ \&\ BOAT\ STORAGE\subseteq 21-0108\ -\ JAMES\ BATES\ RV\ \&\ BOAT\ STORAGE\subseteq 21-0108\ -\ JAMES\ BATES\ RV\ \&\ BOAT\ STORAGE\subseteq 21-0108\ -\ JAMES\ BATES\ RV\ BATES\ RV\$

Findings and Actions Required for Project Approval

- 1. Adopt the Negative Declaration pursuant to CEQA Guidelines Section 15074(b), by finding that on the basis of the whole record, including the Initial Study and any comments received, that there is no substantial evidence the project will have a significant effect on the environment and that the Negative Declaration reflects Stanislaus County's independent judgment and analysis.
- Order the filing of a Notice of Determination with the Stanislaus County Clerk-Recorder's Office pursuant to Public Resources Code Section 21152 and CEQA Guidelines Section 15075.
- 3. Find, based on the discussion in this report, and the whole of the record that:
 - a. The General Plan Amendment will maintain a logical land use pattern without detriment to existing and planned land uses.
 - b. The County and other affected governmental agencies will be able to maintain levels of service consistent with the ability of the governmental agencies to provide a reasonable level of service.
 - c. The amendment is consistent with the General Plan goals and policies.
 - d. The alternative to the Agricultural Buffer Standards applied to this project provides equal or greater protection than the existing buffer standards.
 - e. The project will increase activities in and around the project area, and increase demands for roads and services, thereby requiring dedication and improvements.
- 4. Find that the proposed Planned Development zoning is consistent with the proposed Planned Development General Plan designation.
- 5. Approve General Plan Amendment and Rezone Application No. PLN2021-0108 James Bates RV and Boat Storage, subject to the attached Development Standards and Development Schedule.
- 6. Introduce, waive the reading, and adopt an ordinance for the approved General Plan Amendment and Rezone Application No. PLN2021-0108 James Bates RV and Boat Storage.









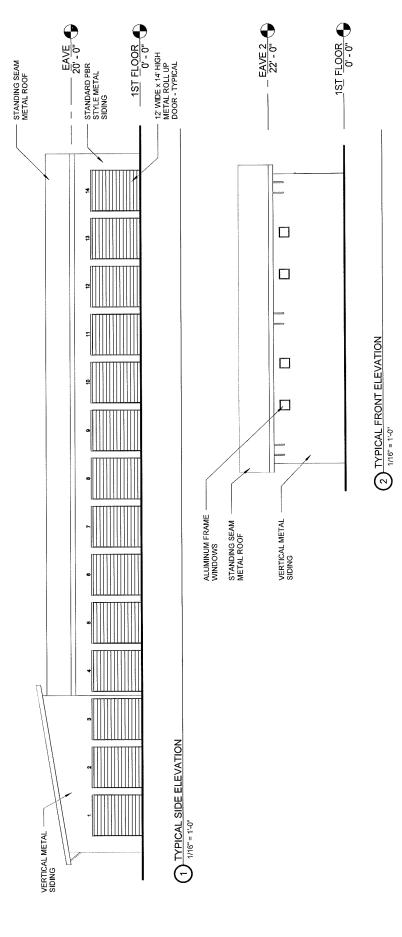






PROPOSED SITE PLAN LIIT ROAD - RV & BOAT STORAGE

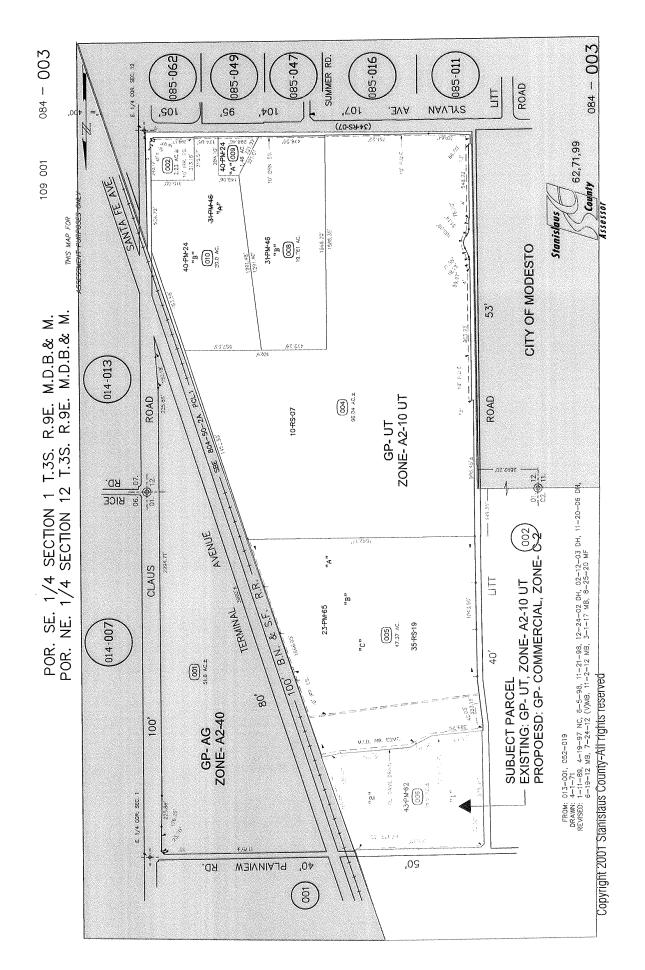


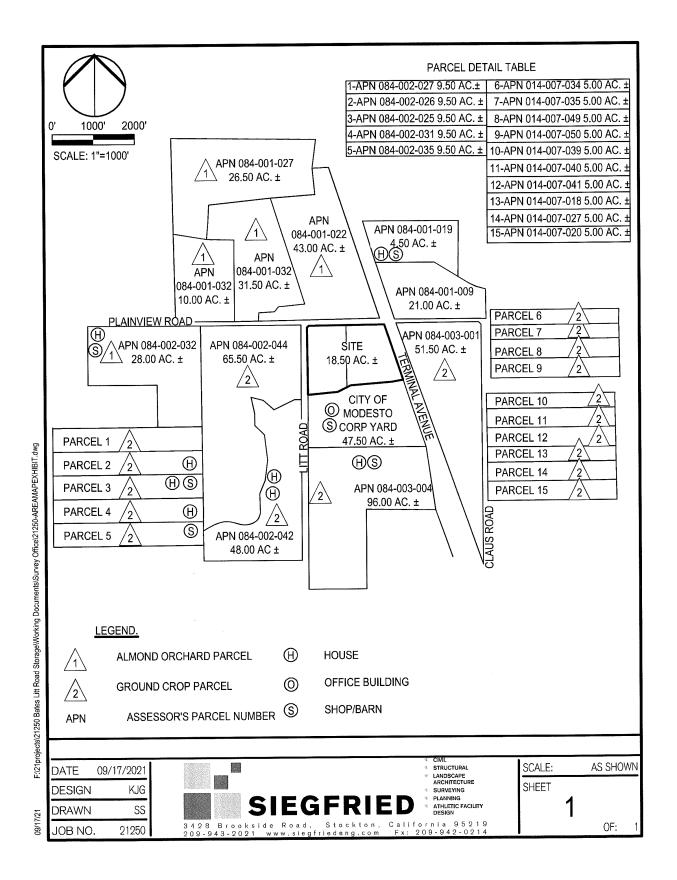


EXTERIOR ELEVATIONS

LITTROAD - RV & BOAT STORAGE







19 EXHIBIT B-9

DEVELOPMENT STANDARDS

GENERAL PLAN AMENDMENT AND REZONE APPLICATION NO. PLN2021-0108 JAMES BATES RV AND BOAT STORAGE

Department of Planning and Community Development

- 1. Use(s) shall be conducted as described in the application and supporting information (including the plot plan) as approved by the Planning Commission and/or Board of Supervisors and in accordance with other laws and ordinances.
- 2. Uses other than boat and recreational vehicle storage, as permitted within Chapter 21.42 Planned Industrial District (P-I) of the Stanislaus County Zoning Ordinance, including uses determined by the Planning Director to be similar, may not be developed without first obtaining a use permit
- 3. Pursuant to Section 711.4 of the California Fish and Game Code (effective January 1, 2014), the applicant is required to pay a California Department of Fish and Wildlife (formerly the Department of Fish and Game) fee at the time of filing a "Notice of Determination." Within five (5) days of approval of this project by the Planning Commission or Board of Supervisors, the applicant shall submit to the Department of Planning and Community Development a check for \$2,605.00, made payable to Stanislaus County, for the payment of California Department of Fish and Wildlife and Clerk-Recorder filing fees.
 - Pursuant to Section 711.4 (e) (3) of the California Fish and Game Code, no project shall be operative, vested, or final, nor shall local government permits for the project be valid, until the filing fees required pursuant to this section are paid.
- 4. Developer shall pay all Public Facilities Impact Fees and Fire Facilities Fees as adopted by Resolution of the Board of Supervisors. The fees shall be payable at the time of issuance of a building permit for any construction in the development of the project and shall be based on the rates in effect at the time of building permit issuance.
- 5. The applicant/owner is required to defend, indemnify, or hold harmless the County, its officers, and employees from any claim, action, or proceedings against the County to set aside the approval of the project which is brought within the applicable statute of limitations. The County shall promptly notify the applicant of any claim, action, or proceeding to set aside the approval and shall cooperate fully in the defense.
- 6. During any future construction, if any human remains, significant or potentially unique, are found, all construction activities in the area shall cease until a qualified archeologist can be consulted. Construction activities shall not resume in the area until an on-site archeological mitigation program has been approved by a qualified archeologist. The Central California Information Center shall be notified if the find is deemed historically or culturally significant.
- 7. Any construction resulting from this project shall comply with standardized dust controls adopted by the San Joaquin Valley Air Pollution Control District (SJVAPCD) and may be subject to additional regulations/permits, as determined by the SJVAPCD.

20 **EXHIBIT C**

DRAFT

- 8. The Department of Planning and Community Development shall record a Notice of Administrative Conditions and Restrictions with the County Recorder's Office within 30 days of project approval. The Notice includes: Conditions of Approval/Development Standards and Schedule; any adopted Mitigation Measures; and a project area map.
- 9. Prior to issuance of any building permit for a new building or structure with exterior lighting or the installation of any free standing exterior lighting, a photometric lighting plan shall be submitted for review and approval by the Planning Department. All exterior lighting shall be designed (aimed down and toward the site) to provide adequate illumination without a glare effect. This shall include, but not be limited to, the use of shielded light fixtures to prevent skyglow (light spilling into the night sky) and the installation of shielded fixtures to prevent light trespass (glare and spill light that shines onto neighboring properties). Any freestanding lighting shall be limited to 15 feet in height.
- 10. All landscaped areas, fences, and walls shall be maintained in an attractive condition and in compliance with the approved final landscape and irrigation plan. The premises shall be kept free of weeds, trash, and other debris. Dead or dying plants shall be replaced with materials of equal size and similar variety within 30 days, at the property owner's expense.
- 11. Noise levels associated with all on-site activities shall not exceed the maximum allowable noise levels as set forth in the Stanislaus County Code or the Stanislaus County General Plan. In the event of a verified noise complaint, being received by Stanislaus County, the property owner/operator shall be responsible for hiring a certified noise consultant, approved by the Stanislaus County Planning Director, to evaluate noise impacts and to identify appropriate mitigation for any identified noise impacts. The property owner/operator may arrange to pay for the County's actual costs of hiring a certified noise consultant. The property owner/operator shall implement any resulting mitigation measures required to reduce noise to allowable levels within the time frame specified by the County. The certified noise consultant's evaluation shall be completed and submitted to Stanislaus County Planning Department within 60 days of written notice being delivered to the property owner/operator. If determined necessary by the Planning Department, the property owner/operator shall pay for the County's costs to hire a third party to review the noise assessment.
- 12. No operations shall be conducted on any premises in such a manner as to cause an unreasonable amount of noise, odor, dust, smoke, vibration, or electrical interference detectable off the site.
- 13. Signage shall meet the City of Modesto's standards and shall be limited to one 6-foot-tall monument sign, wall signage, and directional signs as approved by the Planning Director or appointed designee(s) and the City of Modesto prior to installation. No freestanding pole or cabinet wall signs shall be permitted.
- 14. Landscaping, signage, paving, setbacks, and on-site parking facility requirements shall be developed to the City of Modesto's standards. The applicant/developer shall be required to have plans reviewed and approved by the City of Modesto prior to issuance of any grading or building permit.
- 15. A merger shall be completed for the two legal parcels included in the project or an irrevocable reciprocal access easement shall be recorded to maintain access between the two parcels. No structures shall be located over property lines.

DRAFT

Department of Public Works

- 16. No parking, loading, or unloading of vehicles will be permitted within the Stanislaus County road right-of-way.
- 17. The developer will be required to install or pay for the installation of any signs and/or markings, if warranted.
- 18. An encroachment permit shall be obtained for any work being done in the Stanislaus County road right-of-way.
- 19. The applicant shall pay all applicable Public Facilities Fees (PFF) Regional Transportation Impact Fees (RTIF) fees.
- 20. All new utilities shall be underground and located in public utility easements. A 10-foot-wide public utility easement (P.U.E.) shall be located adjacent to all public right-of-way.
- 21. All access shall be taken from Litt Road. No access shall be taken from Plainview Road.
- 22. Prior to issuance of any grading or building permit, the developer shall complete a vertical and horizontal vehicular movement analysis and make required improvements identified by said analysis to the intersection of Plainview Road and Terminal Avenue and the at-grade railroad crossing to accommodate any vehicle for the proposed use, to the satisfaction of the County Department of Public Works.
- 23. Additional paving shall be installed at the southeast quadrant of the Plainview Road/Litt Road intersection, as approved by the County Department of Public Works.
- 24. Prior to the County Department of Public Works doing any plan review or inspections associated with the development, the applicant shall sign a "Plan Check/Inspection Agreement" and post a \$5,000.00 deposit with Public Works.
- 25. Prior to the final of any grading or building permit, the applicant shall make road frontage improvements along the parcel frontage of Litt Road and Plainview Road. The improvements shall meet City of Modesto standards. Improvement plans shall be submitted to the County Department of Public Works and to the City of Modesto for review and approval.
- 26. A financial guarantee in a form acceptable to the County Department of Public Works shall be deposited for the street improvements installation along the frontage on Litt Road and Plainview Road prior to the issuance of any building or grading permit.
- 27. An engineer's estimate shall be provided for the road improvements to determine the amount of the financial guarantee. This shall be submitted prior to issuance of any building or grading permit and after the road improvements have been approved by the County Department of Public Works and the City of Modesto.
- 28. All driveway locations, widths, and median openings shall be approved by the County Department of Public Works.

- 29. A grading, drainage, and erosion/sediment control plan for the project site shall be submitted for any building permit that will create a larger or smaller building footprint. The grading and drainage plan shall include the following information:
 - A. The plan shall contain drainage calculations and enough information to verify that runoff from project will not flow onto adjacent properties and Stanislaus County road right-of-way. The County Department of Public Works will review and approve the drainage calculations.
 - B. For projects greater than one acre in size, the grading drainage and erosion/sediment control plan shall comply with the current State of California National Pollutant Discharge Elimination System (NPDES) General Construction Permit. A Waste Discharge Identification Number (WDID) and a copy of the Notice of Intent (NOI) and the project's Storm Water Pollution Prevention Plan (SWPPP) shall be provided prior to the approval of any grading, if applicable.
 - C. The applicant of the grading permit shall pay the current Stanislaus County Public Works weighted labor rate for review of the grading plan.
 - D. The applicant of the grading permit shall pay the current Stanislaus County Public Works weighted labor rate for all on-site inspections. The Public Works inspector shall be contacted 48 hours prior to the commencement of any grading or drainage work on-site.

<u>Department of Environmental Resources</u>

- 30. The applicant shall contact the Department of Environmental Resources (DER) regarding appropriate permitting requirements for hazardous materials and/or wastes. Applicant and/or occupants handling hazardous materials or generating hazardous wastes must notify DER relative to the following:
 - A. Permits for the underground storage of hazardous substances at new or modified tank facilities.
 - Requirements for registering as a handler of hazardous materials in the County.
 - C. Submittal of Hazardous Materials Business information into the California Electronic Reporting System (CERS) by handlers of materials in excess of 55 gallons or 500 pounds of hazardous material, or of 200 cubic feet of compressed gas.
 - D. The handling of acutely hazardous materials may require the preparation of a Risk Management Prevention Program, which must be implemented prior to operation of the facility. The list of acutely hazardous materials can be found in SARA, Title III, Section 302.
 - E. Generators of hazardous waste must notify the Department relative to the: (1) quantities of waste generated; (2) plans for reducing wastes generated; and (3) proposed waste disposal practices. Generators of hazardous waste must also use the CERS database to submit chemical and facility information to DER.
 - F. Permits for the treatment of hazardous waste on-site will be required from the Hazardous Materials Division of DER.

DRAFT

31. Prior to the issuance of any building permit, a fully executed "Will-Serve Letter" from the City of Modesto for sewer and water services to the parcel shall be provided.

Building Permits Division

32. Building permits are required and the project must conform to the California Code of Regulations, Title 24.

Local Agency Formation Commission (LAFCO)

33. LAFCO review and approval of an out-of-boundary service extension shall be obtained prior to extension of sewer and water services by the City of Modesto to serve the project.

City of Modesto

- 34. A Will Serve letter and an Outside Service Agreement shall be obtained from the City of Modesto for the sewer and water connection, and connection fees paid to the City prior to any connections to the City's utility mains.
- 35. A 12-inch water main and a 21-inch sewer main shall be constructed, at the developer's expense, in Litt Road connecting to the existing North/South 12-inch water main and 21-inch sewer main in Litt Road extending approximately 700 feet north, to the northerly property line of the proposed development. The design of the connecting water and sewer mains shall be per City of Modesto standards and shall be designed by a registered engineer authorized to perform such work. The proposed design shall be approved by the City and all costs associated with its design, installation, and permits shall be borne by the developer.
- 36. The construction and inspection of the water and sewer mains shall be completed by September 30, 2023; otherwise an application for extension must be submitted to the City for review and issuance for an additional year.
- 37. An Outside Service Agreement with the City of Modesto shall be submitted and approved by the City Council after construction by the developer and inspection approved by the City of the water and sewer mains. The applicable processing fee shall be paid at such time.
- 38. The final approval of water and sewer services shall be contingent upon the property owner/developer receiving the appropriate land use entitlements from the County, and approval from LAFCO.
- 39. The project shall dedicate sufficient street right-of-way to provide 35 feet from centerline for Litt Road and shall provide full street improvements, including paving, curb, gutter, sidewalk, and storm drainage improvements to City standard.
- 40. The project shall dedicate sufficient street right-of-way to provide 30 feet from centerline for Plainview Road and shall provide full street improvements, including paving, curb, gutter, sidewalk, and storm drainage improvements to City standard.
- 41. Claus Road is planned to be along the eastern edge of the property. The project shall provide an irrevocable offer of street right-of-way dedication of 165 feet wide for Claus Road including a Class I bikeway. The area within the irrevocable offer of street right-of-way for Claus Road may not be used for any type of storage without further discretionary approval. No structures are allowed within the irrevocable offer of street right-of-way

- area. County or agency of jurisdiction shall notify owner one (1) year in advance of change in the land use of the area to a road.
- 42. The minimum setback for buildings, parking areas, and fences shall be 15 feet from all street frontages based on ultimate street right-of-way.
- 43. Any opened fencing that is installed along the street frontages shall be wrought iron.
- 44. All parking areas and driveways shall be paved.
- 45. The project shall maintain all stormwater on-site, in accordance with current County standards.
- 46. Prior to issuance of a building or grading permit, a landscape and irrigation plan shall be submitted to the Stanislaus County Planning Department and the City of Modesto's Park Planning and Development Division for review and approval. Landscape and irrigation plans shall meet current State of California water use requirements, Modesto Municipal Code requirements, and City of Modesto standards at the time of submittal. A landscape inspection shall be scheduled with the Stanislaus County Planning Department and passed prior to final of any grading or building permit.
- 47. On-site parking shall meet City of Modesto parking standards. Applicant shall install parking lot shade trees per Modesto Municipal Code requirements for all customer and employee parking stalls; one (1) shade tree for every eight (8) parking spaces for all parking stall locations, located within seven (7) feet of stalls. Parking planters shall be a minimum of ten (10) feet wide to accommodate the shade tree requirement.
- 48. Applicant shall provide street trees 35 feet on center adjacent to Litt Road.
- 49. Hydrant spacing and distribution for this project is 300 feet on center of the roadway frontage. On-site fire hydrants are required.
- 50. Fire access roads or fire lanes conforming to California Fire Code Section 505 and Stanislaus County Standards shall be provided. Fire lanes shall have a minimum width of 25 feet, provided with an all-weather surface that will withstand the imposed load of a 75,000-pound apparatus. Turns or changes in direction of the fire lane shall be designed with 30 feet inside and 50 feet outside turning radius.

Modesto Irrigation District (MID)

- 51. MID records show there may be an existing private open-channel ditch that lies along the north property line of the project site and an existing privately-owned pipeline within Litt Road near the intersection of Litt and Plainview Roads. If the property owner or developer plan to abandon the existing pipeline in place, the east side of the control box that lies on the west side of Litt Road shall be plugged and the pipeline on the east side of Litt Road within the project site shall be plugged, in accordance with MID standards.
- 52. There is an existing open-channel ditch known as the Cavil Drainage District (Improvement District No. 6-D) that lies along the east and south property line of the project site. The Cavil Drainage Ditch must be upgraded, replaced and/or relocated as required by MID. All costs associated with design, approval and analysis of relocation shall be at the Developer's expense. The existing Cavil Drainage Ditch must be replaced within the footprint of the

proposed project with a pipeline strength that meets HS20-44 loading requirements. Pressure manholes must be installed per MID standards and located no more than 500 feet apart.

- 53. A 20-foot irrigation easement for the new Cavil Drainage pipeline shall be dedicated to MID by separate easement and noted on the final plans.
- 54. Draft improvement plans shall be submitted to MID's Civil Engineering Department for review and approval prior to the start of any construction. Any existing or proposed improvements within the irrigation easement must be submitted to MID's Civil Engineering Department for review and approval. Permitted improvements within the easement area will require a License Agreement with MID.
- 55. The size and location of the existing irrigation facilities that lie within the project area must be located and verified in the field and shown on the proposed plans prior to any construction.
- 56. The property owner shall enter into a License Agreement with MID for any existing encroachments or proposed improvements within the MID drainage easement.
- 57. All work within MID right-of-way must be completed to MID standards.
- 58. All work that may impact irrigation facilities must be completed during the non-irrigation season (typically November 1st to March 1st).
- 59. If the property owner/developer has no plans to use MID irrigation water, MID's Water Operations Department shall be contacted to request a Sign-Off of Irrigation Facilities form for the parcels.
- 60. Extreme caution shall be used when operating heavy equipment, handheld tools, or any other type of equipment near the existing MID electric lines and cables due to the presence of high voltage within and adjacent to the project area. This includes 69,000 volts overhead transmission and 12,000 volts overhead primary facilities. Assume all overhead electric facilities are energized.
- 61. Existing MID easements for protection of overhead electrical facilities are to remain. Overhead secondary cable shall be protected by a minimum 20-foot-wide easement centered on the overhead cable. Overhead primary cable shall be protected by a minimum 30-foot-wide easement centered on the overhead cable.
- 62. Existing MID easements for protection of underground electrical facilities are to remain. Underground secondary cable shall be protected by a minimum 5-foot-wide easement centered on the underground cable. Underground primary cable shall be protected by a minimum 10-foot-wide easement centered on the underground cable.

Central Valley Regional Water Quality Control Board

63. Project shall obtain all applicable permits in accordance with the National Pollutant Discharge Elimination System (NPDES) and land discharge Waste Discharge Requirements (WDRs). All wastewater discharges must comply with the Antidegradation Policy (State Water Board Resolution 68-16) and the Antidegradation Implementation Policy contained in the Basin Plan.

GPA REZ PLN2021-0108 Development Standards July 21, 2022 Page 8 **DRAFT**

64. Prior to ground disturbance or issuance of a building permit, the Central Valley Regional Water Quality Control Board shall be consulted to obtain any necessary permits and to implement any necessary measures, including but not limited to Construction Storm Water General Permit, Phase I and II Municipal Separate Storm Sewer System (MS4) Permits, Industrial Storm Water General Permit, Clean Water Act Section 404 Permit, Clean Water Act Section 401 Permit (Water Quality Certification), Waste Discharge Requirements, Dewatering Permit, Low or Limited Threat General NPDES Permit, NPDES Permit or any other applicable Regional Water Quality Control Board permit.

San Joaquin Valley Air Pollution Control District (SJVAPCD)

65. The proposed project shall obtain all applicable SJVAPCD permits. Prior to the start of construction, the property owner/operator shall contact the District's Small Business Assistance Office at (559) 230-5888 to determine if an Authority to Construct (ATC) is required, or if any other District rules or permits are required.

Please note: If Conditions of Approval/Development Standards are amended by the Planning Commission or Board of Supervisors, such amendments will be noted in the upper right-hand corner of the Conditions of Approval/Development Standards; new wording will be in **bold** font, and deleted wording will have a line through it.

DEVELOPMENT SCHEDULE

GENERAL PLAN AMENDMENT AND REZONE APPLICATION NO. PLN2021-0108 JAMES BATES RV AND BOAT STORAGE

- Construction of Phase 1 shall begin within three (3) years of project approval.
- Construction of Phases 2 and 3 will be initiated based on market demand.
- Issuance of any building permit after the time frames designated above for construction of a building shall be subject to a staff approval permit to allow modification to development standards as determined necessary by the Planning Director.

CHAPTER 21.42

PLANNED INDUSTRIAL DISTRICT (PI)

SECTIONS:

21.42.010	APPLICABILITY
21.42.020	PERMITTED USES
21.42.025	USES REQUIRING A USE PERMIT
21.42.030	ZONING ADOPTION OR CHANGE
21.42.040	DEVELOPMENT PLAN
21.42.050	DEVELOPMENT STANDARDS
21.42.060	HEIGHT LIMITS
21.42.070	BUILDING SITE AREA
21.42.080	YARDS
21.42.090	MAP NUMBERING
21.42.100	NONCOMPLIANCE

21.42.010 APPLICABILITY

The regulations set forth in this chapter shall apply in all PI districts and shall be subject to the provisions of Chapter 21.08 and other provisions of this title not inconsistent with the specific regulations set forth in this chapter. (Ord. CS 256, Sec. 1 (part), 1987).

21.42.020 PERMITTED USES

Uses permitted when consistent with the general plan and existing uses upon adoption of a development plan according to procedures set forth in this title for zoning changes (Chapter 21.108).

- A. Ambulance and armored car service;
- B. Animal hospitals;
- C. Appliance repair;
- D. Auto parts establishment, wholesale only;
- E. Body and paint shops;
- F. Bottling plant;
- G. Building materials yard;
- H. Bus and truck terminal;
- I. Cabinet shops;
- J. Cleaning and dyeing establishments;

21.42.020 Permitted uses

K. Clinics; L. Compounding and packaging of cosmetics, pharmaceutical and toiletries; M. Contractor's yards; N. Crop farming and the dwellings and outbuildings appurtenant to crop farming: Ο. Cultured marble manufacture; Ρ. Express office; Q. Farm and garden supply, wholesale only; R. Farm equipment service; S. Farm implement manufacture; T. Food processing, packaging, and storage, including milk products, fruits, nuts, vegetables, blended foods, candies, nonalcoholic beverages, preserves, bakery goods and frozen foods provided adequate sewage treatment facilities and capacity are available; U. Fork lift sales/service; ٧. Laboratories; W. Machine shops; X. Mail order establishments; Y. Mini-warehouses; Z. Mobile home storage and service: AA. Assembly of products, consisting of previously prepared materials, including but not limited to jewelry, clocks, appliances, containers, business machines, toys, electronic equipment, leather goods, office supplies and photographic and optical equipment; BB. Offices, administrative, business and professional; CC. Office furniture repair: DD. Outside storage when screened by a solid ornamental or uniformly painted wooden fence of not less than six feet in height: EE. Petroleum and oil storage when accessory to another permitted use:

FF.

Plumbing and heating establishments;

21.42.020 Permitted uses

- GG. Printing, publishing and book binding;
- HH. Public and quasi-public buildings;
- II. Public garages;
- JJ. Public utilities, including electrical receiving and/or transformer stations;
- KK. Radio, television and communications facilities;
- LL. Research institutions:
- MM. Recreational vehicle service:
- NN. Sheet metal shops;
- OO. Sign shop and storage;
- PP. Signage: one identification or informational sign not more than twelve square feet in area nor more than six feet in height, may be permitted in the front yard or side yard of each lot adjacent to each street frontage in lieu of any other freestanding sign, provided that:
 - 1. It does not bear any advertising message,
 - 2. It is nonflashing, nonmoving, and nonanimated,
 - 3. It is located wholly on private property on the premises to which it pertains, and
 - 4. A plot plan and elevation of the sign is approved by the planning and community development director prior to request for building and electrical permits and installation;
- QQ. Single-family dwellings or one apartment if it is accessory to a permitted use;
- RR. Tire, battery and auto parts, wholesale only;
- SS. Uses normally accessory (incidental and secondary) to other listed uses, including storage of fresh fruit or vegetable containers which are uniformly stacked and maintained at least one hundred feet from the nearest property line;
- TT. Warehouses, including storage within a building but excluding storage of explosives;
- UU. Welding, portable;
- VV. Welding school;
- WW. Wholesale stores and establishments;
- XX. Sandwich/donut shop designed to serve planned industrial development:
- YY. Uses similar to those listed. (Ord. CS 256, Sec. 1 (part), 1987).

21.42.025 USES REQUIRING A USE PERMIT

- A. Commercial cannabis retail (non-storefront only), manufacturing (non-volatile), testing labs, distribution, and cultivation or nursery activities (mixed-light or indoor), subject to Section 21.08.020(D) of this Title.
 - 1. Where a Planned Industrial zoning district is adopted after January 4, 2018, the adoption of the zoning district may authorize the uses permitted by Section A, in-lieu of a use permit, provided the uses are specifically identified in the development plan required by Section 21.42.040 of this Chapter. (Ord. CS 1205, Sec. 4 (part), 2018).

21.42.030 ZONING ADOPTION OR CHANGE

PI district zoning shall be adopted or changed in the same manner as prescribed by this title concerning zoning district amendments. No PI district zoning shall be adopted unless development standards and a development plan have been approved for the area. (Ord. CS 256, Sec. 1 (part), 1987).

21.42.040 DEVELOPMENT PLAN

Prior to any approval of a planned industrial zone a development plan shall be submitted by the applicant.

- A. The development plan shall include:
 - 1. A description of proposed uses and where appropriate disclosure of any chemicals used or wastes generated, including but not limited to petroleum, dyes, thinners, solvents and pesticides;
 - 2. A map showing any street system and lot design proposed within the area. Compliance with this requirement shall not be construed to relieve the applicant from compliance with the subdivision regulations or any other applicable regulations of the county;
 - 3. A plot plan for each building site in the PI district for which development is requested. The plot plan shall show the location of all proposed buildings, indicating the distances between buildings, and between buildings and property or building site lines, and the location of all active or abandoned wells, septic systems, irrigation lines, public sewer lines and public water lines;
 - 4. Elevations and perspective drawings and measurements of all proposed structures to scale. The purpose of such drawings is to indicate the height of proposed buildings and the appearance of the proposed structures to the end that the entire development will have architectural unity and be in harmony with surrounding developments;
 - 5. Off-street parking and loading plan which shall include a circulation diagram indicating the proposed movement of vehicles and goods;
 - 6. Landscaping and tree planting plan;
 - 7. Proposed method of sewage disposal.
- B. Any subsequent changes in the development plan shall be submitted to the department of planning and community development and shall be treated as follows:

21.42.040 Development plan

- 1. If the proposed changes do not involve any new uses not already permitted in the adopted planned industrial district, the director of planning and community development may approve the changes through the staff approval application process;
- 2. If the proposed changes involve uses not permitted in the adopted planned industrial district, the requested changes shall be processed according to the procedures set forth in this title for use permits (Chapter 21.96);
- 3. If the proposed changes are of such a size or nature as to change the character of the development plan, such changes will be referred to the planning commission and board of supervisors as a request for the adoption of a new development plan according to procedures set forth in this title for zoning changes (Chapter 21.108). (Ord. CS 256, Sec. 1 (part), 1987).

21.42.050 DEVELOPMENT STANDARDS

The following development standards shall apply to all planned industrial districts:

- A. At least five percent of the area of a parcel shall be landscaped. If a parcel is to develop in phases, at least five percent of each phase shall be landscaped. Landscaping shall be completed prior to final inspection of the building or occupancy of the property;
- B. Interior streets shall be developed at a seventy foot width with fifty feet of pavement curb to curb, five foot sidewalks and five feet behind each sidewalk to be used for underground facilities:
- C. Loading docks shall be so located that trucks head-in and head-out of the property and do not use the street right-of-way for maneuvering, loading, or unloading. Projects will be so designed as to provide for rear delivery to every proposed business whether loading docks are used or not;
- D. On-site parking shall be provided for each use as required by the Stanislaus county code except that parking in connection with warehouses and manufacturing plants shall be provided at the rate of one space for every one thousand square feet of building if the number of employees is not known. Conversion of a use to a more parking intensive use will be dependent upon the provision of additional parking spaces to meet ordinance requirements;
- E. Connection to sanitary sewer and approved public water systems shall be mandatory in all PI districts where and when such facilities are available:
- F. Any other development standards established for each planned industrial district approved by the planning commission and board of supervisors;
- G. All planned industrial approvals shall be consistent with county standards as well as the standards of any city within whose sphere of influence the planned industrial zone is located with respect to landscaping, off-street parking, sign control and street improvements insofar as these standards do not conflict with the specific standards required by the general plan or the specific development standards adopted for the planned industrial district;
- H. All utilities within an adopted PI zoning district shall be underground;
- I. An eight-foot masonry wall shall be constructed along the property line adjacent to any residential or agricultural zone or any PD zoning for residential use, except as follows:

21.42.040 Development Standards

- 1. Where a building abuts an alley, no wall shall be required,
- 2. In other circumstances where the planning commission determines that a wall is not needed to provide protection for existing or future adjacent land uses, no wall shall be required. Chain link or other fencing may be required;
- J. Buildings shall occupy no more than seventy percent of the area of any parcel;
- K. Street lights shall be installed to county standards. The property being developed shall be annexed to an existing lighting district. If the area cannot annex to the existing district, one shall be formed. The developer shall contribute one year's operating and maintenance cost of the lights to Stanislaus county. (Ord. CS 256, Sec. 1 (part), 1987).

21.42.060 HEIGHT LIMITS

Height limits in PI districts:

- A. Maximum of thirty-five feet for all buildings;
- B. No fence, hedge or screen planting shall be constructed or permitted to grow in excess of three feet in height within any required front yard or side yard of a corner lot unless the director determines that visibility will not be obstructed. (Ord. CS 256, Sec. 1 (part), 1987).

21.42.070 BUILDING SITE AREA

Building site area requirements in PI districts:

- A. No new building site shall be approved without prior approval of sanitary and water facilities by the county health department;
- B. Building site area shall be sufficient to provide for open spaces, appurtenant uses and offstreet parking requirements as required by this chapter and shall in all cases meet the following minimum building site areas:
 - 1. Sites serviced by public sewer and water facilities, six thousand square feet,
 - 2. Sites serviced by public water and septic tank facilities or private well and public sewer facilities, twenty thousand square feet,
 - 3. Sites serviced by private well and septic tank facilities, one acre.
- C. All requests for parcel maps or subdivisions within an approved PI district shall be reviewed to ensure that all parcels to be created are consistent with an approved development plan indicating the specific future use of each parcel. (Ord. CS 256, Sec. 1 (part), 1987).

21.42.080 YARDS

Yards required in PI districts:

- A. Front yard and side yards of corner lots:
 - 1. Not less than fifteen feet from the ultimate right-of-way line or planned street line where a specific plan has been adopted;
 - 2. Loading docks shall be so located that trucks will head-in and head-out and not use the public highway for maneuvering, loading or unloading;
 - 3. Vehicle openings of any buildings shall be no closer than twenty feet to the property line toward which the opening faces;
 - 4. The side yards of corner lots may be five feet less than the required front yard for the main building.
- B. Side yard or interior lot and rear yard. To be governed by the Uniform Building Code for use or occupancy and type of construction. (Ord. CS 256, Sec. 1 (part), 1987).

21.42.090 MAP NUMBERING

Each PI district map shall be numbered, the first adopted being shown on the zoning map as PI(1) and each map subsequently adopted being numbered successively. (Ord. CS 256, Sec. 1 (part), 1987).

21.42.100 NONCOMPLIANCE

If any portion of the approved development plan or any exhibits attached thereto are not met or complied with, the planning commission may initiate proceedings under Chapter 21.108 to rezone the property to the zone classification it held prior to being zoned PI or other appropriate zone classification. (Ord. CS 256, Sec. 1 (part), 1987).



City of Modesto Community and Economic Development Department/Planning Division

1010 Tenth Street, Third Floor Modesto, CA 95354

June 27, 2022

Kristy Doud, Deputy Director County of Stanislaus Department of Planning and Community Development 1010 10th Street, Suite 3400 Modesto CA 95354

RE: General Plan Amendment and Rezone Application No. PLN 2021-0108, James Bates RV and Boat Storage (PRR-21-006)

Dear Kristy:

Thank you for the opportunity to comment on this project. The City of Modesto has reviewed the application and has the following comments.

- A Will Serve letter and an Outside Service Agreement shall be obtained from the City for the sewer and water connection, and connection fees paid to the City prior to any connection to the City's utility mains.
- 2. The project shall provide street right-of-way dedication of 35 feet from centerline for Litt Road and provide full street improvements.
- 3. The project shall provide street right-of-way dedication of 30 feet wide for Plainview Road and provide full street improvements.
- 4. Claus Road is planned to be along the east property. The project shall provide an irrevocable offer of street right-of-way dedication of 165 feet wide for Claus Road including a Class I bikeway.
- 5. The minimum setback for buildings, parking areas, and fences shall be 15 feet from all street frontages based on the ultimate street right-of-way.
- 6. Any opened fencing that is installed along the street frontages shall be wrought iron.

Kristy Doud June 27, 2022 Page 2

- 7. The project needs to pave the connection from the proposed driveways to the street before the occupancy of the project. All parking areas and driveways shall be paved.
- 8. The project will be required to manage storm water on site, in accordance with current County standards.
- Applicant shall submit Landscape and Irrigation plans for review and approval by the City's Park Planning and Development Division. L&I plans shall meet current State of California water use requirements, MMC requirements and City of Modesto standards at time of submittal.
- 10. Applicant shall install parking lot shade trees per MMC requirements for all customer and employee parking stalls; one (1) shade tree for every eight (8) parking spaces for all parking stall locations, located within seven (7') feet of stalls. Parking planters shall be a minimum of ten (10') feet wide to accommodate the shade tree requirement
- 11. Applicant shall provide street trees thirty-five (35') feet on center adjacent to Litt Road.
- 12. Hydrant spacing and distribution for this project is 300' on center. On-site fire hydrants will be needed.
- 13. Fire access roads or fire lanes conforming CFC Section 505 and Stanislaus County Standards shall be provided. Fire lanes shall have a minimum width of 20', provided with an all-weather surface that will withstand the imposed load of a 75,000 lb. fire apparatus. Turns or changes in direction of the fire lane shall be designed with 30' inside and 50' outside turning radii.

If you have any questions about the City's comments, please feel free to contact me at (209) 577-5282 or at pliu@modestogov.com.

Regards,

Paul Liu

Principal Planner

JUN 23 2022

STANISLAUS CO. PLANNING &
COMMUNITY DEVELOPMENT DEPT.

June 15, 2022

Stanislaus County

Department of Planning and Community Development

1010 10th Street, Suite 3400

Modesto, CA 95354

RE: Application #PLN 2021-0108 James Bates RV and Boat Storage

I am writing to you to oppose the above application.

The roads are not designed for this kind of traffic. The additional traffic would have a negative impact on the environment.

This business would not be compatible with farming.

This is a farming area and in light of all the shortages we are facing, it is vital that our food sources are protected.

So, I urge you to protect our farming interests and not approve this application.

- Thank you.

Irene D. Frobose



DEPARTMENT OF PLANNING AND COMMUNITY DEVELOPMENT

1010 10TH Street, Suite 3400, Modesto, CA 95354 Planning Phone: (209) 525-6330 Fax: (209) 525-5911 Building Phone: (209) 525-6557 Fax: (209) 525-7759

CEQA INITIAL STUDY

Adapted from CEQA Guidelines APPENDIX G Environmental Checklist Form, Final Text, January 1, 2020

1. Project title: General Plan Amendment and Rezone

Application No. PLN2021-0108 – James Bates

RV & Boat Storage SCH No. 2021120445

2. Lead agency name and address: Stanislaus County

1010 10th Street, Suite 3400 Modesto, CA 95354

3. Contact person and phone number: Kristy Doud, Deputy Director

(209) 525-6330

4. **Project location:** Litt Road, on the southeast corner of Plainview

and Litt Roads, west of Terminal Avenue and the Burlington Northern Santa Fe Railroad, in

the Modesto Area. (APN: 084-003-006).

5. Project sponsor's name and address: James Bates, Eagles and Spartans, LLC

3833 Lakeside Dr., Modesto, CA 95355

6. General Plan designation: Urban Transition

7. Zoning: General Agriculture (A-2-10)

8. Description of project:

Request to amend the General Plan and zoning designations of an 18.5 total acre parcel, from Urban Transition (UT) and General Agriculture (A-2-10) to Planned Development (P-D) to allow for development consistent with permitted uses in the Planned Industrial (P-I) zoning district. Specifically, the applicant proposes the development of a RV and boat storage facility; however, other P-I uses may be developed on the site in the future with a use permit. The project proposes to construct 15 structures, each with a maximum of 14 enclosed RV and boat parking spaces, for a total of 231,000 square feet of buildings, and one 1,600 square-foot office, with restroom. The storage units will include electrical for battery charging purposes. No vehicle maintenance and dumping services will occur on site. Parking areas and drive aisles are proposed to be paved. The site will be fenced with an 8-foot-tall block wall and will be open to customers through a secured access gate 24 hours a day, 7 days a week. One to two employees will be on-site between 9 a.m. and 5 p.m., 7 days a week. The project anticipates a maximum of 33 customers per day. A monument sign is proposed to be installed at the gate entry along Litt Road. Lighting will include, wall lighting on the storage buildings and parking lot light poles, which are proposed to be 15 feet in height. The street frontage along Litt Road will be landscaped in accordance with the City of Modesto standards. The project is proposed to be served with public water and sewer by the City of Modesto. The project is located within the City of Modesto's LAFCO adopted Sphere of Influence.

9. Surrounding land uses and setting:

- 10. Other public agencies whose approval is required (e.g., permits, financing approval, or participation agreement.):
- 11. Attachments:

The Burlington Northern Santa Fe Railroad (BNSF) and Terminal Avenue border the project site to the east, Litt Road to the west, Plainview Road to the north, and the City of Modesto's corporation yard, to the south. Agricultural property ranging in size from 20 to 96 acres, which is either farmed in row crops or orchards, surround the site in all directions. The City of Modesto is located ½ mile south of the project site.

City of Modesto

San Joaquin Valley Air Pollution Control District Stanislaus County Department of Public Works Stanislaus County Department of Environmental Resources

- Air and Health Risk Assessment Memo, dated March 23, 2022, prepared by BaseCamp Environmental, Inc.
- Central California Information Center records search, dated October 8, 2021
- 3. Will Serve letter for sewer services received from the City of Modesto, dated September 30, 2021
- Will Serve letter for water services received from the City of Modesto, dated September 30, 2021
- Vehicle Turning Analysis completed by KD Anderson and Associates, Inc., dated March 30, 2022

ENVIRONMENTAL FACTORS POT The environmental factors check impact that is a "Potentially Signif		I by this project, involving at least one list on the following pages.
□Aesthetics	☐ Agriculture & Forestry Resources	☑ Air Quality
□Biological Resources	☐ Cultural Resources	□ Energy
□Geology / Soils	☐ Greenhouse Gas Emissions	☐ Hazards & Hazardous Materials
☐ Hydrology / Water Quality	☐ Land Use / Planning	☐ Mineral Resources
□ Noise	☐ Population / Housing	☐ Public Services
☐ Recreation	☐ Transportation	☐ Tribal Cultural Resources
☐ Utilities / Service Systems	☐ Wildfire	☐ Mandatory Findings of Significance
I find that although the p not be a significant effect by the project proponent. I find that the propose ENVIRONMENTAL IMPACE Unless mitigated" impact an earlier document purs measures based on the experience on the experience of the proposed of of	on: I project COULD NOT have a signific N will be prepared. roposed project could have a significal in this case because revisions in the part of A MITIGATED NEGATIVE DECLARATION AND AND A MITIGATED NEGATIVE DECLARATION AND AND AND AND AND AND AND AND AND AN	effect on the environment, and an cant impact" or "potentially significant fect 1) has been adequately analyzed in d 2) has been addressed by mitigation sheets. An ENVIRONMENTAL IMPACT
Signature on file. Prepared by Kristy Doud, Deputy Dir		

EVALUATION OF ENVIRONMENTAL IMPACTS:

- 1) A brief explanation is required for all answers except "No Impact" answers that are adequately supported by the information sources a lead agency cites in the parentheses following each question. A "No Impact" answer is adequately supported if the referenced information sources show that the impact simply does not apply to projects like the one involved (e.g., the project falls outside a fault rupture zone). A "No Impact" answer should be explained where it is based on project-specific factors as well as general standards (e.g., the project will not expose sensitive receptors to pollutants, based on a project-specific screening analysis).
- 2) All answers must take account of the whole action involved, including off-site as well as on-site, cumulative as well as project-level, indirect as well as direct, and construction as well as operational impacts.
- 3) Once the lead agency has determined that a particular physical impact may occur, than the checklist answers must indicate whether the impact is potentially significant, less than significant with mitigation, or less than significant. "Potentially Significant Impact" is appropriate if there is substantial evidence that an effect may be significant. If there are one or more "Potentially Significant Impact" entries when the determination is made, an EIR is required.
- 4) "Negative Declaration: Less Than Significant With Mitigation Incorporated" applies where the incorporation of mitigation measures has reduced an effect from "Potentially Significant Impact" to a "Less Than Significant Impact." The lead agency must describe the mitigation measures, and briefly explain how they reduce the effect to a less than significant level (mitigation measures from Section XVII, "Earlier Analyses," may be cross-referenced).
- 5) Earlier analyses may be used where, pursuant to the tiering, program EIR, or other CEQA process, an effect has been adequately analyzed in an earlier EIR or negative declaration.

Section 15063(c)(3)(D). In this case, a brief discussion should identify the following:

- a) Earlier Analysis Used. Identify and state where they are available for review.
- b) Impacts Adequately Addressed. Identify which effects from the above checklist were within the scope of and adequately analyzed in an earlier document pursuant to applicable legal standards, and state whether such effects were addressed by mitigation measures based on the earlier analysis.
- c) Mitigation Measures. For effects that are "Less than Significant with Mitigation Measures Incorporated," describe the mitigation measures which were incorporated or refined from the earlier document and the extent to which they address site-specific conditions for the project.
- 6) Lead agencies are encouraged to incorporate into the checklist references to information sources for potential impacts (e.g., general plans, zoning ordinances). References to a previously prepared or outside document should, where appropriate, include a reference to the page or pages where the statement is substantiated.
- 7) Supporting Information Sources: A source list should be attached, and other sources used or individuals contacted should be cited in the discussion.
- 8) This is only a suggested form, and lead agencies are free to use different formats; however, lead agencies should normally address the questions from this checklist that are relevant to a project's environmental effects in whatever format is selected.
- 9) The explanation of each issue should identify:
 - a) the significant criteria or threshold, if any, used to evaluate each question; and
 - b) the mitigation measure identified, if any, to reduce the impact to less than significant.

ISSUES

I. AESTHETICS – Except as provided in Public Resources Code Section 21099, could the project:	Potentially Significant Impact	Less Than Significant With Mitigation Included	Less Than Significant Impact	No Impact
a) Have a substantial adverse effect on a scenic vista?			Χ	
b) Substantially damage scenic resources, including, but not limited to, trees, rock outcroppings, and historic buildings within a state scenic highway?			x	
c) In non-urbanized areas, substantially degrade the existing visual character or quality of public views of the site and its surroundings? (Public views are those that are experienced from publicly accessible vantage point). If the project is in an urbanized area, would the project conflict with applicable zoning and other regulations governing scenic quality?			х	
d) Create a new source of substantial light or glare which would adversely affect day or nighttime views in the area?			х	

Discussion: The site itself is not considered to be a scenic resource or unique scenic vista. The project proposes to allow for development consistent with permitted uses in the Planned Industrial (P-I) zoning district. Specifically, the applicant proposes the future development of a RV and boat storage facility; however, other P-I uses may be developed on the site in the future with a use permit. The project proposes to construct 15 structures, each with a maximum of 14 enclosed RV and boat parking spaces, for a total of 231,000 square feet of buildings, and one 1,600 square-foot office, with restroom. The storage units will include electrical for battery charging purposes. No vehicle maintenance and dumping services will occur on site. Parking areas and drive aisles are proposed to be paved. The site will be fenced with an 8-foot-tall block wall and will be open to customers through a secured access gate 24 hours a day, 7 days a week. A monument sign is proposed to be installed at the gate entry along Litt Road. Lighting will include, wall lighting on the storage buildings and parking lot light poles, which are proposed to be 15 feet in height. The street frontage along Litt Road will be landscaped in accordance with the City of Modesto standards. To prevent the potential for the creation of a new source of substantial light or glare affecting the day or nighttime views in the area, a development standard will be applied to the project requiring that a photometric lighting plan be submitted for review and approval to the Planning Department, should additional lighting be added in the future. With the inclusion of this development standard, aesthetic impacts from the project are considered to be less-than significant.

Mitigation: None.

References: Application materials; Stanislaus County Zoning Ordinance; the Stanislaus County General Plan; and Support Documentation¹.

II. AGRICULTURE AND FOREST RESOURCES: In	Potentially	Less Than	Less Than	No Impact
determining whether impacts to agricultural resources are	Significant	Significant	Significant	
significant environmental effects, lead agencies may refer	Impact	With Mitigation Included	Impact	
to the California Agricultural Land Evaluation and Site		included		
Assessment Model (1997) prepared by the California				
Department of Conservation as an optional model to use in				
assessing impacts on agriculture and farmland. In				
determining whether impacts to forest resources, including				
timberland, are significant environmental effects, lead				
agencies may refer to information compiled by the				
California Department of Forestry and Fire Protection				
regarding the state's inventory of forest land, including the				
Forest and Range Assessment Project and the Forest				
Legacy Assessment project; and forest carbon				
measurement methodology provided in Forest Protocols				
adopted by the California Air Resources Board Would the				
project:				
a) Convert Prime Farmland, Unique Farmland, or Farmland				
of Statewide Importance (Farmland), as shown on the maps				
prepared pursuant to the Farmland Mapping and Monitoring			Χ	
Program of the California Resources Agency, to non-				
agricultural use?				
b) Conflict with existing zoning for agricultural use, or a			Х	
Williamson Act contract?			^	
c) Conflict with existing zoning for, or cause rezoning of,				
forest land (as defined in Public Resources Code section				
12220(g)), timberland (as defined by Public Resources Code				X
section 4526), or timberland zoned Timberland Production				
(as defined by Government Code section 51104(g))?				
d) Result in the loss of forest land or conversion of forest				Х
land to non-forest use?				^
e) Involve other changes in the existing environment which,				
due to their location or nature, could result in conversion of			Х	
Farmland, to non-agricultural use or conversion of forest			^	
land to non-forest use?				

Discussion: The Stanislaus County's Williamson Act Uniform Rules defines prime farmland as land that qualifies for rating as class I or class II in the Natural Resource Conservation Service land use capability classification, land which qualifies for rating of 80 through 100 in the Storie Index Rating, irrigated pasture land which supports livestock used for the production of food and fiber, or land planted with crops that gross \$800 per acre for three of the last five years. The USDA uses the class system for soils which ranges from I to VIII to score the capability of the soils for agricultural production, with Class I soils being the most productive and Class VIII soils be non-agricultural. The California Revised Storie Index is a rating system based on soil properties, including texture, steepness, and drainage, that dictate the potential for soils to be used for irrigated agricultural production in California. This rating system grades soils with an index rating between 81-100 to be excellent (Grade 1), 61-80 to be good (Grade 2), 41-60 to be fair (Grade 3), 21-40 to be poor (Grade 4), 11-20 to be very poor (Grade 5), and 10 or less to be nonagricultural (Grade 6). The USDA Natural Resources Conservation Service's Eastern Stanislaus County Soil Survey indicates that the northern 2/3rd of the property is made up of San Joaquin sandy loam (SaA), with 0 to 3 percent slopes, which has a Storie Index Rating of 24 (Grade 4) and is rated as class IV, which is not considered to be prime soil. The southern 1/3rd of the property is made up of Snelling sandy loam (SnA), with 0-3 percent slopes, which has a Storie Index Rating of 86 (Grade 1) and is rated as class II, which is considered to be prime soil. The California Department of Conservation's Important Farmland Maps considers the northern 2/3rd portion of the site to be unique farmland and the southern 1/3rd of the site to be prime farmland.

The project site is designated as Business-Commercial-Residential (BCR) in the City of Modesto's General Plan Land Use Diagram. The City of Modesto's Master Environmental Impact Report (EIR) for their General Plan found impacts to

agriculture to be significant and unavoidable. The project site is designated as Urban Transition in the Land Use Element of the Stanislaus County General Plan and has a zoning designation of General Agriculture (A-2-10). Policy 2.15 of the Agricultural Element of the General Plan requires mitigation for the conversion of agricultural land resulting from a discretionary project requiring a General Plan or Community Plan amendment from Agriculture to a residential land use designation at a 1:1 ratio with agricultural land of equal quality located in Stanislaus County. The project does not propose residential development and therefore the requirement for agricultural mitigation does not apply. Further, according to Goal Two, Policy 2.5, Implementation Measure One, of the General Plan's Agricultural Element, when defining the County's most productive agricultural areas, it is important to recognize that soil types alone should not be the determining factor; "Most Productive Agricultural Areas" do not include any land within LAFCO approved Spheres of Influence of cities. The project site is not considered to be a most productive agricultural area as it is located within the City of Modesto's Local Agency Formation Commission (LAFCO) adopted Sphere of Influence. Generally, urban development will only occur upon annexation to a city, but such development may be appropriate prior to annexation provided the development is not inconsistent with the land use designation of the general plan of the affected city. The City of Modesto has provided written support of the proposed project.

The project site is currently farmed in irrigated forage crops. The Burlington Northern Santa Fe Railroad (BNSF) and Terminal Avenue border the project site to the east, Litt Road to the west, Plainview Road to the north, and the City of Modesto's corporation yard, which is 40 acres, to the south. Agricultural property ranging size from 20 to 96 acres, which is either farmed in row crops or orchards, surround the site all of which are also within the City of Modesto's Sphere of Influence. The 65 acre parcel to the west of the site, located across Litt Road, is currently under a Williamson Act Contract, as are two parcels 20 and 51 acres in size east of the site, located across the BNSF railroad and Terminal Road.

The County's Agricultural Element's Agricultural Buffer Guidelines states that new or expanding uses approved by discretionary permit in the A-2 zoning district or on a parcel adjoining the A-2 zoning district should incorporate a minimum 150-foot-wide agricultural buffer setback, or 300-foot-wide buffer setback for people intensive uses, to physically avoid conflicts between agricultural and non-agricultural uses. Public roadways, utilities, drainage facilities, rivers and adjacent riparian areas, landscaping, parking lots, and similar low people intensive uses are permitted uses within the buffer setback area. A referral response received from the Environmental Review Committee stated that the proposed office doesn't meet the 150-foot agricultural buffer setback requirement from the property to the west, which is currently in agricultural production. The response also pointed out that there were other surrounding parcels that were currently farmed. The office is located 100 feet from the farmed parcel to the west, which is 50 feet less than the 150-foot agricultural buffer. The site is proposed to be improved with an 8-foot-tall block wall and to be landscaped around the perimeter of the wall. Parking is a permitted use within the setback area. Conflicts between surrounding agricultural uses is not anticipated to occur as the office activities will occur indoors and will include intermittent customers and one to two employees per day during operating hours.

A referral response from the Modesto Irrigation District (MID) indicated that there is an existing private open-channel ditch along the project site's northern pipeline and an existing open-channel ditch (Cavil Drainage pipeline) that lies along the eastern and southern property lines which is required to be replaced within the project footprint and pressure manholes installed, per MID's standards, and a 20-foot irrigation easement be dedicated along the area of the replaced Cavil Drainage pipeline. Further MID requested that draft improvement plans be submitted to MID for review and approval and that all work within MID right-of-way be completed to MID standards and all work impacting irrigation facilities be completed during the non-irrigation season (typically November 1st to March 1st). These requirements will be reflected in the development standards applied to the project.

Impacts associated with agricultural resources are considered to be less than significant.

Mitigation: None.

References: Application materials; Referral response received from the Stanislaus County Environmental Review Committee, dated January 5, 2022; Referral response received from MID, dated January 6, 2022; United States Department of Agriculture NRCS Web Soil Survey; California State Department of Conservation Farmland Mapping and Monitoring Program - Stanislaus County Farmland 2018; Stanislaus County General Plan and Support Documentation¹.

III. AIR QUALITY: Where available, the significance criteria established by the applicable air quality management district or air pollution control district may be relied upon to make the following determinations Would the project:	Potentially Significant Impact	Less Than Significant With Mitigation Included	Less Than Significant Impact	No Impact
a) Conflict with or obstruct implementation of the applicable air quality plan?			X	
b) Result in a cumulatively considerable net increase of any criteria pollutant for which the project region is non-attainment under an applicable federal or state ambient air quality standard?			X	
c) Expose sensitive receptors to substantial pollutant concentrations?			X	
d) Result in other emissions (such as those odors adversely affecting a substantial number of people)?			х	

Discussion: The proposed project is located within the San Joaquin Valley Air Basin (SJVAB) and, therefore, falls under the jurisdiction of the San Joaquin Valley Air Pollution Control District (SJVAPCD). In conjunction with the Stanislaus Council of Governments (StanCOG), the SJVAPCD is responsible for formulating and implementing air pollution control strategies. The SJVAPCD's most recent air quality plans are the 2007 PM10 (respirable particulate matter) Maintenance Plan, the 2008 PM2.5 (fine particulate matter) Plan, and the 2007 Ozone Plan. These plans establish a comprehensive air pollution control program leading to the attainment of state and federal air quality standards in the SJVAB, which has been classified as "extreme non-attainment" for ozone, "attainment" for respirable particulate matter (PM-10), and "non-attainment" for PM 2.5, as defined by the Federal Clean Air Act.

The primary source of air pollutants generated by this project would be classified as being generated from "mobile" sources. Mobile sources would generally include dust from roads, farming, and automobile exhausts. Mobile sources are generally regulated by the Air Resources Board of the California Environmental Protection Agency (EPA) which sets emissions for vehicles and acts on issues regarding cleaner burning fuels and alternative fuel technologies. As such, the District has addressed most criteria air pollutants through basin wide programs and policies to prevent cumulative deterioration of air quality within the Basin. The project will increase traffic in the area and, thereby, impacting air quality. The project proposes to allow for customer access 24 hours a day, 7 days a week, with 33 customers per day on average anticipated, and one to two employees on-site between 9 a.m. and 5 p.m., 7 days a week. The SJVAPCD's Small Project Analysis Level (SPAL) Analysis indicates that the minimum threshold of significance for industrial projects is 1,506 trips per day. The project estimates 70 trips per day, which is below the District's thresholds of significance for vehicle related emissions.

The project proposes to construct 15 structures, each with a maximum of 14 enclosed RV and boat parking spaces, for a total of 231,000 square feet of buildings, and one 1,600 square-foot office, with restroom. The storage units will include electrical for battery charging purposes. Parking areas and drive aisles are proposed to be paved. Construction activities associated with new development can temporarily increase localized PM10, PM2.5, volatile organic compound (VOC), nitrogen oxides (NOX), sulfur oxides (SOX), and carbon monoxide (CO) concentrations a project's vicinity. The primary source of construction-related CO, SOX, VOC, and NOX emission is gasoline and diesel-powered, heavy-duty mobile construction equipment. Primary sources of PM10 and PM2.5 emissions are generally clearing and demolition activities, grading operations, construction vehicle traffic on unpaved ground, and wind blowing over exposed surfaces.

Construction activities associated with the proposed project would consist primarily of the construction of covered/enclosed RV parking and grading activities for the parking area. These activities would not require any substantial use of heavy-duty construction equipment and would require minor grading as the site is considered to be topographically flat. Consequently, emissions would be minimal. Furthermore, all construction activities are temporary in nature and would occur in compliance with all SJVAPCD regulations. An early consultation referral response received from the Department of Public Works indicated that a grading, drainage, and erosion/sediment control plan for the project will be required, subject to Public Works' review and Standards and Specifications.

The project was referred to SJVAPCD, who responded with a request for additional analysis on construction and operational emissions, and on health risks. Accordingly, an Air and Health Risk Assessment Memo was prepared, dated March 23, 2022, by BaseCamp Environmental, Inc. The analysis evaluated construction and operational emissions based on the

proposed construction of 15 new structures, including 14 enclosed RV and boat parking spaces and one 1,600 square-foot office, for a total floor area of 231,000 square feet on the 18.8 acre site. The Air and Health Risk Assessment Memo included an estimate of the construction and operational emissions of the project using the California Emissions Estimator Model (CalEEMod), the model recommended by the SJVAPCD, assuming that each unit would generate a total of four RV trips and four trips from passenger cars traveling to and from the storage unit per year. To ensure a conservative estimate of pollutant emissions, it was further assumed that each RV trip would consist of 100 miles each. This is based on a survey that found that approximately half of all camping trips were 100 miles or less. The Air and Health Risk Assessment Memo concluded that neither the construction nor the operational criteria pollutant emissions generated by the project would exceed the SJVAPCD significance thresholds. As such, the project would have no significant impacts related to criteria pollutant emissions.

An Ambient Air Quality Analysis (AAQA) is required by SJVAPCD for any development project with emissions that exceed 100 pounds per day. Based on the results of the CalEEMod run for the project, none of its operational pollutant emissions would exceed 100 pounds per day. Therefore, an AAQA for the project is not required.

As noted above, project operational emissions would not exceed SJVAPCD significance thresholds. Future attainment of federal and State ambient air quality standards is a function of successful implementation of the SJVAPCD's attainment plans. Consequently, the application of significance thresholds for criteria pollutants is relevant to the determination of whether a project's individual emissions would have a cumulatively significant impact on air quality. Pursuant to the SJVAPCD's guidance, if project-specific emissions would be less than the thresholds of significance for criteria pollutants, the project would not be expected to result in a cumulatively considerable net increase of any criteria pollutant for which the SJVAPCD is in nonattainment under applicable federal or State ambient air quality standards. As project emissions would be well below SJVAPCD significance thresholds, the project would not have impacts that are cumulatively considerable.

Stationary sources include any building, structure, facility, or installation which emits or may emit any affected pollutant directly or as a fugitive emission. Rule 2010 requires operators of emission sources to obtain an Authority to Construct and a Permit to Operate, while Rule 2201 requires new and modified stationary sources to mitigate their emissions using best available control technology. The proposed project does not include stationary sources as defined in the subject Rules, therefore these rules would not apply. SJVAPCD Rule 9510, also known as the Indirect Source Rule, requires projects that meet specified criteria to implement measures to reduce NOx and PM10 construction and operational emissions by specified percentages, either directly or through payment of an off-site fee. The SJVAPCD considers the proposed project to be a light industrial use with total square footage exceeding 25,000 square feet, which would subject the project to Rule 9510 requirements. However, Rule 9510 Section 4.3 exempts development projects with a mitigated baseline below two tons per year of NOx and two tons per year of PM10 from the rule's mitigation requirements and off-site fee payments. As shown above, the CalEEMod run indicates that project operational emissions of NOx and PM10 would be below two tons annually. The project would be required to submit an Air Impact Assessment in accordance with Rule 9510, but it would not be subject to the rule's NOx and PM10 mitigation requirements or off-site fee payments. The project would comply with Rules 4102, 4601, and 4641 if necessary. The project also would be required to comply with Regulation VIII, which controls fugitive dust emissions during construction activities. A development standard which requires the project to obtain all applicable Air District permits will be incorporated into the project.

The SJVAPCD recommended a screening that includes all sources of emissions that may have a significant health impact. For this project, the only emission that may have a significant health effect would be diesel particulate matter, a toxic air contaminant resulting primarily from diesel engine combustion. Exhaust PM2.5 emissions estimated by CalEEMod were used to estimate diesel particulate emissions. Exhaust PM2.5 emissions are considered a surrogate for diesel particulate matter released from construction equipment in Health Risk Assessments. Based on the CalEEMod run, the total exhaust PM2.5 emissions generated by project construction would be approximately 104 pounds over the estimated eight-month construction period. This amount is relatively small and would readily dissipate and would not be concentrated such as to affect any nearby sensitive receptors. The nearest known sensitive receptor is a rural residence is approximately 0.35 miles to the east. Operational diesel particulate matter emissions are of greater concern, since these emissions would occur for a longer time period, thereby presenting a greater health risk to any nearby sensitive receptors. To determine if a more detailed health risk assessment would be required, the Facility Prioritization Score for cancer risk for the project was calculated. The calculation is based on the procedures set forth in the CAPCOA Prioritization Guidelines, which have been adopted by the SJVAPCD. Based on the operational exhaust PM2.5 emissions from the project and the distance to the nearest sensitive receptor, the Facility Prioritization Score for the project is 0.004, which is well below the threshold of 10 set by the SJVAPCD. Because of this, the project is not considered to pose a potential health risk to nearby sensitive receptors.

Air impacts associated with the project are considered to be less-than significant with development standards requiring that all applicable Air District permits be obtained applied to the project. Other P-I uses may be developed on the site in the future with a use permit; at which time additional environmental review will be completed to evaluate the new proposed uses.

Mitigation: None.

References: Application materials; Referral response received from the San Joaquin Valley Air Pollution Control District, dated December 29, 2021; Referral response received from the Department of Public Works, dated January 5, 2022; Air and Health Risk Assessment Memo, dated March 23, 2022, prepared by BaseCamp Environmental, Inc.; San Joaquin Valley Air Pollution Control District - Regulation VIII Fugitive Dust/PM-10 Synopsis; www.valleyair.org; and the Stanislaus County General Plan and Support Documentation¹.

IV. BIOLOGICAL RESOURCES Would the project:	Potentially Significant Impact	Less Than Significant With Mitigation Included	Less Than Significant Impact	No Impact
a) Have a substantial adverse effect, either directly or through habitat modifications, on any species identified as a candidate, sensitive, or special status species in local or regional plans, policies, or regulations, or by the California Department of Fish and Game or U.S. Fish and Wildlife Service?			x	
b) Have a substantial adverse effect on any riparian habitat or other sensitive natural community identified in local or regional plans, policies, regulations, or by the California Department of Fish and Game or U.S. Fish and Wildlife Service?			х	
c) Have a substantial adverse effect on state or federally protected wetlands (including, but not limited to, marsh, vernal pool, coastal, etc.) through direct removal, filling, hydrological interruption, or other means?			X	
d) Interfere substantially with the movement of any native resident or migratory fish or wildlife species or with established native resident or migratory wildlife corridors, or impede the use of native wildlife nursery sites?			X	
e) Conflict with any local policies or ordinances protecting biological resources, such as a tree preservation policy or ordinance?			x	
f) Conflict with the provisions of an adopted Habitat Conservation Plan, Natural Community Conservation Plan, or other approved local, regional, or state habitat conservation plan?			х	

Discussion: The project is located within the Riverbank Quad of the California Natural Diversity Database (CNDDB). There are several species which are state or federally listed, threatened, or identified as species of special concern within the Riverbank California Natural Diversity Database Quad. These species include the Swainson's hawk, burrowing owl, vernal pool fairy shrimp and tadpole shrimp, green sturgeon, Sacramento hitch, hardhead, Sacramento splittail, chinook salmon, moestan blister beetle, and Northern California legless lizard. The site is not near a river so no fish species exist in the site. There is a low likelihood that the other species are present on the project site as the land is already disturbed by annual farming practices and is dissected by three roadways and a railroad.

The project will not conflict with a Habitat Conservation Plan, a Natural Community Conservation Plan, or other locally approved conservation plans. Impacts to endangered species or habitats, locally designated species, or wildlife dispersal or mitigation corridors are considered to be less-than significant.

An early consultation was referred to the California Department of Fish and Wildlife (formerly the Department of Fish and Game) who responded with no comments.

Mitigation: None.

References: Application materials; California Department of Fish and Wildlife email response, dated May 20, 2022; California Department of Fish and Wildlife's Natural Diversity Database Quad Species List; Stanislaus County General Plan and Support Documentation¹.

V. CULTURAL RESOURCES Would the project:	Potentially Significant Impact	Less Than Significant With Mitigation Included	Less Than Significant Impact	No Impact
a) Cause a substantial adverse change in the significance of a historical resource pursuant to in § 15064.5?			х	
b) Cause a substantial adverse change in the significance of an archaeological resource pursuant to § 15064.5?			х	
c) Disturb any human remains, including those interred outside of formal cemeteries?			х	

Discussion: As this project is a General Plan Amendment it was referred to the tribes listed with the Native American Heritage Commission (NAHC), in accordance with SB 18. No tribes responded with a request for consultation or with any project comments. However, a response was received from the Tuolumne Me-Wuk Tribal Council indicating they had no comments or concerns with the project. Tribal notification of the project was not referred to any tribes in conjunction with AB 52 requirements, as Stanislaus County has not received any requests for consultation from the tribes listed with the NAHC. A records search conducted by the Central California Information Center (CCIC) indicated that there are no historical, cultural, or archeological resources recorded on-site and that the site has a low sensitivity for the discovery of such resources. A development standard will be added to the project which requires if any cultural or tribal resources are discovered during project-related activities, all work is to stop, and the lead agency and a qualified professional are to be consulted to determine the importance and appropriate treatment of the find. Cultural Impacts are considered to be less-than significant.

Mitigation: None.

References: Application materials; Referral response received from the Tuolumne Me-Wuk Tribal Council, dated January 3, 2022; Central California Information Center Report for the project site, dated October 8, 2021; Stanislaus County General Plan and Support Documentation¹.

VI. ENERGY Would the project:	Potentially Significant Impact	Less Than Significant With Mitigation Included	Less Than Significant Impact	No Impact
a) Result in potentially significant environmental impact due to wasteful, inefficient, or unnecessary consumption of energy resources, during project construction or operation?			х	
b) Conflict with or obstruct a state or local plan for renewable energy or energy efficiency?			Х	

Discussion: The CEQA Guidelines Appendix F states that energy consuming equipment and processes, which will be used during construction or operation such as: energy requirements of the project by fuel type and end use, energy conservation equipment and design features, energy supplies that would serve the project, total estimated daily vehicle trips to be generated by the project, and the additional energy consumed per-trip by mode, shall be taken into consideration

when evaluating energy impacts. Additionally, the project's compliance with applicable state or local energy legislation, policies, and standards must be considered.

The project proposes to allow for customer access 24 hours a day, 7 days a week, with 33 customers per day on average anticipated, and one to two employees on-site between 9 a.m. and 5 p.m., 7 days a week. This equates to an estimated 70 trips per day. The project proposes to construct 15 structures, each with a maximum of 14 enclosed RV and boat parking spaces, for a total of 231,000 square feet of buildings, and one 1,600 square-foot office, with restroom. The storage units will include electrical for battery charging purposes. No vehicle maintenance and dumping services will occur on site. Parking areas and drive aisles are proposed to be paved. Lighting will include, wall lighting on the storage buildings and parking lot light poles, which are proposed to be 15 feet in height. All construction must meet California Green Building Standards Code (CALGreen Code), which includes mandatory provisions applicable to all new residential, commercial, and school buildings. The intent of the CALGreen Code is to establish minimum statewide standards to significantly reduce the greenhouse gas emissions from new construction. The Code includes provisions to reduce water use, wastewater generation, and solid waste generation, as well as requirements for bicycle parking and designated parking for fuel-efficient and carpool/vanpool vehicles in commercial development. The code requires mandatory inspections of building energy systems for non-residential buildings over 10,000 square feet to ensure that they are operating at their design efficiencies. It is the intent of the CALGreen Code that buildings constructed pursuant to the Code achieve at least a 15 percent reduction in energy usage when compared to the State's mandatory energy efficiency standards contained in Title 24. The Code also sets limits on VOCs (volatile organic compounds) and formaldehyde content of various building materials, architectural coatings, and adhesives. A development standard will be added to this project to address compliance with Title 24, Green Building Code, which includes energy efficiency requirements.

Senate Bill 743 (SB743) requires that the transportation impacts under the California Environmental Quality Act (CEQA) evaluate impacts by using Vehicle Miles Traveled (VMT) as a metric. Stanislaus County has currently not adopted any significance thresholds for VMT, and projects are treated on a case-by-case basis for evaluation under CEQA. However, the State of California - Office of Planning and Research (OPR) has issued guidelines regarding VMT significance under CEQA. One of the guidelines, presented in the December 2018 document Technical Advisory on Evaluating Transportation Impacts in CEQA, states that locally serving retail would generally redistribute trips from other local uses, rather than generate new trips. The proposed project fits this description of locally serving retail and therefore is presumed to create a less-than significant transportation impact related to VMT.

A referral response from the Modesto Irrigation District (MID) provided general safety information regarding existing electrical infrastructure on the site and requested that all electrical plans meet District standards and be submitted to MID for review and approval. These requirements will be reflected in the development standards applied to the project.

The project was referred to SJVAPCD, who responded with a request for additional analysis on construction and operational emissions, and on health risks. Accordingly, an Air and Health Risk Assessment Memo was prepared, dated March 23, 2022, by BaseCamp Environmental, Inc. The analysis evaluated construction and operational emissions based on the proposed construction of 15 new structures, including 14 enclosed RV and boat parking spaces and one 1,600 square-foot office, for a total floor area of 231,000 square feet on the 18.8 acre site. The Air and Health Risk Assessment Memo included an estimate of the construction and operational emissions of the project using the California Emissions Estimator Model (CalEEMod), the model recommended by the SJVAPCD, assuming that each unit would generate a total of four RV trips and four trips from passenger cars traveling to and from the storage unit per year. To ensure a conservative estimate of pollutant emissions, it was further assumed that each RV trip would consist of 100 miles each. This is based on a survey that found that approximately half of all camping trips were 100 miles or less. The Air and Health Risk Assessment Memo concluded that neither the construction nor the operational criteria pollutant emissions generated by the project would exceed the SJVAPCD significance thresholds.

Development standards requiring that all applicable Air District permits be obtained and that the project meet Title 24, which includes energy efficiency requirements will be applied to the project. Impacts related to energy are considered to be less-than significant. Other P-I uses may be developed on the site in the future with a use permit; at which time additional environmental review will be completed to evaluate the new proposed uses.

Mitigation: None.

References: Application materials; Referral response received from MID, dated January 6, 2022; Referral response received from the SJVAPCD, dated December 29, 2021; Air and Health Risk Assessment Memo, dated March 23, 2022,

prepared by BaseCamp Environmental, Inc.; 2016 California Green Building Standards Code Title 24, Part 11(Cal Green); 2016 California Energy Code Title 24, Part 6; State of California - Office of Planning and Research (OPR) guidelines regarding VMT significance under CEQA; Stanislaus County General Plan and Support Documentation¹.

VII. GEOLOGY AND SOILS Would the project:	Potentially Significant Impact	Less Than Significant With Mitigation Included	Less Than Significant Impact	No Impact
a) Directly or indirectly cause potential substantial adverse			Х	
effects, including the risk of loss, injury, or death involving:				
i) Rupture of a known earthquake fault, as				
delineated on the most recent Alquist-Priolo Earthquake				
Fault Zoning Map issued by the State Geologist for the area or based on other substantial evidence of a known			X	
fault? Refer to Division of Mines and Geology Special				
Publication 42.				
ii) Strong seismic ground shaking?			Х	
iii) Seismic-related ground failure, including				
liquefaction?			Х	
iv) Landslides?			Х	
b) Result in substantial soil erosion or the loss of topsoil?			Х	
c) Be located on a geologic unit or soil that is unstable, or				
that would become unstable as a result of the project, and			x	
potentially result in on- or off-site landslide, lateral			^	
spreading, subsidence, liquefaction or collapse?				
d) Be located on expansive soil, as defined in Table 18-1-B				
of the Uniform Building Code (1994), creating substantial			X	
direct or indirect risks to life or property?				
e) Have soils incapable of adequately supporting the use of				
septic tanks or alternative waste water disposal systems			x	
where sewers are not available for the disposal of waste			^	
water?				
f) Directly or indirectly destroy a unique paleontological			x	
resource or site or unique geologic feature?			A	

Discussion: The USDA Natural Resources Conservation Service's Eastern Stanislaus County Soil Survey indicates that the northern 2/3rd of the property is made up of San Joaquin sandy loam (SaA), with 0 to 3 percent slopes, and the southern 1/3rd of the property is made up of Snelling sandy loam (SnA), with 0-3 percent slopes. The project site is not located near an active fault or within a high earthquake zone. Landslides are not likely due to the flat terrain of the area. As contained in Chapter 5 of the General Plan Support Documentation, the areas of the County subject to significant geologic hazard are located in the Diablo Range, west of Interstate 5; however, as per the California Building Code, all of Stanislaus County is located within a geologic hazard zone (Seismic Design Category D, E, or F) and a soils test may be required at building permit application. Results from the soils test will determine if unstable or expansive soils are present. If such soils are present, special engineering of the structure will be required to compensate for the soil deficiency. All construction must be designed and built according to building standards appropriate to withstand shaking for the area in which they are constructed which is verified with the building permit review process.

The proposed development will alter the existing drainage pattern of the site. Stormwater is proposed to be maintained on-site through an on-site storm drainage basin. A response received from the Department of Public Works indicated that a grading, drainage, and erosion/sediment control plan for the project site shall be submitted for review and approval to the Department of Public Works that includes drainage calculations and enough information to verify that runoff from the project will not flow onto adjacent properties and Stanislaus County road right-of-way and is in compliance with the current State of California National Pollutant Discharge Elimination System (NPDES) General Construction Permit. Development standards will be added to the project to reflect these requirements.

A referral response from the Modesto Irrigation District (MID) indicated that there is an existing private open-channel ditch along the project site's northern pipeline and an existing open-channel ditch (Cavil Drainage pipeline) that lies along the eastern and southern property lines which is required to be replaced within the project footprint and pressure manholes installed, per MID's standards, and a 20-foot irrigation easement be dedicated along the area of the replaced Cavil Drainage pipeline. Further MID requested that draft improvement plans be submitted to MID for review and approval and that all work within MID right-of-way be completed to MID standards and all work impacting irrigation facilities be completed during the non-irrigation season (typically November 1st to March 1st). These requirements will be reflected in the development standards applied to the project.

The Stanislaus County Department of Environmental Resources (DER) indicated that any addition or expansion of a septic tank or alternative wastewater disposal system would require the approval of the Department of Environmental Resources (DER) through the building permit process, which also takes soil type into consideration within the specific design requirements. However, the project proposes to connect to the City of Modesto for public water and sewer services and has received a will-serve letter from the City of Modesto for both water and sewer services.

The project was referred to the DER Hazardous Materials (Haz Mat) Division who responded with a request that the applicant submit an application to Haz Mat for groundwater monitoring wells and exploratory borings, if applicable.

Impacts to Geology and Soils are considered to be less-than significant.

Mitigation: None.

References: Application materials; Referral response received from MID, dated January 6, 2022; Referral response received from Haz Mat, dated December 21, 2021; Will Serve letter for sewer services received from the City of Modesto, dated September 30, 2021; Will Serve letter for water services received from the City of Modesto, dated September 30, 2021; Referral response received from the Department of Public Works, dated January 5, 2022; Referral response received from DER, dated January 4, 2022; Title 24 California Code of Regulations; Stanislaus County General Plan and Support Documentation¹.

VIII. GREENHOUSE GAS EMISSIONS Would the project:	Potentially Significant Impact	Less Than Significant With Mitigation Included	Less Than Significant Impact	No Impact
a) Generate greenhouse gas emissions, either directly or indirectly, that may have a significant impact on the environment?			x	
b) Conflict with an applicable plan, policy or regulation adopted for the purpose of reducing the emissions of greenhouse gases?			х	

Discussion: The principal Greenhouse Gasses (GHGs) are carbon dioxide (CO2), methane (CH4), nitrous oxide (N2O), sulfur hexafluoride (SF6), perfluorocarbons (PFCs), hydrofluorocarbons (HFCs), and water vapor (H2O). CO2 is the reference gas for climate change because it is the predominant greenhouse gas emitted. To account for the varying warming potential of different GHGs, GHG emissions are often quantified and reported as CO2 equivalents (CO2e). In 2006, California passed the California Global Warming Solutions Act of 2006 (Assembly Bill [AB] No. 32), which requires the California Air Resources Board (ARB) design and implement emission limits, regulations, and other measures, such that feasible and cost-effective statewide GHG emissions are reduced to 1990 levels by 2020. Two additional bills, SB 350 and SB32, were passed in 2015 further amending the states Renewables Portfolio Standard (RPS) for electrical generation and amending the reduction targets to 40% of 1990 levels by 2030.

The project proposes to allow for customer access 24 hours a day, 7 days a week, with 33 customers per day on average anticipated, and one to two employees on-site between 9 a.m. and 5 p.m., 7 days a week. This equates to an estimated 70 trips per day. The project proposes to construct 15 structures, each with a maximum of 14 enclosed RV and boat parking spaces, for a total of 231,000 square feet of buildings, and one 1,600 square-foot office, with restroom. The storage units will include electrical for battery charging purposes. No vehicle maintenance and dumping services will occur on site. Parking areas and drive aisles are proposed to be paved. Lighting will include, wall lighting on the storage buildings and

parking lot light poles, which are proposed to be 15 feet in height. All construction must meet California Green Building Standards Code (CALGreen Code), which includes mandatory provisions applicable to all new residential, commercial, and school buildings. The intent of the CALGreen Code is to establish minimum statewide standards to significantly reduce the greenhouse gas emissions from new construction. The Code includes provisions to reduce water use, wastewater generation, and solid waste generation, as well as requirements for bicycle parking and designated parking for fuel-efficient and carpool/vanpool vehicles in commercial development. The code requires mandatory inspections of building energy systems for non-residential buildings over 10,000 square feet to ensure that they are operating at their design efficiencies. It is the intent of the CALGreen Code that buildings constructed pursuant to the Code achieve at least a 15 percent reduction in energy usage when compared to the State's mandatory energy efficiency standards contained in Title 24. The Code also sets limits on VOCs (volatile organic compounds) and formaldehyde content of various building materials, architectural coatings, and adhesives. A development standard will be added to this project to address compliance with Title 24, Green Building Code, which includes energy efficiency requirements.

Senate Bill 743 (SB743) requires that the transportation impacts under the California Environmental Quality Act (CEQA) evaluate impacts by using Vehicle Miles Traveled (VMT) as a metric. Stanislaus County has currently not adopted any significance thresholds for VMT, and projects are treated on a case-by-case basis for evaluation under CEQA. However, the State of California - Office of Planning and Research (OPR) has issued guidelines regarding VMT significance under CEQA. One of the guidelines, presented in the December 2018 document Technical Advisory on Evaluating Transportation Impacts in CEQA, states that locally serving retail would generally redistribute trips from other local uses, rather than generate new trips. The proposed project fits this description of locally serving retail and therefore is presumed to create a less-than significant transportation impact related to VMT.

A referral response from the Modesto Irrigation District (MID) provided general safety information regarding existing electrical infrastructure on the site and requested that all electrical plans meet District standards and be submitted to MID for review and approval. These requirements will be reflected in the development standards applied to the project.

The project was referred to SJVAPCD, who responded with a request for additional analysis on construction and operational emissions, and on health risks. Accordingly, an Air and Health Risk Assessment Memo was prepared, dated March 23, 2022, by BaseCamp Environmental, Inc. The analysis evaluated construction and operational emissions based on the proposed construction of 15 new structures, including 14 enclosed RV and boat parking spaces and one 1,600 square-foot office, for a total floor area of 231,000 square feet on the 18.8 acre site. The Air and Health Risk Assessment Memo included an estimate of the construction and operational emissions of the project using the California Emissions Estimator Model (CalEEMod), the model recommended by the SJVAPCD, assuming that each unit would generate a total of four RV trips and four trips from passenger cars traveling to and from the storage unit per year. To ensure a conservative estimate of pollutant emissions, it was further assumed that each RV trip would consist of 100 miles each. This is based on a survey that found that approximately half of all camping trips were 100 miles or less (Statista 2021). The Air and Health Risk Assessment Memo concluded that neither the construction nor the operational criteria pollutant emissions generated by the project would exceed the SJVAPCD significance thresholds.

Development standards requiring that all applicable Air District permits be obtained and that the project meet Title 24, which includes energy efficiency requirements will be applied to the project. Impacts associated with Greenhouse Gas Emissions are expected to have a less-than significant impact. Other P-I uses may be developed on the site in the future with a use permit; at which time additional environmental review will be completed to evaluate the new proposed uses.

Mitigation: None.

References: Application materials; Referral response received from the SJVAPCD, dated December 29, 2021; Referral response received from MID, dated January 6, 2022; Air and Health Risk Assessment Memo, dated March 23, 2022, prepared by BaseCamp Environmental, Inc.; 2016 California Green Building Standards Code Title 24, Part 11(Cal Green); 2016 California Energy Code Title 24, Part 6; State of California - Office of Planning and Research (OPR) guidelines regarding VMT significance under CEQA; Stanislaus County General Plan and Support Documentation¹.

IX. HAZARDS AND HAZARDOUS MATERIALS Would the project:	Potentially Significant Impact	Less Than Significant With Mitigation Included	Less Than Significant Impact	No Impact
a) Create a significant hazard to the public or the environment through the routine transport, use, or disposal of hazardous materials?			X	
b) Create a significant hazard to the public or the environment through reasonably foreseeable upset and accident conditions involving the release of hazardous materials into the environment?			X	
c) Emit hazardous emissions or handle hazardous or acutely hazardous materials, substances, or waste within one-quarter mile of an existing or proposed school?			Х	
d) Be located on a site which is included on a list of hazardous materials sites compiled pursuant to Government Code Section 65962.5 and, as a result, would it create a significant hazard to the public or the environment?			x	
e) For a project located within an airport land use plan or, where such a plan has not been adopted, within two miles of a public airport or public use airport, would the project result in a safety hazard or excessive noise for people residing or working in the project area?				x
f) Impair implementation of or physically interfere with an adopted emergency response plan or emergency evacuation plan?			Х	
g) Expose people or structures, either directly or indirectly, to a significant risk of loss, injury or death involving wildland fires?			х	

Discussion: The project was referred to the DER Hazardous Materials (Haz Mat) Division who responded with a request that the applicant contact Haz Mat regarding the appropriate permitting requirements for hazardous materials and/or waste and that the applicant submit an application to Haz Mat for groundwater monitoring wells and exploratory borings, if applicable. The proposed project will consist of the storage of recreational vehicles. Per the application, the operation will not include or generate any hazardous wastes associated with the project. No dumping or maintenance will occur on-site. If hazardous materials were to be stored on-site, the project would be required to obtain all applicable permits through Haz Mat , including completion of a Risk Management Prevention Program and submission of hazardous materials Business information into the California Electronic Reporting System (CERS) if storing of 55 gallons, 500 pounds of a hazardous material, or of 200 cubic feet of compressed gas or more. The applicant is required to use, store, and dispose of any hazardous materials in accordance with all applicable federal, state, and local regulations.

Pesticide exposure is a risk in areas located in the vicinity of agriculture. Sources of exposure include contaminated groundwater, which is consumed, and drift from spray applications. Application of sprays is strictly controlled by the Agricultural Commissioner and can only be accomplished after first obtaining permits. All new or expanding uses approved by discretionary permit in the A-2 zoning district or on a parcel adjoining the A-2 zoning district are required to incorporate a minimum 150-foot-wide agricultural buffer setback, or 300-foot-wide buffer setback for people intensive uses. Public roadways, utilities, drainage facilities, rivers and adjacent riparian areas, landscaping, parking lots, and similar low people intensive uses are permitted uses within the buffer setback area. A referral response received from the Environmental Review Committee stated that the proposed office doesn't meet the 150-foot agricultural buffer setback requirement from the property to the west, which is currently in agricultural production. The response also pointed out that there were other surrounding parcels that were currently farmed. The office is located 100 feet from the farmed parcel to the west, which is 50 feet less than the 150-foot agricultural buffer. The site is proposed to be improved with an 8-foot-tall block wall and to be landscaped around the perimeter of the wall. Parking is a permitted use within the setback area. Accordingly, the project proposes an agricultural buffer alternative consisting of a reduced setback of 100 feet on the western property line. The

office activities will occur indoors and will include intermittent customers and one to two employees per day during operating hours.

The project site is not listed on the EnviroStor database managed by the CA Department of Toxic Substances Control or within the vicinity of any airport. The groundwater is not known to be contaminated in this area. The project does not interfere with the Stanislaus County Local Hazard Mitigation Plan, which identifies risks posed by disasters and identifies ways to minimize damage from those disasters. The site is located in a Local Responsibility Area (LRA) for fire protection and is served by Stanislaus Consolidated Fire Protection District. The project was referred to the District, however no response was received. Project impacts related to Hazards and Hazardous Materials are considered to be less-than significant impact. Other P-I uses may be developed on the site in the future with a use permit; at which time additional environmental review will be completed to evaluate the new proposed uses.

Mitigation: None.

References: Application materials; Referral response received from the Stanislaus County Environmental Review Committee, dated January 5, 2022; Referral response received from the San Joaquin Air Pollution Control District, dated December 29, 2021; Referral response received from Haz Mat, dated December 21, 2021; California Department of Toxic Substance Control's EnviroStor database; Stanislaus County General Plan and Support Documentation¹.

X. HYDROLOGY AND WATER QUALITY - Would the project:	Potentially Significant Impact	Less Than Significant With Mitigation Included	Less Than Significant Impact	No Impact
a) Violate any water quality standards or waste discharge requirements or otherwise substantially degrade surface or ground water quality?			х	
b) Substantially decrease groundwater supplies or interfere substantially with groundwater recharge such that the project may impede sustainable groundwater management of the basin?			X	
c) Substantially alter the existing drainage pattern of the site or area, including through the alteration of the course of a stream or river or through the addition of impervious surfaces, in a manner which would:			x	
(i) result in substantial erosion or siltation on – or off-site;			Х	
(ii) substantially increase the rate of amount of surface runoff in a manner which would result in flooding on- or off-site;			х	
(iii) create or contribute runoff water which would exceed the capacity of existing or planned stormwater drainage systems or provide substantial additional sources of polluted runoff; or			х	
(iv) impede or redirect flood flows?			Х	
d) In flood hazard, tsunami, or seiche zones, risk release of pollutants due to project inundation?			х	
e) Conflict with or obstruct implementation of a water quality control plan or sustainable groundwater management plan?			Х	

Discussion: Areas subject to flooding have been identified in accordance with the Federal Emergency Management Act (FEMA). The project site is located in FEMA Flood Zone X, which includes areas determined to be outside the 0.2% annual chance floodplains. All flood zone requirements will be addressed by the Building Permits Division during the building permit process. On-site areas subject to flooding have not been identified by the Federal Emergency Management Agency and/or County designated flood areas.

The project proposes to connect to the City of Modesto for public water and sewer services and has received a will-serve letter from the City of Modesto for both water and sewer services. The will-serve letter indicates that the developer will be required to construct a 12-inch water main to connect to water services and an 8-inch sewer main to connect to sewer services, at the applicant/developers expense, and that all City standards shall be met and LAFCO approval shall be obtained prior to connecting. These requirements will be incorporated into the project's development standards.

A referral response from the Department of Environmental Resources (DER) stated that if the development is unable to obtain an executed will-serve letter for water and sewer services and LAFCO approval, that the project's on-site wastewater treatment system (OWTS) will be required to meet Measure X septic and Local Agency Management Program (LAMP) standards. LAMP standards include minimum setbacks from wells to prevent negative impacts to groundwater quality. DER also stated that if an executed will-serve letter and LAFCO approval are unable to be obtained that the project will be required to apply for and be permitted as a Public Water System. Prior to the installation of any on-site well for the site, the property owner must obtain concurrence from the State of California Water Resources Control Board (SWRCB), Drinking Water Division, in accordance to CHSC, Section 116527 (SB1263) and submit an application for a water supply permit if necessary with the associated technical report to Stanislaus County DER. If the applicant is required to install a water treatment system, it will be required to be approved by the Regional Water Quality Control Board and the Department of Environmental Resources. Additionally, public water supply permits require on going testing. These comments will be included in the development standards applied to the project.

The proposed development will alter the existing drainage pattern of the site. Stormwater is proposed to be maintained onsite through an on-site storm drainage basin. A response received from the Department of Public Works indicated that a grading, drainage, and erosion/sediment control plan for the project site shall be submitted for review and approval to the Department of Public Works that includes drainage calculations and enough information to verify that runoff from the project will not flow onto adjacent properties and Stanislaus County road right-of-way and is in compliance with the current State of California National Pollutant Discharge Elimination System (NPDES) General Construction Permit. Development standards will be added to the project to reflect these requirements.

The project site is located within the San Joaquin Valley – Modesto groundwater sub-basin which is managed by the Stanislaus and Tuolumne Rivers Groundwater Basin Association Groundwater Sustainability Agency (STRGBA GSA). The Modesto basin isn't considered to be critically over drafted, but since most of the cities within the basin rely solely on groundwater, it is considered a high-priority basin. Due to that designation, the Sustainable Groundwater Management Act (SGMA) requires that the STRGBA GSA adopt and begin implementation of a Groundwater Sustainability Plan (GSP) by January 31, 2022. The City of Modesto, as the public water provider for the project, will be required to adhere to any applicable GSP requirements.

A referral response received from the Central Valley Regional Water Quality Control District provided a list of the Board's permits and programs that may be applicable to the proposed project. The developer will be required to contact Regional Water to determine which permits/standards must be met prior to construction as a development standard.

A referral response from the Modesto Irrigation District (MID) indicated that there is an existing private open-channel ditch along the project site's northern pipeline and an existing open-channel ditch (Cavil Drainage pipeline) that lies along the eastern and southern property lines which is required to be replaced within the project footprint and pressure manholes installed, per MID's standards, and a 20-foot irrigation easement be dedicated along the area of the replaced Cavil Drainage pipeline. Further MID requested that draft improvement plans be submitted to MID for review and approval and that all work within MID right-of-way be completed to MID standards and all work impacting irrigation facilities be completed during the non-irrigation season (typically November 1st to March 1st). These requirements will be reflected in the development standards applied to the project.

The project was referred to the DER Hazardous Materials (Haz Mat) Division who responded with a request that the applicant submit an application to Haz Mat for groundwater monitoring wells and exploratory borings, if applicable.

As a result of the development standards required for this project, impacts associated with drainage, water quality, and runoff are expected to have a less-than significant impact. Other P-I uses may be developed on the site in the future with a use permit; at which time additional environmental review will be completed to evaluate the new proposed uses.

Mitigation: None.

References: Application materials; Referral response received from Haz Mat, dated December 21, 2021; Will Serve letter for sewer services received from the City of Modesto, dated September 30, 2021; Will Serve letter for water services received from the City of Modesto, dated September 30, 2021; Referral response received from the Department of Public Works, dated January 5, 2022; Referral response from MID, dated January 6, 2022; Referral response received from DER, dated January 4, 2022; Referral response received from the Regional Water Quality Control District, dated January 4, 2022; Stanislaus and Tuolumne Rivers Groundwater Basin Association Groundwater Sustainability Agency website (About STRGBA - Stanislaus and Tuolumne Rivers Groundwater Basin Association); Stanislaus County General Plan and Support Documentation¹.

XI. LAND USE AND PLANNING - Would the project:	Potentially Significant Impact	Less Than Significant With Mitigation Included	Less Than Significant Impact	No Impact
a) Physically divide an established community?			Х	
b) Cause a significant environmental impact due to a conflict with any land use plan, policy, or regulation adopted for the purpose of avoiding or mitigating an environmental effect?			X	

Discussion: This is a request to amend the General Plan & zoning designations of an 18.5 total acre parcel, from Urban Transition (UT) and General Agriculture (A-2-10) to Planned Development (P-D) to allow for development consistent with permitted uses in the Planned Industrial (P-I) zoning district. Specifically, the applicant proposes the development of a RV and boat storage facility. Other P-I uses may be developed on the site in the future with a use permit; at which time additional environmental review will be completed to evaluate the new proposed uses.

The Land Use Element describes the Planned Development designation as a designation intended for land which, because of demonstrably unique characteristics, may be suitable for a variety of uses without detrimental effects on other property. As stated by the Introduction to the General Plan, General Plan Amendments affect the entire County and any evaluation must give primary concern to the County as a whole; therefore, a fundamental question must be asked in each case: "Will this amendment, if adopted, generally improve the economic, physical and social well-being of the County in general?" Additionally, the County in reviewing General Plan amendments shall consider how the levels of public and private service might be affected; as well as how the proposal would advance the long-term goals of the County. In each case, in order to take affirmative action regarding a General Plan Amendment application, it must be found that the General Plan Amendment will maintain a logical land use pattern without detriment to existing and planned land uses and that the County and other affected government agencies will be able to maintain levels of service consistent with the ability of the government agencies to provide a reasonable level of service. In the case of a proposed amendment to the Land Use diagrams of the Land Use Element, an additionally, Goal Two of the Land Use Element aims to ensure compatibility between land uses.

To approve a Rezone, the Planning Commission must find that it is consistent with the General Plan. Pursuant to the General Plan, land within a Planned Development designation should be zoned A-2 (General Agriculture) until development occurs through Planned Development zoning.

The Stanislaus County General Plan Sphere of Influence policy states, that development, other than agricultural uses and churches, which requires discretionary approval from incorporated cities, shall be referred to that city for preliminary approval. The project shall not be approved by the County unless written communication is received from the city memorializing their approval. If approved by the city, the city should specify what development standards are necessary to ensure that development will comply with city development standards. Approval from a city does not preclude the County's decision-making bodies from exercising discretion, and it may either approve or deny the project.

The project site is designated as Business-Commercial-Residential (BCR) in the City of Modesto's General Plan Land Use Diagram. The project site is designated as Urban Transition in the Land Use Element of the Stanislaus County General Plan and has a zoning designation of General Agriculture (A-2-10). Policy 2.15 of the Agricultural Element of the General Plan requires mitigation for the conversion of agricultural land resulting from a discretionary project requiring a General Plan or Community Plan amendment from Agriculture to a residential land use designation at a 1:1 ratio with agricultural land of equal quality located in Stanislaus County. The project does not propose residential development and therefore the

requirement for agricultural mitigation does not apply. Further, according to Goal Two, Policy 2.5, Implementation Measure One, of the General Plan's Agricultural Element, when defining the County's most productive agricultural areas, it is important to recognize that soil types alone should not be the determining factor; "Most Productive Agricultural Areas" do not include any land within LAFCO-approved Spheres of Influence of cities. The project site is not considered to be a most productive agricultural area as it is located within the City of Modesto's Local Agency Formation Commission (LAFCO) adopted Sphere of Influence. Generally, urban development will only occur upon annexation to a city, but such development may be appropriate prior to annexation provided the development is consistent with the land use designation of the general plan of the affected city. The City of Modesto has provided written support of the proposed project.

The project site is currently farmed in irrigated forage crops. The Burlington Northern Santa Fe Railroad (BNSF) and Terminal Avenue border the project site to the east, Litt Road to the west, Plainview Road to the north, and the City of Modesto's corporation yard, which is 40 acres, to the south. Agricultural property ranging in size from 20 to 96 acres, which is either farmed in row crops or orchards, surround the site all of which are also within the City of Modesto's Sphere of Influence. The 65 acre parcel to the west of the site, located across Litt Road, is currently under a Williamson Act Contract, as are two additional parcels which are 20 and 51 acres in size east of the site, located across the BNSF railroad and Terminal Road.

The County's Agricultural Element's Agricultural Buffer Guidelines states that new or expanding uses approved by discretionary permit in the A-2 zoning district or on a parcel adjoining the A-2 zoning district should incorporate a minimum 150-foot-wide agricultural buffer setback, or 300-foot-wide buffer setback for people intensive uses, to physically avoid conflicts between agricultural and non-agricultural uses. Public roadways, utilities, drainage facilities, rivers and adjacent riparian areas, landscaping, parking lots, and similar low people intensive uses are permitted uses within the buffer setback area. A referral response received from the Environmental Review Committee stated that the proposed office doesn't meet the 150-foot agricultural buffer setback requirement from the property to the west, which is currently in agricultural production. The response also pointed out that there were other surrounding parcels that were currently farmed. The office is located 100 feet from the farmed parcel to the west, which is 50 feet less than the 150-foot agricultural buffer. The site is proposed to be improved with an 8-foot-tall block wall and to be landscaped around the perimeter of the wall. Parking is a permitted use within the setback area. Conflicts between surrounding agricultural uses is not anticipated to occur as the office activities will occur indoors and will include intermittent customers and one to two employees per day during operating hours.

The project site is located in the LAFCO adopted Sphere of Influence for the City of Modesto. A referral response was received from the City indicating project support. The project proposes to connect to the City of Modesto for public water and sewer services and has received a will-serve letter from the City of Modesto for both water and sewer services. The will-serve letter indicates that the developer will be required to construct a 12-inch water main to connect to water services and an 8-inch sewer main to connect to sewer services, at the applicant/developers expense, and that all City standards shall be met and LAFCO approval shall be obtained prior to connecting. These requirements will be incorporated into the project's development standards.

The project will not physically divide an established community nor conflict with any habitat conservation plans. Project impacts related to land use and planning are considered to be less than significant.

Mitigation: None.

References: Application materials; Referral response received from the Stanislaus County Environmental Review Committee, dated January 5, 2022; Will Serve letter for sewer services received from the City of Modesto, dated September 30, 2021; Will Serve letter for water services received from the City of Modesto, dated September 30, 2021; Referral response received from the City of Modesto Community & Economic Development Department, Planning Division, dated December 17, 2021; Stanislaus County General Plan and Support Documentation¹.

XII. MINERAL RESOURCES - Would the project:	Potentially Significant	Less Than Significant	Less Than Significant	No Impact
	Impact	With Mitigation Included	Impact	

a) Result in the loss of availability of a known mineral resource that would be of value to the region and the residents of the state?	х	
b) Result in the loss of availability of a locally-important		
mineral resource recovery site delineated on a local general plan, specific plan or other land use plan?	X	

Discussion: The location of all commercially viable mineral resources in Stanislaus County has been mapped by the State Division of Mines and Geology in Special Report 173. There are no known significant resources on the site, nor is the project site located in a geological area known to produce resources.

No significant impacts related to Mineral Resources have been identified.

Mitigation: None.

References: Application materials; Stanislaus County General Plan and Support Documentation¹.

XIII. NOISE - Would the project result in:	Potentially Significant Impact	Less Than Significant With Mitigation Included	Less Than Significant Impact	No Impact
a) Generation of a substantial temporary or permanent increase in ambient noise levels in the vicinity of the project in excess of standards established in the local general plan or noise ordinance, or applicable standards of other agencies?			x	
b) Generation of excessive groundborne vibration or groundborne noise levels?			х	
c) For a project located within the vicinity of a private airstrip or an airport land use plan or, where such a plan has not been adopted, within two miles of a public airport or public use airport, would the project expose people residing or working in the project area to excessive noise levels?				х

Discussion: The Stanislaus County General Plan identifies noise levels up to 70 dB Ldn (or CNEL) as the normally acceptable level of noise for industrial, manufacturing, utilities, and agriculture uses. The Stanislaus County General Plan identifies noise levels for residential or other noise-sensitive land uses of up to 55 hourly Leq, dBA and 75 Lmax, dBA from 7 a.m. to 10 p.m. and 45 hourly Leq, dBA and 65 Lmax, dBA from 10 p.m. to 7 a.m. Pure tone noises, such as music, shall be reduced by five dBA; however, when ambient noise levels exceed the standards, the standards shall be increased to the ambient noise levels. The site itself is impacted by the noise generated from Terminal Avenue and the Burlington Northern Santa Fe Railroad which are on the project site's eastern border and by the Railroad crossing at Terminal Avenue and Claus Road, located approximately ¾ of a mile southeast of the site. On-site grading resulting from this project may result in a temporary increase in the area's ambient noise levels; however, noise impacts associated with on-site activities and traffic are not anticipated to exceed the normally acceptable level of noise. Noise associated with the construction work would be temporary but required to meet the noise ordinance and Noise Element standards. The site is not located within an airport land use plan. Noise impacts are considered to be less-than significant with mitigation included. Other P-I uses may be developed on the site in the future with a use permit; at which time additional environmental review will be completed to evaluate the new proposed uses.

Mitigation: None.

References: Application materials; Stanislaus County Noise Control Ordinance, General Plan, and Support Documentation¹.

XIV. POPULATION AND HOUSING - Would the project:	Potentially Significant Impact	Less Than Significant With Mitigation Included	Less Than Significant Impact	No Impact
a) Induce substantial unplanned population growth in an area, either directly (for example, by proposing new homes and businesses) or indirectly (for example, through extension of roads or other infrastructure)?			х	
b) Displace substantial numbers of existing people or housing, necessitating the construction of replacement housing elsewhere?			х	

Discussion: The site is not included in the vacant sites inventory for the 2016 Stanislaus County Housing Element, which covers the 5th cycle Regional Housing Needs Allocation (RHNA) for the county and will therefore not impact the County's ability to meet their RHNA. No population growth will be induced, nor will any existing housing be displaced as a result of this project.

Impacts related to Population and Housing are considered to be less-than significant.

Mitigation: None.

References: Application materials; Stanislaus County General Plan and Support Documentation¹.

XV. PUBLIC SERVICES - Would the project result in:	Potentially Significant Impact	Less Than Significant With Mitigation Included	Less Than Significant Impact	No Impact
a) Substantial adverse physical impacts associated with the provision of new or physically altered governmental facilities, need for new or physically altered governmental facilities, the construction of which could cause significant environmental impacts, in order to maintain acceptable service ratios, response times or other performance objectives for any of the public services:			X	
Fire protection?			X	
Police protection?			X	
Schools?			Х	
Parks?			Х	
Other public facilities?			Х	

Discussion: The project site is served by the Stanislaus Consolidated Fire District for fire protection services, the Modesto City and Sylvan Union school districts for school services, the Stanislaus County Sheriff Department for police protection, the City of Modesto for public water and sewer, Stanislaus County Parks and Recreation Department for parks facilities, and the Turlock Irrigation District (TID) for power. County adopted Public Facilities Fees, as well as fire and school fees are required to be paid based on the development type prior to issuance of a building permit. Payment of the applicable district fees will be required prior to issuance of a building permit. This project was circulated to all applicable: school, fire, police, irrigation, public works departments, and districts during the Early Consultation referral period, and no concerns were identified with regard to public services.

The project proposes to connect to the City of Modesto for public water and sewer services and has received a will-serve letter from the City of Modesto for both water and sewer services. The will-serve letter indicates that the developer will be required to construct a 12-inch water main to connect to water services and an 8-inch sewer main to connect to sewer services, at the applicant/developers expense, and that all City standards shall be met and LAFCO approval shall be obtained prior to connecting. These requirements will be incorporated into the project's development standards.

A referral response from the Department of Environmental Resources (DER) stated that if the development is unable to obtain an executed will-serve letter for water and sewer services and LAFCO approval, that the project's on-site wastewater treatment system (OWTS) will be required to meet Measure X septic and Local Agency Management Program (LAMP) standards. LAMP standards include minimum setbacks from wells to prevent negative impacts to groundwater quality. DER also stated that if an executed will-serve letter and LAFCO approval are unable to be obtained that the project will be required to apply for and be permitted as a Public Water System. Prior to the installation of any on-site well for the site, the property owner must obtain concurrence from the State of California Water Resources Control Board (SWRCB), Drinking Water Division, in accordance to CHSC, Section 116527 (SB1263) and submit an application for a water supply permit if necessary with the associated technical report to Stanislaus County DER. If the applicant is required to install a water treatment system, it will be required to be approved by the Regional Water Quality Control Board and the Department of Environmental Resources. Additionally, public water supply permits require on going testing. These comments will be included in the development standards applied to the project.

A referral response from the Modesto Irrigation District (MID) indicated that there is an existing private open-channel ditch along the project site's northern pipeline and an existing open-channel ditch (Cavil Drainage pipeline) that lies along the eastern and southern property lines which is required to be replaced within the project footprint and pressure manholes installed, per MID's standards, and a 20-foot irrigation easement be dedicated along the area of the replaced Cavil Drainage pipeline. Further MID requested that draft improvement plans be submitted to MID for review and approval and that all work within MID right-of-way be completed to MID standards and all work impacting irrigation facilities be completed during the non-irrigation season (typically November 1st to March 1st). These requirements will be reflected in the development standards applied to the project.

No significant impacts related to Public Services were identified. Other P-I uses may be developed on the site in the future with a use permit; at which time additional environmental review will be completed to evaluate the new proposed uses.

Mitigation: None.

References: Application materials; Will Serve letter for sewer services received from the City of Modesto, dated September 30, 2021; Will Serve letter for water services received from the City of Modesto, dated September 30, 2021; Referral response from MID, dated January 6, 2022; Referral response from DER, dated January 4, 2022; Stanislaus County General Plan and Support Documentation¹.

XVI. RECREATION - Would the project:	Potentially Significant Impact	Less Than Significant With Mitigation Included	Less Than Significant Impact	No Impact
a) Increase the use of existing neighborhood and regional parks or other recreational facilities such that substantial physical deterioration of the facility would occur or be accelerated?			x	
b) Include recreational facilities or require the construction or expansion of recreational facilities which might have an adverse physical effect on the environment?			x	

Discussion: This project does not include any recreational facilities and is not anticipated to increase demands for recreational facilities, as such impacts typically are associated with residential development. Non-residential development pays parks fees through the payment of public facilities fees, which are collected during the issuance of a building permit. This requirement will be incorporated into the project as a development standard.

No significant impacts related to Recreation were identified.

Mitigation: None.

References: Application materials; Stanislaus County General Plan and Support Documentation¹.

XVII. TRANSPORTATION - Would the project:	Potentially Significant Impact	Less Than Significant With Mitigation Included	Less Than Significant Impact	No Impact
a) Conflict with a program plan, ordinance or policy addressing the circulation system, including transit, roadway, bicycle and pedestrian facilities?			X	
b) Would the project conflict or be inconsistent with CEQA Guidelines section 15064.3, subdivision (b)?			X	
c) Substantially increase hazards due to a geometric design feature (e.g., sharp curves or dangerous intersections) or incompatible uses (e.g., farm equipment)?			X	
d) Result in inadequate emergency access?			X	

Discussion: The project proposes to allow for customer access 24 hours a day, 7 days a week, with 33 customers per day on average anticipated, and one to two employees on-site between 9 a.m. and 5 p.m., 7 days a week. This equates to an estimated 70 trips per day.

A referral response was received from the Stanislaus County Environmental Review Committee and from the Department of Public Works requesting that a Traffic Impact Assessment be prepared for the project.

Additionally, the response received from the Department of Public Works indicated that no parking is permitted within the road right-of-way, that the developer shall install signage at the developers expense if requested, that an encroachment permit be obtained for any work done in the road right-of-way, that all driveway locations and widths be approved by the Department of Public Works and be constructed to the applicable County or City standards, that all access be taken from Litt Road and no access be taken from Plainview Road, that road improvements be made to the applicable county/city standards, and that a Plan Check/Inspection Agreement be executed, a financial guarantee and engineers estimate be provided along with a \$5,000 deposit paid for the improvements to be constructed, and that the developer pay their fair share for improvements to the intersection of Plainview Road and Terminal Avenue. However, in lieu of paying its fair share the developer may make improvements to the intersection of Plainview Road and Terminal Avenue and the at-grade railroad crossing to accommodate an appropriate design vehicle for the proposed use, to the satisfaction of the Department of Public Works. Additionally, the Department of Public Works requested that a grading, drainage, and erosion/sediment control plan for the project site shall be submitted that includes drainage calculations and enough information to verify that runoff from the project will not flow onto adjacent properties and Stanislaus County road right-of-way and is in compliance with the current State of California National Pollutant Discharge Elimination System (NPDES) General Construction Permit. All of these requirements will be applied to the project as development standards.

As requested a Vehicle Turning Analysis was completed by KD Anderson and Associates, Inc., dated March 30, 2022. The study prepared an AutoTurn analysis for passenger vehicles towing boats and for 30-foot-long recreational vehicles at two intersections, Plainview Road at Litt Road and Plainview Road at Terminal Road to identify whether the intersections can accommodate the design vehicles. The AutoTurn analysis included a swept path analysis and a tracking path analysis. The swept path illustrates the widest path swept by the sides and overhang of the vehicle while the tracking path illustrates the wheel paths of the vehicle. The results of these paths indicated whether a design vehicle can travel the route without leaving the roadway, and whether the vehicle envelope could be impeded by existing conditions. The Plainview Road and Terminal Road intersection is a four-way intersection with stop control along Plainview Road. A rail line is present west of and paralleling Terminal Road, with about 100 feet separating the centerlines of both. The rail line was considered with regard to storage of eastbound project design vehicles at the intersection assuming the railroad gates are activated while a vehicle is waiting to enter the intersection. Additionally, all utility poles and railroad structures (crossing gates) were considered with regard to the swept path of the vehicles while the tracking path was used to determine whether the vehicles would leave the roadway. Based on the ability of the design vehicles to complete turns at the intersection, this assessment identifies whether improvements are needed to allow project-related vehicles to make turns without leaving the paved surface, encroaching into an opposing travel lane or interfering with existing facilities off the travel way. The spatial database used for this analysis included Google Earth imagery from September 2020. The assessment was conducted using AutoTURN software prepared by Transoft. The analysis determined that both vehicle types can complete westbound to southbound left turns at the Plainview Road / Litt Road intersection. However, to allow motorhomes to complete the

northbound to eastbound right turn at the intersection additional paving will be required in the southeast quadrant. Both vehicles can complete turns from and to Terminal Road at the Plainview Road intersection.

A referral response received from the City of Modesto indicated that the city reviewed the traffic study and concurred with it's conclusion and recommendation for additional paving on the project site at the Plainview/Litt Road intersection. However, the Department of Public Works reviewed the traffic analysis and requested that in addition to the pickup truck/boat combo and 30-foot-long recreational vehicles that were evaluated, that 40-foot-long recreational vehicles and pickup truck 40-foot-long recreational vehicle combos be analyzed. Additionally, County Public Works identified that the traffic analysis only covered the RV and boat parking use, not the other planned industrial uses that have been requested to be permitted by the project. The applicant responded to County Public Works request with clarification that the size of the parking stalls will not allow for 40-foot-long recreational vehicles which is why they were not analyzed in the study. Ultimately, County Public Works accepted the study and the requirement for additional paving along the Terminal Road and Plainview Road intersection but required that prior to development of any additional planned industrial uses that additional analysis be performed prior to approval. Accordingly, the requirement for paving of the Terminal Road and Plainview Road intersection and a requirement that additional land use entitlements be obtained, in the form of a use permit, prior to development of any additional uses permitted in the planned industrial zoning district, and any additional environmental review be performed as appropriate, will be incorporated into the development standards for the project.

Senate Bill 743 (SB743) requires that the transportation impacts under the California Environmental Quality Act (CEQA) evaluate impacts by using Vehicle Miles Traveled (VMT) as a metric. Stanislaus County has currently not adopted any significance thresholds for VMT, and projects are treated on a case-by-case basis for evaluation under CEQA. However, the State of California - Office of Planning and Research (OPR) has issued guidelines regarding VMT significance under CEQA. One of the guidelines, presented in the December 2018 document Technical Advisory on Evaluating Transportation Impacts in CEQA, states that locally serving retail would generally redistribute trips from other local uses, rather than generate new trips. The proposed project fits this description of locally serving retail and therefore is presumed to create a less-than significant transportation impact related to VMT.

Impacts associated with Transportation are expected to have a less-than significant impact.

Mitigation: None.

References: Application materials; Vehicle Turning Analysis completed by KD Anderson and Associates, Inc., dated March 30, 2022; Referral response received from the City of Modesto regarding the traffic study, dated April 5, 2022; Referral response received from the Stanislaus County Environmental Review Committee, dated January 5, 2022; Referral response received from the Department of Public Works, dated January 5, 2022, and an email dated May 9, 2022; Applicant email, dated April 7, 2022; Stanislaus County General Plan and Support Documentation¹.

XVIII. TRIBAL CULTURAL RESOURCES - Would the project:	Potentially Significant Impact	Less Than Significant With Mitigation Included	Less Than Significant Impact	No Impact
a) Cause a substantial adverse change in the significance of a tribal cultural resource, defined in Public Resources Code section 21074 as either a site, feature, place, cultural landscape that is geographically defined in terms of the size and scope of the landscape, sacred place, or object with cultural value to a California native American tribe, and that is:			X	
i) Listed or eligible for listing in the California Register of Historical Resources, or in a local register of historical resources as defined in Public Resources Code section 5020.1(k), or			X	

ii) A resource determined by the lead agency, in its		
discretion and supported by substantial evidence, to be		
significant pursuant to criteria set for the in subdivision (c)		
of Public Resource Code section 5024.1. In applying the	v	
criteria set forth in subdivision (c) of Public Resource Code	X	
section 5024.1, the lead agency shall consider the		
significance of the resource to a California Native American		
tribe.		ļ

Discussion: As this project is a General Plan Amendment it was referred to the tribes listed with the Native American Heritage Commission (NAHC), in accordance with SB 18. No tribes responded with a request for consultation or with any project comments. However, a response was received from the Tuolumne Me-Wuk Tribal Council indicating they had no comments or concerns with the project. Tribal notification of the project was not referred to any tribes in conjunction with AB 52 requirements, as Stanislaus County has not received any requests for consultation from the tribes listed with the NAHC. A records search conducted by the Central California Information Center (CCIC) indicated that there are no historical, cultural, or archeological resources recorded on-site and that the site has a low sensitivity for the discovery of such resources. A development standard will be added to the project which requires if any cultural or tribal resources are discovered during project-related activities, all work is to stop, and the lead agency and a qualified professional are to be consulted to determine the importance and appropriate treatment of the find. Tribal Impacts are considered to be less-than significant.

Mitigation: None.

References: Application materials; Referral response received from the Tuolumne Me-Wuk Tribal Council, dated January 3, 2022; Central California Information Center Report for the project site, dated October 8, 2021; County General Plan and Support Documentation¹.

XIX. UTILITIES AND SERVICE SYSTEMS - Would the project:	Potentially Significant Impact	Less Than Significant With Mitigation Included	Less Than Significant Impact	No Impact
a) Require or result in the relocation or construction of new or expanded water, wastewater treatment or storm water drainage, electric power, natural gas, or telecommunications facilities, the construction or relocation of which could cause significant environmental effects?			x	
b) Have sufficient water supplies available to serve the project and reasonably foreseeable future development during normal, dry and multiple dry years?			X	
c) Result in a determination by the wastewater treatment provider which serves or may serve the project that it has adequate capacity to serve the project's projected demand in addition to the provider's existing commitments?			X	
d) Generate solid waste in excess of State or local standards, or in excess of the capacity of local infrastructure, or otherwise impair the attainment of solid waste reduction goals?			Х	
e) Comply with federal, state, and local management and reduction statutes and regulations related to solid waste?			x	

Discussion: Limitations on providing services have not been identified.

The project proposes to connect to the City of Modesto for public water and sewer services and has received a will-serve letter from the City of Modesto for both water and sewer services. The will-serve letter indicates that the developer will be required to construct a 12-inch water main to connect to water services and an 8-inch sewer main to connect to sewer

services, at the applicant/developers expense, and that all City standards shall be met and LAFCO approval shall be obtained prior to connecting. These requirements will be incorporated into the project's development standards.

A referral response from the Department of Environmental Resources (DER) stated that the project's on-site wastewater treatment system (OWTS) will be required to meet Measure X septic and Local Agency Management Program (LAMP) standards. LAMP standards include minimum setbacks from wells to prevent negative impacts to groundwater quality. DER also stated that the project will require an amendment to the existing Public Water System. Prior to the installation of any water infrastructure for the site, the property owner must obtain concurrence from the State of California Water Resources Control Board (SWRCB), Drinking Water Division, in accordance to CHSC, Section 116527 (SB1263) and submit an application for a water supply permit if necessary with the associated technical report to Stanislaus County DER. If the applicant is required to install a water treatment system, it will be required to be approved by the Regional Water Quality Control Board and the Department of Environmental Resources. Additionally, water supply permits require on going testing.

The proposed development will alter the existing drainage pattern of the site. Stormwater is proposed to be maintained onsite through an on-site storm drainage basin. A response received from the Department of Public Works indicated that a grading, drainage, and erosion/sediment control plan for the project site shall be submitted for review and approval to the Department of Public Works that includes drainage calculations and enough information to verify that runoff from the project will not flow onto adjacent properties and Stanislaus County road right-of-way and is in compliance with the current State of California National Pollutant Discharge Elimination System (NPDES) General Construction Permit. Development standards will be added to the project to reflect these requirements.

A referral response from the Modesto Irrigation District (MID) indicated that there is an existing private open-channel ditch along the project site's northern pipeline and an existing open-channel ditch (Cavil Drainage pipeline) that lies along the eastern and southern property lines which is required to be replaced within the project footprint and pressure manholes installed, per MID's standards, and a 20-foot irrigation easement be dedicated along the area of the replaced Cavil Drainage pipeline. Further MID requested that draft improvement plans be submitted to MID for review and approval and that all work within MID right-of-way be completed to MID standards and all work impacting irrigation facilities be completed during the non-irrigation season (typically November 1st to March 1st). MID's response also provided general safety information regarding existing electrical infrastructure on the site and requested that all electrical plans meet District standards and be submitted to MID for review and approval. These requirements will be reflected in the development standards applied to the project.

No significant impacts related to Utilities and Services Systems have been identified. Other P-I uses may be developed on the site in the future with a use permit; at which time additional environmental review will be completed to evaluate the new proposed uses.

Mitigation: None.

References: Application materials; Will Serve letter for sewer services received from the City of Modesto, dated September 30, 2021; Will Serve letter for water services received from the City of Modesto, dated September 30, 2021; Referral response received from the Department of Public Works, dated January 5, 2022; Referral response MID, dated January 6, 2022; Referral response received from DER, dated January 4, 2022; Stanislaus County General Plan and Support Documentation¹.

XX. WILDFIRE – If located in or near state responsibility areas or lands classified as very high fire hazard severity zones, would the project:	Potentially Significant Impact	Less Than Significant With Mitigation Included	Less Than Significant Impact	No Impact
a) Substantially impair an adopted emergency response plan or emergency evacuation plan?			х	
b) Due to slope, prevailing winds, and other factors, exacerbate wildfire risks, and thereby expose project occupants to, pollutant concentrations from a wildfire or the uncontrolled spread of a wildfire?			x	

c) Require the installation of maintenance of associated infrastructure (such as roads, fuel breaks, emergency water sources, power lines or other utilities) that may exacerbate fire risk or that may result in temporary or ongoing impacts to the environment?	х	
d) Expose people or structures to significant risks, including downslope or downstream flooding or landslides, as a result of runoff, post-fire slope instability, or drainage changes?	x	

Discussion: The Stanislaus County Local Hazard Mitigation Plan identifies risks posed by disasters and identifies ways to minimize damage from those disasters. With the Wildfire Hazard Mitigation Activities of this plan in place, impacts to an adopted emergency response plan or emergency evacuation plan are anticipated to be less-than significant. The terrain of the site is relatively flat, and the site has access to a County-maintained road. The site is located in a Local Responsibility Area (LRA) for fire protection, the southern half is designated as urban and the northern half as nonurban and is served by Stanislaus Consolidated Fire Protection District. The project was referred to the District, but no response was received. California Building Code establishes minimum standards for the protection of life and property by increasing the ability of a building to resist intrusion of flame and embers. No construction is proposed but if future construction does occur it will be required to meet fire code, which will be verified through the building permit review process. A grading and drainage plan will be required for the RV parking area and all fire protection, and emergency vehicle access standards met. These requirements will be applied as development standards for the project. Accordingly, wildfire risk and risks associated with postfire land changes are considered to be less-than significant. Other P-I uses may be developed on the site in the future with a use permit; at which time additional environmental review will be completed to evaluate the new proposed uses.

Mitigation: None.

References: Application materials; California Building Code Title 24, Part 2, Chapter 7; Stanislaus County Local Hazard Mitigation Plan; Stanislaus County General Plan and Support Documentation¹.

XXI. MANDATORY FINDINGS OF SIGNIFICANCE -	Potentially Significant Impact	Less Than Significant With Mitigation Included	Less Than Significant Impact	No Impact
a) Does the project have the potential to substantially degrade the quality of the environment, substantially reduce the habitat of a fish or wildlife species, cause a fish or wildlife population to drop below self-sustaining levels, threaten to eliminate a plant or animal community, substantially reduce the number or restrict the range of a rare or endangered plant or animal or eliminate important examples of the major periods of California history or prehistory?			X	
b) Does the project have impacts that are individually limited, but cumulatively considerable? ("Cumulatively considerable" means that the incremental effects of a project are considerable when viewed in connection with the effects of past projects, the effects of other current projects, and the effects of probable future projects.)			х	
c) Does the project have environmental effects which will cause substantial adverse effects on human beings, either directly or indirectly?			х	

Discussion: Review of this project has not indicated any potential for cumulative impacts which might significantly impact the environmental quality of the site and/or the surrounding area. The project site is designated as Business-Commercial-Residential (BCR) in the City of Modesto's General Plan Land Use Diagram. The project is located within the City of Modesto's LAFCO adopted Sphere of Influence (SOI). Development within a city SOI cannot be approved, except for

churches and agricultural related uses, without support from the city. The City of Modesto has provided written support of the proposed project. The project site is currently farmed in irrigated forage crops. The Burlington Northern Santa Fe Railroad (BNSF) and Terminal Avenue border the project site to the east, Litt Road to the west, Plainview Road to the north, and the City of Modesto's corporation yard, which is 40 acres, to the south. Agricultural property ranging in size from 20 to 96 acres, zoned A-2-40, which is either farmed in irrigated forage crops or orchards, surround the site to the north, east, and west, all of which are also within the City of Modesto's Sphere of Influence. Several commercially developed properties exist within a ½ mile of the project site including a high school, baseball facility, and mini storage facility. Outside of the permitted uses for the A-2 zoning district, development of the surrounding properties would require discretionary approval, additional environmental review, and city support. Approval of the project is not anticipated to set a precedent for further development of the surrounding area. Other P-I uses may be developed on the site in the future with a use permit; at which time additional environmental review will be completed to evaluate the new proposed uses.

Mitigation: None.

References: Application materials; Initial Study; Stanislaus County General Plan and Support Documentation¹.

¹Stanislaus County General Plan and Support Documentation adopted in August 23, 2016, as amended. *Housing Element* adopted on April 5, 2016.

DATE: March 23, 2022

TO: Kristin Doud, Stanislaus County Community Development Department

FROM: Terry Farmer, Senior Environmental Planner

RE: General Plan Amendment and Rezone Application PLN2021-0108

James Bates RV and Boat Storage

Dear Ms. Doud,

This memo is a response to a letter from the San Joaquin Valley Air Pollution Control District (SJVAPCD) dated December 29, 2021 regarding potential air quality impacts of the James Bates RV and Boat Storage project. The proposed project is located at the southeast corner of Plainview Road and Litt Road, northeast of Modesto. The project proposes to amend the General Plan designation for and to rezone two parcels totaling 18.8 acres to allow for the development of an RV and boat storage facility. As proposed, the project would construct 15 new structures, including 14 enclosed RV and boat parking spaces and one 1,600-square foot office, for a total floor area of 231,000 square feet. The project is proposed to be constructed in three phases, with the first phase consisting of six RV and boat parking structures and the office building. The subsequent phases would be constructed based on market conditions, and it is possible that these subsequent phases would not be developed. Therefore, our response to the SJVAPCD letter focuses on the first phase of the proposed project.

1. Project-Related Criteria Pollutant Emissions

The SJVAPCD recommended that a more detailed preliminary review of the project's construction and operational emissions be conducted. In response, Base Camp Environmental has prepared an estimate of the construction and operational emissions of the project using the California Emissions Estimator Model (CalEEMod), the model recommended by the SJVAPCD. The first phase proposes development that would provide 168 storage units. For the CalEEMod estimate, it is assumed that all units would be occupied by RVs or that any stored boats would be towed by RVs. Moreover, it is assumed that each unit would generate a total of four RV trips and four trips from passenger cars traveling to and from the storage unit per year. To ensure a conservative estimate of pollutant emissions, it was further assumed that each RV trip would consist of 100 miles each. This is based on a survey that found that approximately half of all camping trips were 100 miles or less (Statista 2021).

The results of the CalEEMod run are attached to this memo as Exhibit A. A summary of the results is provided in the table below, along with the CEQA significance thresholds for the criteria pollutants as established by SJVAPCD.

	ROG	NO_x	CO	SO_x	PM_{10}	PM _{2.5}
Significance Thresholds (tons/year) ¹	10	10	100	27	15	15
Construction Emissions (tons/year) ²	0.31	1.28	1.38	<0.01	0.12	0.07
Exceeds threshold?	No	No	No	No	No	No
Operational Emissions (tons/year) ³	0.48	0.16	0.16	< 0.01	0.04	0.02
Exceeds threshold?	No	No	No	No	No	No

¹ Applies to both construction and operational emissions.

As shown in the table, neither the construction nor the operational criteria pollutant emissions generated by the project would exceed the SJVAPCD significance thresholds. As such, the project would have no significant impacts related to criteria pollutant emissions.

2. Health Risk Screening/Assessment

The SJVAPCD recommended a screening that includes all sources of emissions that may have a significant health impact. For this project, the only emission that may have a significant health effect would be diesel particulate matter, a toxic air contaminant resulting primarily from diesel engine combustion.

Exhaust PM2.5 emissions estimated by CalEEMod were used to estimate diesel particulate emissions. Exhaust PM2.5 emissions are considered a surrogate for diesel particulate matter released from construction equipment in Health Risk Assessments. Based on the CalEEMod run, the total exhaust PM2.5 emissions generated by project construction would be approximately 104 pounds over the estimated eight-month construction period. This amount is relatively small and would readily dissipate and would not be concentrated such as to affect any nearby sensitive receptors. The nearest known sensitive receptor is a rural residence more than 500 meters (approximately 0.35 miles) to the east.

Operational diesel particulate matter emissions are of greater concern, since these emissions would occur for a longer time period, thereby presenting a greater health risk to any nearby sensitive receptors. To determine if a more detailed health risk assessment would be required, the Facility Prioritization Score for cancer risk for the project was calculated. The calculation is based on the procedures set forth in the CAPCOA Prioritization Guidelines, which have been adopted by the SJVAPCD. Based on the operational exhaust PM2.5 emissions from the project and the distance to the nearest

² Maximum emissions in a calendar year.

³ Annual emissions.

sensitive receptor, the Facility Prioritization Score for the project is 0.004, which is well below the threshold of 10 set by the SJVAPCD. Because of this, the project is not considered to pose a potential health risk to nearby sensitive receptor, and a Health Risk Assessment is not considered necessary.

3. Ambient Air Quality Analysis

An Ambient Air Quality Analysis (AAQA) is required by SJVAPCD for any development project with emissions that exceed 100 pounds per day. Based on the results of the CalEEMod run for the project, none of its operational pollutant emissions would exceed 100 pounds per day. Therefore, an AAQA for the project is not required.

4. Cumulative Air Impacts

The SJVAPCD requests a discussion as to whether the project may have cumulatively considerable impacts on air quality. As noted above, project operational emissions would not exceed SJVAPCD significance thresholds. Future attainment of federal and State ambient air quality standards is a function of successful implementation of the SJVAPCD's attainment plans. Consequently, the application of significance thresholds for criteria pollutants is relevant to the determination of whether a project's individual emissions would have a cumulatively significant impact on air quality.

Pursuant to the SJVAPCD's guidance, if project-specific emissions would be less than the thresholds of significance for criteria pollutants, the project would not be expected to result in a cumulatively considerable net increase of any criteria pollutant for which the SJVAPCD is in nonattainment under applicable federal or State ambient air quality standards. As project emissions would be well below SJVAPCD significance thresholds, the project would not have impacts that are cumulatively considerable.

5. Vegetative Barriers and Urban Greening

The SJVAPCD suggests the County consider the feasibility of incorporating vegetative barriers and urban greening to further reduce exposure of sensitive receptors to pollutant emissions. The project is in a rural area and, as noted above, there are no sensitive receptors close to the project site. Moreover, the emissions generated by the project would be very low and would not be concentrated in any specific area. Therefore, incorporating vegetative barriers and urban greening as part of the project would not meaningfully reduce either criteria pollutant or air toxic emissions and is therefore considered inappropriate.

6. District Rules and Regulations

The SJVAPCD noted that the project could be subject to SJVAPCD Rules 2010 and 2201 – Air Quality Permitting for Stationary Sources. Stationary sources include any building, structure, facility, or installation which emits or may emit any affected pollutant directly

or as a fugitive emission. Rule 2010 requires operators of emission sources to obtain an Authority to Construct and a Permit to Operate, while Rule 2201 requires new and modified stationary sources to mitigate their emissions using best available control technology. The proposed project does not include stationary sources as defined in the subject Rules, therefore these rules would not apply.

SJVAPCD Rule 9510, also known as the Indirect Source Rule, requires projects that meet specified criteria to implement measures to reduce NOx and PM10 construction and operational emissions by specified percentages, either directly or through payment of an off-site fee. The SJVAPCD considers the proposed project to be a light industrial use with total square footage exceeding 25,000 square feet, which would subject the project to Rule 9510 requirements. However, Rule 9510 Section 4.3 exempts development projects with a mitigated baseline below two tons per year of NOx and two tons per year of PM10 from the rule's mitigation requirements and off-site fee payments. As shown above, the CalEEMod run indicates that project operational emissions of NOx and PM10 would be below two tons annually. The project would be required to submit an Air Impact Assessment in accordance with Rule 9510, but it would not be subject to the rule's NOx and PM10 mitigation requirements or off-site fee payments.

The project would comply with Rules 4102, 4601, and 4641 if necessary. The project also would be required to comply with Regulation VIII, which controls fugitive dust emissions during construction activities.

7. District Comment Letter

It is our understanding that the County has already provided a copy of SJVAPCD comment letter to the project applicant.

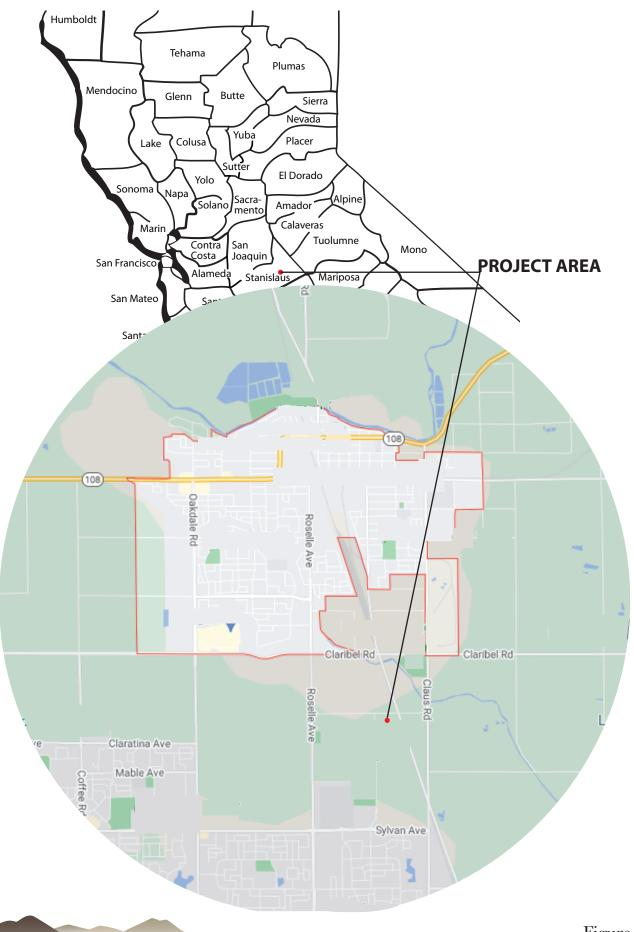
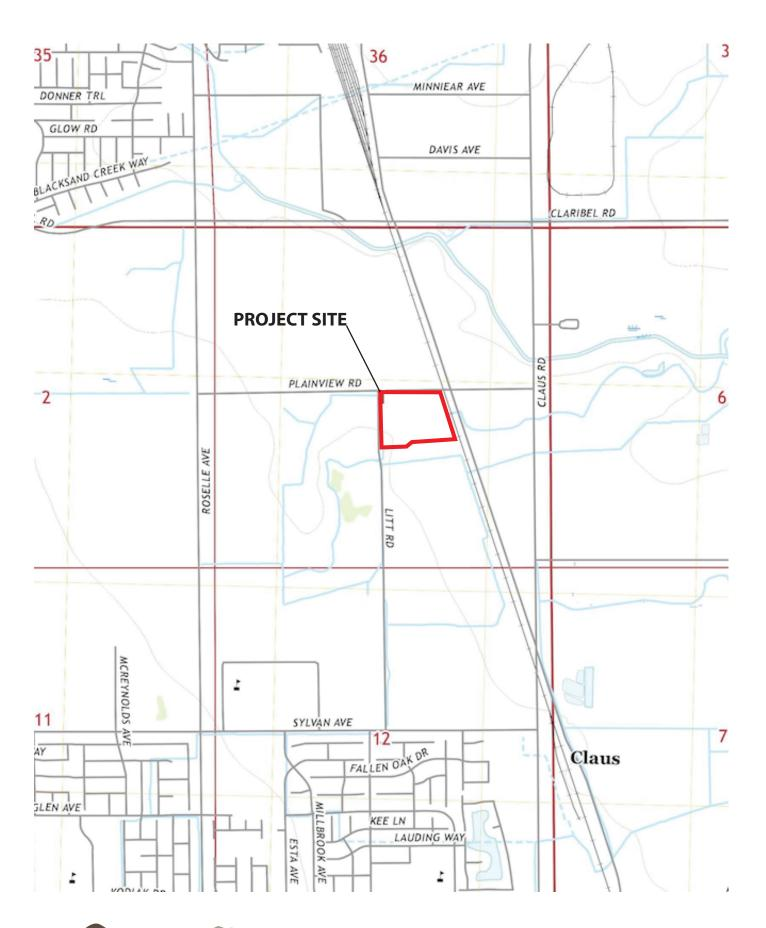


Figure 1-1 REGIONAL PROJECT LOCATION



BaseCamp Environmental

SOURCE: USGS Quadrangle Map, Riverbank, CA 2021.

Figure 1-2 USGS MAP





Figure 1-3 AERIAL PHOTO

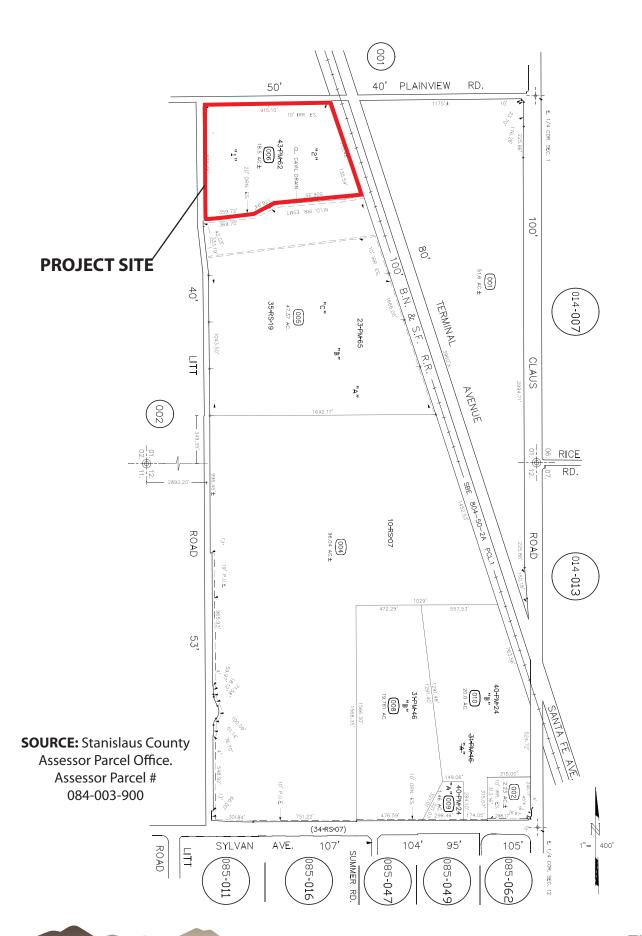


Figure 1-4 ASSESSOR PARCEL MAP

EXHIBIT A

CALEEMOD RESULTS FOR PROJECT

Page 1 of 33

Date: 3/14/2022 9:34 AM

Litt Road RV Storage - Sutter County, Annual

EMFAC Off-Model Adjustment Factors for Gasoline Light Duty Vehicle to Account for the SAFE Vehicle Rule Not Applied

Litt Road RV Storage

Sutter County, Annual

1.0 Project Characteristics

1.1 Land Usage

Land Uses	Size	Metric	Lot Acreage	Floor Surface Area	Population
General Office Building		1000sqft	0.04	1,600.00	0
Unrefrigerated Warehouse-No Rail		1000sqft 2.53 110,250.00 0	2.53	110,250.00	0

1.2 Other Project Characteristics

Urbanization	Rural	Wind Speed (m/s)	2.2	Precipitation Freq (Days)	61
Climate Zone	ಣ			Operational Year	2024
Utility Company	Modesto Irrigation District				

0.004

N2O Intensity (Ib/MWhr)

0.033

CH4 Intensity (Ib/MWhr)

452.98

CO2 Intensity (Ib/MWhr)

1.3 User Entered Comments & Non-Default Data

Construction Phase - No demolition. Estimated construction schedule.

Off-road Equipment - CalEEMod defaults.

Architectural Coating - Per SJVAPCD Rule 4601.

Vehicle Trips - Warehouse rate based on estimated vehicle traffic.

Fleet Mix - Anticipated vehicle fleet mix.

Area Coating - Per SJVAPCD Rule 4601.

Water And Wastewater - Water use rates similar for both land uses.

Solid Waste - SOlid waste rates similar for both land uses.

Land Use Change -

Construction Off-road Equipment Mitigation -

Area Mitigation -

Page 2 of 33

Date: 3/14/2022 9:34 AM

Litt Road RV Storage - Sutter County, Annual

EMFAC Off-Model Adjustment Factors for Gasoline Light Duty Vehicle to Account for the SAFE Vehicle Rule Not Applied

Water Mitigation -

Waste Mitigation -

Table Name	Column Name	Default Value	New Value
tblAreaCoating	Area_EF_Nonresidential_Exterior	0	50
tblAreaCoating	Area_EF_Nonresidential_Interior	0	50
tblAreaCoating	Area_EF_Parking	0	150
tblAreaCoating	Area_EF_Residential_Exterior	0	150
tblAreaCoating	Area_EF_Residential_Interior	0	150
tbIAreaCoating	Area_Nonresidential_Exterior	0	55925
tblAreaCoating	Area_Nonresidential_Interior	0	167775
tblAreaCoating	ReapplicationRatePercent	0	10
tblConstDustMitigation	WaterUnpavedRoadVehicleSpeed	0	15
tblConstructionPhase	NumDays	10.00	5.00
tblConstructionPhase	NumDays	20.00	0.00
tblConstructionPhase	NumDays	10.00	5.00
tblProjectCharacteristics	UrbanizationLevel	Urban	Rural

2.0 Emissions Summary

Date: 3/14/2022 9:34 AM Page 3 of 33 CalEEMod Version: CalEEMod.2020.4.0

Litt Road RV Storage - Sutter County, Annual

EMFAC Off-Model Adjustment Factors for Gasoline Light Duty Vehicle to Account for the SAFE Vehicle Rule Not Applied

2.1 Overall Construction

Unmitigated Construction

-		PM10 Lotal	PM10 PM10 Total PM2.5
	tons/yr	tons/yr	tons/yr
0.0543 0.1192 0.0166 0.0519 0.0685 0.0000 250.0827 250.0827 0.0364 5.9000e- 252.7500	50 0.0543 0.1	.17 2.9100e- 0.0650 0.0543 0.17 003	0.0650
0.0351 5.1900e- 0.0152 003	0.0159	0.0193 0.0159	0.0159
0.0166 0.0519	50 0.0543 0.1192	0.0650 0.0543	0.0543

Mitigated Construction

0		86	- ω	86
CO2e		252.74	81.8318	252.7498
N20		5.9000e- 003	1.5900e- 003	5.9000e- 003
CH4	/yr	0.0364	0.0120	0.0364
Total CO2	MT/yr	250.0825	81.0585	250.0825
Bio- CO2 NBio- CO2 Total CO2		250.0825	0.0000 81.0585 81.0585	250.0825 250.0825
Bio- CO2		0.0000	0.0000	0.0000
PM2.5 Total		0.0543 0.1161 0.0162 0.0519 0.0682 0.0000 250.0825 250.0825 0.0364 5.9000e- 252.7498	0.0204	0.0682
Exhaust PM2.5		0.0519	0.0152	0.0519
Fugitive PM2.5		0.0162	0.0351 5.1900e- 003	0.0162
PM10 Total		0.1161	0.0351	0.1161
Exhaust PM10	tons/yr	0.0543	0.0159	0.0543
Fugitive PM10	ton	0.0618	0.0193	0.0618
805		2.9100e- 003	9.5000e- 004	1.3817 2.9100e- 003
00		1.3817	0.4638	1.3817
×ON		0.1651 0.0868 1.3817 2.9100e- 0.0618	0.3101 0.0238 0.4638 9.5000e- 004	0.0868
ROG		0.1651	0.3101	0.3101
	Year	2023	2024	Maximum

Page 4 of 33

Date: 3/14/2022 9:34 AM

Litt Road RV Storage - Sutter County, Annual

EMFAC Off-Model Adjustment Factors for Gasoline Light Duty Vehicle to Account for the SAFE Vehicle Rule Not Applied

C02e	0.00						
N20	00'0						
СН4	0.00	ırter)					
Total CO2	0.00	X (tons/qua					
Bio-CO2 NBio-CO2 Total CO2	0.00	d ROG + NO	0.0975	0.0920	0.0920	0.3037	0.3037
Bio-CO2	00'0	Maximum Mitigated ROG + NOX (tons/quarter)					
PM2.5 Total	6:0	Maxim					
Exhaust PM2.5	00:0	uarter)					
Fugitive PM2.5	1.61	Maximum Unmitigated ROG + NOX (tons/quarter)					
PM10 Total	2.07	ted ROG + N	0.5483	0.5397	0.5308	0.5239	0.5483
Exhaust PM10	00'0	m Unmitiga					
Fugitive PM10	3.79	Maximu					
802	0.00	End Date	7-31-2023	10-31-2023	1-31-2024	4-30-2024	Highest
8	0.00	End	7-31	10-31	1-31	4-30	Hig
NOX	93.40	Start Date	5-1-2023	8-1-2023	11-1-2023	2-1-2024	
ROG	00.0	Sta	5.	8	11.	2-	
	Percent Reduction	Quarter	1	2	3	4	

2.2 Overall Operational

Unmitigated Operational

CO2e		2.1300e- 003	321.1807	59.3344	1.4987	1.5352	383.5511
N2O			3.8300e- 003	2.3000e- (0.0000	4.4000e- 004	6.5700e- 003
CH4	/yr		0.0176	5.4000e- 2 004	0.0358	0.0186	0.0725
Total CO2	MT/yr	2.0000e- 003	319.5990	58.6360	0.6049	0.9381	379.7800
Bio- CO2 NBio- CO2 Total CO2		2.0000e- 003	319.5990	58.6360	0.0000	0.7577	378.9946
Bio- CO2		0.0000	0.0000	0.0000	0.6049	0.1804	0.7854
PM2.5 Total		0.0000	7.4300e- 003	9.9100e- 003	0.0000	0.0000	0.0173
Exhaust PM2.5		0.0000	7.4300e- 003	1.4200e- 003	0.0000	0.0000	8.8500e- 003
Fugitive PM2.5			 	8.4900e- 003		 	8.4900e- 003
PM10 Total		0.0000	7.4300e- 003	0.0315	0.0000	0.0000	0.0389
Exhaust PM10	s/yr	0.0000	7.4300e- 003	1.4900e- 003	0.0000	0.0000	8.9200e- 003
Fugitive PM10	tons/yr			0.0300		r 	0.0300
S02		0.0000	5.9000e- 004	6.3000e- 004			1.2200e- 003
00		1.0300e- 003	0.0822	0.0728			0.1560
×ON		0.4629 1.0000e- 1.0300e- 0.0000 0.0000 0.000	0.0978	0.0640			0.1618
ROG		0.4629	0.0108	4.9000e- 003			0.4785
	Category	Area	:	:	Waste	Water	Total

Litt Road RV Storage - Sutter County, Annual

Date: 3/14/2022 9:34 AM

EMFAC Off-Model Adjustment Factors for Gasoline Light Duty Vehicle to Account for the SAFE Vehicle Rule Not Applied

2.2 Overall Operational

Mitigated Operational

	ROG	×ON	00	SO2	Fugitive PM10	Exhaust PM10	PM10 Total	Fugitive PM2.5	Exhaust PM2.5	PM2.5 Total	Bio- CO2	NBio- CO2 Total CO2	Total CO2	CH4	N20	CO2e
Category					tons/yr	s/yr							MT/yr	/yr		
Area	0.4629	0.4629 1.0000e- 1.0300e- 005 003	1.0300e- 003	0.000.0		0.0000	0.000.0		0.0000	0000.0	0.0000	2.0000e- 003	2.0000e- 003	1.0000e- 005	0.0000	2.1300e- 003
Energy	0.0108	0.0978	0.0822	·		7.4300e- 003	7.4300e- 003		į ,	7.4300e- 003	0.0000	319.5990	319.5990	0.0176	3.8300e- 003	321.1807
Mobile	4.9000e- 003	0.0640	0.0728	6.3000e- 004	0.0300	1.4900e- 003	0.0315	8.4900e- 003	1.4200e- 003	9.9100e- 003	0.0000	58.6360	58.6360	5.4000e- 004	2.3000e- 003	59.3344
Waste						0.0000	0.0000		0.0000	0.0000	0.1512	0.0000	0.1512	8.9400e- 003	0.0000	0.3747
Water						0.0000	0.0000		0.0000	0.0000	0.1444	0.6061	0.7505	0.0149	3.6000e- 004	1.2282
Total	0.4785	0.1618	0.1560	1.2200e- 003	0.0300	8.9200e- 003	0.0389	8.4900e- 003	8.8500e- 003	0.0173	0.2956	378.8431 379.1387	379.1387	0.0419	6.4900e- 003	382.1200

CO2e	0.37
N20	1.22
CH4	42.13
Total CO2	0.17
Bio- CO2 NBio-CO2 Total CO2	0.04
Bio- CO2	62.36
PM2.5 Total	0.00
Exhaust PM2.5	0.00
Fugitive PM2.5	0.00
PM10 Total	00'0
Exhaust PM10	00'0
Fugitive PM10	0.00
S02	0.00
00	0.00
NOx	0.00
ROG	0.00
	Percent Reduction

Page 6 of 33

Date: 3/14/2022 9:34 AM

Litt Road RV Storage - Sutter County, Annual

EMFAC Off-Model Adjustment Factors for Gasoline Light Duty Vehicle to Account for the SAFE Vehicle Rule Not Applied

2.3 Vegetation

Vegetation

COZe	MT	-37.2000	-37.2000
	Category	Vegetation Land Change	Total

3.0 Construction Detail

Construction Phase

Phase Number	Phase Name	Phase Type	Start Date	End Date	Num Days Num Days Week	Num Days	Phase Description
1	Demolition	Demolition	5/1/2023	4/30/2023	9	0	
7	Site Preparation	Site Preparation	5/1/2023	5/3/2023	5	3	
က	Grading	Grading	5/4/2023	5/11/2023	5	9	
4	Building Construction	Building Construction	5/12/2023	3/14/2024	5	220	
5	Paving		3/15/2024	3/21/2024	5	5	
9	Architectural Coating	Architectural Coating	3/22/2024	3/28/2024	5	5	

Acres of Grading (Site Preparation Phase): 4.5

Acres of Grading (Grading Phase): 6

Acres of Paving: 0

Residential Indoor: 0; Residential Outdoor: 0; Non-Residential Indoor: 167,775; Non-Residential Outdoor: 55,925; Striped Parking Area: 0 (Architectural Coating – sqft)

Litt Road RV Storage - Sutter County, Annual

Page 7 of 33

EMFAC Off-Model Adjustment Factors for Gasoline Light Duty Vehicle to Account for the SAFE Vehicle Rule Not Applied

OffRoad Equipment

Phase Name	Offroad Equipment Type	Amount	Usage Hours	Horse Power	Load Factor
Demolition	Concrete/Industrial Saws	1	8.00	81	0.73
Demolition	Rubber Tired Dozers		8.00	247	0.40
Demolition	Tractors/Loaders/Backhoes	3	8.00	26	0.37
Site Preparation	Graders	-	8.00	187	0.41
Site Preparation	Scrapers		8.00	367	0.48
Site Preparation	Tractors/Loaders/Backhoes		7.00	26	0.37
Grading	Graders		8.00	187	0.41
Grading	Rubber Tired Dozers		8.00	247	0.40
Grading	Tractors/Loaders/Backhoes	2	7.00	26	0.37
Building Construction	Cranes		8.00	231	0.29
Building Construction	Forklifts	2	7.00	68	0.20
Building Construction	Generator Sets		8.00	84	0.74
Building Construction	Tractors/Loaders/Backhoes		9.00	26	0.37
Building Construction	Welders	3	8.00	46	0.45
Paving	Cement and Mortar Mixers	_	8.00	6	0.56
Paving	Pavers	-	8.00	130	0.42
Paving	Paving Equipment	-	8.00	132	0.36
Paving	Rollers	2	8.00	80	0.38
Paving	Tractors/Loaders/Backhoes		8.00	6	0.37
Architectural Coating	Air Compressors	1	00.9	78	0.48

Trips and VMT

Phase Name	Offroad Equipment Count	Worker Trip Number	Vendor Trip Number	Hauling Trip Number	Vendor Trip Hauling Trip Worker Trip Number Length	Vendor Trip Hauling Trip Length	Hauling Trip Length	Worker Vehicle Class	Vendor Vehicle Class	Venicle Class Vehicle Class
Demolition	emolition	0.00	00:0		16.80	09:9			HDT_Mix	HHDT
Site Preparation					16.80			20.00 LD_Mix	HDT_Mix HHDT	

Page 8 of 33

Date: 3/14/2022 9:34 AM

Litt Road RV Storage - Sutter County, Annual

	EMFAC Off-Model Adjustment Factors for Gasoline Light Duty Vehicle to Account for the SAFE Vehicle Rule Not Applied	djustment	actors for	Gasoline Li	ight Duty Vel	nicle to Acc	ount for the	ne SAFE Vehi	cle Rule Not	Applied
Grading		10.00	0.00	204.00	16.80	09.9	20.00 LD_Mix	_D_Mix	HDT_Mix HHDT	HHDT
Building Construction		47.00	18.00	- - - - - - - - - - - - - - - - - - -	16.80	6.60	20.00 LD_	20.00 LD_Mix	HDT_Mix HHDT	HHDT
Paving		15.00	00:00		16.80	09.9	20.00 LD_Mix	_D_Mix	HDT_Mix HHDT	HHDT
Architectural Coating	oating	00.6	00:00	. ·	16.80	09:9	20.00 LD_Mix		HDT_Mix HHDT	HHDT

3.1 Mitigation Measures Construction

Water Exposed Area

Reduce Vehicle Speed on Unpaved Roads

3.2 Demolition - 2023

Unmitigated Construction On-Site

CO2e		0.0000	0.000
N20		0.0000	0.0000
CH4	/yr	0.0000	0.0000
Total CO2	MT/yr	0.0000	0.0000
NBio- CO2		0.0000	0.0000
Bio- CO2 NBio- CO2 Total CO2		0.000.0	0.0000
PM2.5 Total		0.0000 0.0000 0.0000 0.0000 0.0000 0.0000 0.0000 0.0000 0.0000 0.0000	0.000
Exhaust PM2.5		0.0000	0.0000
Fugitive PM2.5		0.0000	0.0000
PM10 Total		0.0000	0.0000
Exhaust PM10	s/yr	0.0000	0.0000
Fugitive PM10	tons/yr	0.0000	0000'0
8O5		0.0000	0.000.0
00		0.0000	0.000
×ON		0.0000 0.0000 0.0000 0.0000	0.0000 0.0000 0.0000
ROG		0.0000	0.0000
	Category	Off-Road	Total

Date: 3/14/2022 9:34 AM Page 9 of 33 CalEEMod Version: CalEEMod.2020.4.0

Litt Road RV Storage - Sutter County, Annual

EMFAC Off-Model Adjustment Factors for Gasoline Light Duty Vehicle to Account for the SAFE Vehicle Rule Not Applied

3.2 Demolition - 2023

Unmitigated Construction Off-Site

	ROG	×ON	00	SO2	Fugitive PM10	Exhaust PM10	PM10 Total	Fugitive PM2.5	Exhaust PM2.5	PM2.5 Total	Bio- CO2	Bio- CO2 NBio- CO2 Total CO2	Total CO2	CH4	N20	CO2e
Category					tons/yr	s/yr							MT/yr	'yr		
Hauling	0.0000 0.0000 0.0000 0.0000	0.0000	0.0000	0.000.0	0.0000	0.0000 0.0000 0.0000 0.0000	0.0000	0.0000	0.0000	0.000	0.000.0	0.0000 0.0000 0.0000 0.0000 0.0000	0.000.0	0.000.0		0.0000
:	0.0000 0.0000	0.0000	0.0000	0.0000	0.0000	0.000	0.0000	0.0000	0.0000	0.0000	0.000.0	0.0000	0.0000	0.0000	0.0000	0.0000
Worker	0.0000 0.0000 0.0000 0.0000	0.0000	0.0000	0.0000	0.000.0	0.0000	0.0000	0.0000	0.0000	0.0000	0.000.0	0.0000 0.0000	0.0000	0.0000	0.0000	0.0000
Total	0.0000	0.0000 0.0000	0.0000	0.0000	0.0000	0.0000	0.0000	0.0000	0.0000	0.000	0.0000	0.0000	0.0000	0.0000	0.0000	0.000

Mitigated Construction On-Site

Date: 3/14/2022 9:34 AM Page 10 of 33 CalEEMod Version: CalEEMod.2020.4.0

Litt Road RV Storage - Sutter County, Annual

EMFAC Off-Model Adjustment Factors for Gasoline Light Duty Vehicle to Account for the SAFE Vehicle Rule Not Applied

3.2 Demolition - 2023

Mitigated Construction Off-Site

C02e		0.0000	0.0000	0.0000	0.000
N2O		0.0000 0.0000 0.0000 0.0000 0.0000	0.0000	0.0000	0.0000
CH4	/yr	0.000.0	0.0000	0.0000	0.000
Total CO2	MT/yr	0.000.0	0.0000	0.0000	0.0000
Bio- CO2 NBio- CO2 Total CO2		0.0000	0.0000	0.0000	0.0000
Bio- CO2		0.000.0	0.000.0	0.000.0	0.000
PM2.5 Total		0.0000	0.0000	0.0000	0.0000
Exhaust PM2.5		0.0000	0.0000	0.0000	0.0000
Fugitive PM2.5		0.0000	0.0000	0.0000	0.0000
PM10 Total		0.0000	0.0000	0.0000	0.0000
Exhaust PM10	tons/yr	0.000.0	0.000.0	0.000.0	0.0000
Fugitive PM10	ton	0.0000	0.0000	0.0000	0.0000
SO2		0.0000	0.0000	0.0000	0.0000
00		0.0000	0.0000	0.0000	0.0000
NOx		0.0000	0.0000	0.0000 0.0000	0.0000
ROG		0.0000	0.0000 0.0000 0.0000 0.0000	0.0000	0.0000
	Category	Hauling 0.0000 0.0000 0.0000 0.0000 0.0000 0.0000 0.0000 0.0000 0.0000 0.0000	! !	Worker	Total

3.3 Site Preparation - 2023
Unmitigated Construction On-Site

CO2e			0.0000	3.2578	3.2578			
NZO		MT/yr	0.0000	0.0000	0.0000			
CH4			′yr	yr	yr	0.000.0	1.0500e- 003	
Total CO2			0.0000	3.2317	3.2317 1.0500e- 003			
Bio- CO2 NBio- CO2 Total CO2			0.000.0	3.2317	3.2317			
Bio- CO2			0.0000 0.0000 0.0000 0.0000 0.0000	0000	0000			
PM2.5	ו טומו			7.5000e- 004	1.0100e- 0.			
Exhaust	C.2IVI 7		0.0000	7.5000e- 7.5000e- 004 004)e- 7.5000e- 004			
Fugitive	L IVIZ.3	tons/yr	2.6000e- 004		2.6000e- 004			
PM10			0.0000 2.3900e- 2.6000e- 0.0000 2.6000e- 0.000 004 004 004	8.1000e- 004	3.2000e- 2.6000e- 003 004			
Exhaust	O IMIO			s/yr	0.000.0	8.1000e- 8.1000e- 004 004	8.1000e- 004	
Fugitive			ф		2.3900e- 003			
802					4.0000e- 005	4.0000e- 005		
8				0.0147	0.0147			
×ON				1.9500e- 0.0214 0.0147 4.0000e- 003 005	1.9500e- 0.0214 0.0147 4.0000e- 2.3900e- 003			
ROG				1.9500e- 003	1.9500e- 003			
		Category	Fugitive Dust	Off-Road	Total			

Date: 3/14/2022 9:34 AM Page 11 of 33 CalEEMod Version: CalEEMod.2020.4.0

Litt Road RV Storage - Sutter County, Annual

EMFAC Off-Model Adjustment Factors for Gasoline Light Duty Vehicle to Account for the SAFE Vehicle Rule Not Applied

3.3 Site Preparation - 2023

Unmitigated Construction Off-Site

					_
C02e		0.0000	0.0000	0.1137	0.1137
NZO		0.0000	0.0000	0.0000	0.0000
CH4	'yr	0.000.0	0.000.0	0.000.0	0.0000
Total CO2	MT/yr	0.000.0	0.0000	0.1127	0.1127
Bio- CO2 NBio- CO2 Total CO2		0.000.0 0.000.0 0.000.0 0.000.0	0.0000	0.1127	0.1127
Bio- CO2		0.000.0	0.000.	0.000.	0.0000
PM2.5 Total		0.0000	0.0000	4.0000e- 005	4.0000e- 005
Exhaust PM2.5			0.0000	0.0000	0.0000
Fugitive PM2.5		0.0000	0.0000	4.0000e- 005	4.0000e- 005
PM10 Total		0.0000	0.0000	1.5000e- 004	1.5000e- 004
Exhaust PM10	s/yr	0.000.0	0.000.0	0.000.0	0.000.0
Fugitive PM10	tons/yr	0.0000	0.0000	0.0000 1.5000e- 004	0.0000 1.5000e- 004
SO2		0.000.0	0.000	0.000	0.0000
00		0.0000	0.0000 0.0000	4.2000e- 004	5.0000e- 3.0000e- 4.2000e- 005 005 004
×ON		0.0000	0.0000	3.0000e- 005	3.0000e- 005
ROG		0.000.0	0.000.0	5.0000e- 3.0000e- 4.2000e- 005 005 004	5.0000e- 005
	Category	Hauling 0.0000 0.0000 0.0000 0.0000 0.0000 0.0000 0.0000 0.0000	Vendor	Worker	Total

Mitigated Construction On-Site

C02e		0.0000	3.2578	3.2578	
N20		0.0000	0.0000	0.0000	
CH4	MT/yr	0.000.0	1.0500e- 003	1.0500e- 0.	
Total CO2		0.000.0	3.2317 1.0500e- 0.0000 003	3.2317	
Bio- CO2 NBio- CO2 Total CO2		0.0000 0.0000	3.2317	3.2317	
Bio- CO2		0000.	0.0000	0.000.0	
PM2.5 Total		1.2000e- 004	7.5000e- C	8.7000e- 004	
Exhaust PM2.5		0.0000	7.5000e- 004	7.5000e- 004	
Fugitive PM2.5	tons/yr		1.2000e- 004		2000e- 004
PM10 Total		0.0000 1.0700e- 1.2000e- 003 004	8.1000e- 004	1.8800e- 1.7 003	
Exhaust PM10		0.000.0	8.1000e- 8.1000e- 004 004	8.1000e- 004	
Fugitive PM10		1.0700e- 003		4	
SO2			7 4.0000e- 005	0.0147 4.0000e- 1.0700 005 003	
00			0.0147	0.0147	
XON					
ROG			1.9500e- 003	1.9500e- 003	
	Category	Fugitive Dust	Off-Road	Total	

Date: 3/14/2022 9:34 AM Page 12 of 33 CalEEMod Version: CalEEMod.2020.4.0

Litt Road RV Storage - Sutter County, Annual

EMFAC Off-Model Adjustment Factors for Gasoline Light Duty Vehicle to Account for the SAFE Vehicle Rule Not Applied

3.3 Site Preparation - 2023

Mitigated Construction Off-Site

C02e		0.0000	0.0000	0.1137	0.1137
N20		0.0000	0.0000	0.0000	0.0000
CH4	yr	0.000.0	0.000.0	0.000.0	0.000
Total CO2	MT/yr	0.000.0	0.0000	0.1127	0.1127
Bio- CO2 NBio- CO2 Total CO2		0.0000 0.0000 0.0000 0.0000 0.0000	0.0000	0.1127	0.1127
Bio- CO2		0.000.0	0.000.0	0.000.0	0.0000
PM2.5 Total			0.000	4.0000e- 005	4.0000e- 005
Exhaust PM2.5		0.0000 0.0000 0.0000 0.0000	0.0000	0.0000	0.0000
Fugitive PM2.5		0.0000	0.0000	1.5000e- 4.0000e- 004 005	4.0000e- 005
PM10 Total		0.0000	0.0000	1.5000e- 004	1.5000e- 4.0
Exhaust PM10	s/yr	0.000.0	0.000.0	0.0000	0.0000
Fugitive PM10	tons/yr	0.0000		1.5000e- 004	0.0000 1.5000e- 004
SO2		0.0000	0.0000	0.0000	0.000
00		0.000.0	0.0000	4.2000e- 004	4.2000e- 004
×ON		0.0000	0.0000	3.0000e- 005	5.0000e- 3.0000e- 4.2000e- 005 004
ROG		0.000.0	0.0000 0.0000 0.0000 0.0000	5.0000e- 3.0000e- 4.2000e- 0.0000 1.5000e- 005 005 004 004	5.0000e- 005
	Category	Hauling 0.0000 0.0000 0.0000 0.0000	Vendor	Worker	Total

3.4 Grading - 2023

Unmitigated Construction On-Site

C02e		0.0000	5.4751	5.4751						
N2O		0.0000	0.0000	0.0000						
CH4	yr	yr	MT/yr	′yr	yr	/yr	yr	0.000.0	1.7600e- 0. 003	1.7600e- 003
Total CO2	MT	0.000.0	5.4312	5.4312 1.7600e- 003						
Bio- CO2 NBio- CO2 Total CO2			5.4312	5.4312						
Bio- CO2		0.000.0	0.000.0	0.000						
PM2.5 Total		3.8000e- 004	- 1.6700e- 003	2.0500e- 0 003						
Exhaust PM2.5		0.0000	.6700e- 003	6700e- 003						
Fugitive PM2.5	tons/yr	3.8000e- 004		3.8000e- 004						
PM10 Total			3.4100e- 003	.810	5.2200e- 003					
Exhaust PM10		3.4100e- 0.0000 3.4100e- 3.8000e- 003 004	1.8100e- 1 003	1.8100e- 5.2200e- 003 003						
Fugitive PM10		3.4100e- 003		3.4100e- 003						
805			6.0000e- 005	0.0261 6.0000e- 3.4100e- 005 003						
00					0.0261 6.0000e- 005	0.0261				
×ON			0.0434	0.0434						
ROG			4.0000e- 0.0434 003	4.0000e- 0.0434 003						
	Category	#	Off-Road	Total						

Date: 3/14/2022 9:34 AM Page 13 of 33 CalEEMod Version: CalEEMod.2020.4.0

Litt Road RV Storage - Sutter County, Annual

EMFAC Off-Model Adjustment Factors for Gasoline Light Duty Vehicle to Account for the SAFE Vehicle Rule Not Applied

3.4 Grading - 2023

Unmitigated Construction Off-Site

CO2e		6.0377	0.000.0	0.2842	6.3220
NZO		9.1000e- 004	0.0000	1.0000e- C 005	9.2000e- 004
CH4	/yr	1.0000e- 005	0.0000	1.0000e- 005	2.0000e- 9.3 005
Total CO2	MT/yr	5.7674	0.0000	0.2818	6.0492
Bio- CO2 NBio- CO2 Total CO2		0.0000 5.7674 5.7674 1.0000e- 9.1000e- 004	0.0000 0.0000	0.2818	6.0492
Bio- CO2		0.000.0	0.000.0	.0000	0.000.0
PM2.5 Total		5.9000e- 004	0.0000	1.0000e- 004	6.9000e- 004
Exhaust PM2.5		1.2000e- 004	0.0000	.0000	1.2000e- 6. 004
Fugitive PM2.5		4.8000e- 004	0.0000	1.0000e- 0 004	5.8000e- 004
PM10 Total		1.8500e- 003	0.000.0	3.7000e- 004	2.2200e- 003
Exhaust PM10	s/yr	1.2000e- 004	0.000.0	0.0000	1.2000e- 004
Fugitive PM10	tons/yr	1.7300e- 003	0.0000	- 0.0000 3.7000e- 004	2.1000e- 003
S02		6.0000e- 005	0.0000	0.0000	6.0000e- 005
00		2.9500e- 003	0.0000	1.0400e- 003	3.5000e- 0.0129 3.9900e- 6.0000e- 2.1000e- 0.003 004
NOx		0.0128	0.0000	8.0000e- 005	0.0129
ROG		2.4000e- 0.0128 2.9500e- 6.0000e- 1.7300e- 1.2000e- 1.8500e- 4.8000e- 1.2000e- 5.9000e- 0.004 004 004 004 004	0.000.0	1.1000e- 8.0000e- 1.0400e- 004 005 003	3.5000e- 004
	Category		Vendor	Worker	Total

Mitigated Construction On-Site

e.		00		72
CO2e		0.0000	5.4751	5.4751
N20		0.0000	0.0000	0.000.0
CH4	MT/yr	0.0000	1.7600e- 003	1.7600e- 003
Total CO2	M	0.0000	5.4312	5.4312
Bio- CO2 NBio- CO2 Total CO2		0.0000 0.0000	5.4312	5.4312
Bio- CO2		0.000.0	0.000.0	0000'0
PM2.5 Total		1.7000e- 004	1.6700e- 003	1.8400e- 003
Exhaust PM2.5		0.0000	1.6700e- ′ 003	1.6700e- 003
Fugitive PM2.5		1.5400e- 0.0000 1.5400e- 1.7000e- 003 004		'000e- 004
PM10 Total		1.5400e- 003	1.8100e- 003	3.3500e- 1.7 003
Exhaust PM10	tons/yr	0.000.0	1.8100e- 1. 003	1.8100e- 003
Fugitive PM10	ton	1.5400e- 003		1.5400e- 003
SO2			6.0000e- 005	6.0000e- 1.5400e- 005 003
00			0.0261 6.0000e- 005	0.0261
NOX				
ROG			4.0000e- 003	4.0000e- 003
	Category	+=	Off-Road	Total

Date: 3/14/2022 9:34 AM Page 14 of 33 CalEEMod Version: CalEEMod.2020.4.0

Litt Road RV Storage - Sutter County, Annual

EMFAC Off-Model Adjustment Factors for Gasoline Light Duty Vehicle to Account for the SAFE Vehicle Rule Not Applied

Mitigated Construction Off-Site 3.4 Grading - 2023

0.0000 0.2842 6.3220 6.0377 CO2e 1.0000e- • 9.1000e-004 0.0000 9.2000e-004 N20 1.0000e-005 2.0000e-005 1.0000e-005 0.0000 CH4 MT/yr Total CO2 5.7674 0.0000 0.2818 6.0492 NBio-CO2 0.0000 6.0492 5.7674 0.2818 Bio- CO2 0.0000 0.0000 0.0000 0.0000 1.0000e-004 5.9000e-004 6.9000e-004 0.000.0 PM2.5 Total 1.2000e-004 1.2000e-004 0.0000 0.0000 Exhaust PM2.5 1.0000e-004 5.8000e-004 4.8000e-004 0.0000 Fugitive PM2.5 3.7000e-004 2.2200e-003 1.8500e-003 0.0000 PM10 Total 1.2000e-004 1.2000e-004 0.0000 0.0000 Exhaust PM10 3.7000e- 1 1.7300e-003 2.1000e-003 0.0000 Fugitive PM10 6.0000e-005 6.0000e-005 0.0000 0.0000 **S**02 1.0400e-003 3.9900e-003 2.9500e-003 0.0000 ၀ 8.0000e-005 0.0000 0.0129 0.0128 Š 1.1000e-004 2.4000e-004 3.5000e-004 0.0000 ROG Category Hauling Vendor Worker Total

3.5 Building Construction - 2023 **Unmitigated Construction On-Site**

CH4	/yr	0.0326	0.0326
Total CO2	MT/yr	172.3927	
Bio- CO2 NBio- CO2 Total CO2		0.0000 172.3927 172.3927 0.0326	0.0000 172.3927 172.3927
Bio- CO2		0.000.0	0.000.0
PM2.5 Total		0.0488 0.0488	0.0488
Exhaust PM2.5		0.0488	0.0488
Fugitive PM2.5			
PM10 Total		0.0509	6050'0
Exhaust PM10	tons/yr	0.0509 0.0509	6050.0
Fugitive PM10	ton		
SO2		798 2.0800e- 003	2.0800e- 003
00		1.1798	1.1798
×ON		1.1308	0.1422 1.1308
ROG		0.1422	0.1422
	Category	Off-Road 0.1422 1.1308 1.1	Total

173.2078

0.0000

CO2e

N20

173.2078

0.0000

Date: 3/14/2022 9:34 AM Page 15 of 33 CalEEMod Version: CalEEMod.2020.4.0

Litt Road RV Storage - Sutter County, Annual

EMFAC Off-Model Adjustment Factors for Gasoline Light Duty Vehicle to Account for the SAFE Vehicle Rule Not Applied

3.5 Building Construction - 2023
Unmitigated Construction Off-Site

CO2e		0.0000	27.4149	36.9589	64.3738
N20		0.000.0	4.0000e- 2 003	9.8000e- 004	4.9800e- 003
CH4	/yr	0.0000 0.0000 0.0000 0.0000	8.0000e- 4.0	8.8000e- 004	53 9.6000e- 004
Total CO2	MT/yr	0.0000	26.2203	36.64	62.8653
Bio- CO2 NBio- CO2 Total CO2		0.0000	26.2203	36.6449	62.8653
Bio- CO2		0.000.0	0.0000	0.000.0	0.0000
PM2.5 Total		0.0000	2.9400e- 003	0.0130	0.0159
Exhaust PM2.5		0000	7000e- 004	2.0000e- 004	5.7000e- 004
Fugitive PM2.5		0.0000	5700e- 003	0.0128	0.0153
PM10 Total		0.0000	.2800e- 003	0.0482	0.0575
Exhaust PM10	tons/yr	0.0000	.9000e- 004	2.2000e- 004	6.1000e- 0 004
Fugitive PM10	tons		900e- 303	0480	0.0569
SO2		0.000.0	2.7000e- 004	57 4.0000e- 0. 004	0.0739 0.1567 6.7000e-
00		0.0000	0.020	0.0110 0.1357	0.1567
NOX		0.0000	929	0.0110	0.0739
ROG		0.0000 0.0000 0.0000 0.0000	1.6900e- 0.0 003	0.0148	0.0165
	Category	Hauling	:	Worker	Total

Mitigated Construction On-Site

CO2e		173.2076	173.2076
N20		0.0000	0.0000
CH4	/yr	0.0326	0.0326
Total CO2	MT/yr	172.3925	172.3925
NBio- CO2		172.3925	0.0000 172.3925 172.3925
Bio- CO2 NBio- CO2 Total CO2		0.000.0	0.0000
PM2.5 Total		0.0488 0.0488 0.0000 172.3925 172.3925 0.0326 0.0000 173.2076	0.0488
Exhaust PM2.5		0.0488	0.0488
Fugitive PM2.5		•	
PM10 Total		0.0509	0.0509
Exhaust PM10	s/yr	0.0509	0.0509
Fugitive PM10	tons/yr		
S02		1.1798 2.0800e- 003	1.1798 2.0800e- 003
00		1.1798	1.1798
×ON			
ROG		0.1422	0.1422
	Category	Off-Road	Total

Date: 3/14/2022 9:34 AM Page 16 of 33 CalEEMod Version: CalEEMod.2020.4.0

Litt Road RV Storage - Sutter County, Annual

EMFAC Off-Model Adjustment Factors for Gasoline Light Duty Vehicle to Account for the SAFE Vehicle Rule Not Applied

3.5 Building Construction - 2023

Mitigated Construction Off-Site

	ROG	×ON	8	805	Fugitive PM10	Exhaust PM10	PM10 Total	Fugitive PM2.5	Exhaust PM2.5	PM2.5 Total	Bio- CO2	Bio- CO2 NBio- CO2 Total CO2	Total CO2	CH4	N20	CO2e
Category					tons/yr	s/yr							MT/yr	'yr		
Hauling	0.0000 0.0000 0.0000 0.0000	0.0000	0.0000	0.000.0	0.0000	0.000.0	0.0000	0.0000	0.0000	0.0000	0.000.0	0.000 0.0000 0.0000	0.000.0	0.0000	0.000.0	0.0000
Vendor	1.6900e- 003	0.0629	0.0209	0.0209 2.7000e- 004	8.8900e- 003	3.9000	le- 9.2800e- 003	2.5700e- 003	7000e- 004	2.9400e- 003	0.000.0	26.2203	26.2203	3 8.0000e- 005	4.0000e- 2 003	27.4149
Worker	0.0148	0.0110	0.1357	0.0148 0.0110 0.1357 4.0000e- 004	0.0480	2.2000e- 004	0.0482	0.0128	3 2.0000e- 004	0.0130	0.000.0	36.6449	36.6449	8.8000e- 004	9.8000e- 004	36.9589
Total	0.0165	0.0739	0.1567	0.1567 6.7000e-	0.0569	6.1000e- 004	0.0575	0.0153	5.7000e- 004	0.0159	0.0000	62.8653	62.8653	9.6000e- 004	4.9800e- 003	64.3738

3.5 Building Construction - 2024

Unmitigated Construction On-Site

C02e		56.3439	56.3439
N20		0.000.0	0.0000
CH4	/yr	0.0105	0.0105
Total CO2	MT/yr	56.0828	56.0828
Bio- CO2 NBio- CO2 Total CO2		56.0828	56.0828
Bio- CO2		0.000.0	0.000.0
PM2.5 Total		0.0139 0.0000 56.0828 56.0828 0.0105 0.0000 56.3439	0.0139
Exhaust PM2.5		0.0139	0.0139
Fugitive PM2.5			
PM10 Total		0.0145	0.0145
Exhaust PM10	tons/yr	0.0145 0.0145	0.0145
Fugitive PM10			
S02		6.8000e- 004	6.8000e- 004
00		0.3807	0.3807
NOx		0.3462	0.3462 0.3807 6.8000e-
ROG		0.0431 0.3462 0.3807 6.8000e-	0.0431
	Category	Off-Road	Total

Date: 3/14/2022 9:34 AM Page 17 of 33 CalEEMod Version: CalEEMod.2020.4.0

Litt Road RV Storage - Sutter County, Annual

EMFAC Off-Model Adjustment Factors for Gasoline Light Duty Vehicle to Account for the SAFE Vehicle Rule Not Applied

3.5 Building Construction - 2024
Unmitigated Construction Off-Site

			:		_
CO2e		0.0000	8.7711	11.6189	20.3900
N2O		0.0000	1.2800e- 003	2.9000e- 004	1.5700e- 20 003
CH4	MT/yr	0.0000	2.0000e- 005	2.6000e- 004	2.8000e- 004
Total CO2	M	0.0000	8.3890	11.5249	19.9139
Bio- CO2 NBio- CO2 Total CO2		0.0000 0.0000 0.0000	8.3890	11.5249	19.9139
Bio- CO2		0.000.0	0.0000	0.000.0	0.0000
PM2.5 Total		0.0000	9.6000e- 004	4.2200e- 003	5.1800e- 003
Exhaust PM2.5		0.0000 0.0000	2000e- 004	- 6.0000e- 4 005	3000e- 004
Fugitive PM2.5		0.0000	8.4000e- 004	4.1500e- 003	4.9900e- 1.8 003
PM10 Total		0.0000 0.0000	.0200e- 003	0.0157	0.0187
Exhaust PM10	tons/yr	0.000	004	7.0000e- 005	2.0000e- 004
Fugitive PM10	ton	0.000.0	300e- 103	156	0.0185
S02		0.000.0	6.6700e- 9.0000e- 003 005	e- 0.0407 1.3000e- 0.0	0.0474 2.2000e-
00		0.0000	6.6700e- 003	0.0407	0.0474
×ON		0.0000	0.020	3.1500e- 003	0.0236
ROG		0.0000 0.0000 0.0000 0.0000	5.4000e- 004	4.4800e- 3.1500e- 003 003	5.0200e- 003
	Category	Hauling	• • • • • :	Worker	Total

Mitigated Construction On-Site

CO2e		3438	56.3438
ŏ		. 56.	
N20		0.0000	0.0000
CH4	'yr	0.0105	0.0105
Total CO2	MT/yr	56.0827	56.0827
NBio- CO2		56.0827	56.0827
Bio- CO2 NBio- CO2 Total CO2		0.0000 56.0827 56.0827 0.0105 0.0000 56.3438	0.0000
PM2.5 Total		0.0139 0.0139	0.0139
Exhaust PM2.5		0.0139	0.0139
Fugitive PM2.5			
PM10 Total		0.0145	0.0145
Exhaust PM10	s/yr	0.0145	0.0145
Fugitive PM10	tons/yr		
SO2		6.8000e- 004	0.3807 6.8000e- 004
CO		0.3807 6.8000e- 004	0.3807
×ON			
ROG		0.0431	0.0431
	Category	Off-Road	Total

Date: 3/14/2022 9:34 AM Page 18 of 33 CalEEMod Version: CalEEMod.2020.4.0

Litt Road RV Storage - Sutter County, Annual

EMFAC Off-Model Adjustment Factors for Gasoline Light Duty Vehicle to Account for the SAFE Vehicle Rule Not Applied

3.5 Building Construction - 2024

Mitigated Construction Off-Site

CO2e		0.0000	8.7711	11.6189	20.3900
NZO		0000	1.2800e- 003	2.9000e- 004	1.5700e- 003
CH4	/yr		2.0000e- 1 005	2.6000e- 004	2.8000e- 004
Total CO2	MT/yr	0.0000	8.3890	11.5249	19.9139
Bio- CO2 NBio- CO2 Total CO2		0.0000 0.0000 0.0000	8.3890	11.5249 11.5249 2.6000e- 004	19.9139
Bio- CO2		0.000.0	0.000.0	0.000.0	0.0000
PM2.5 Total		0.0000	9.6000e- 004	4.2200e- 003	5.1800e- 003
Exhaust PM2.5		0.0000 0.0000	le- 1.2000e- 004	e- 6.0000e- 005	- 1.8000e- 004
Fugitive PM2.5		0.000	400 400	7 4.1500e- 003	4.9900e- 003
PM10 Total		0.0000	0200 003	0.0157	0.0187
Exhaust PM10	tons/yr	0.000.0	00e-	7.0000e- 005	2.0000e- 004
Fugitive PM10	ton	0.0000	2.8900e- 003	0.0156	0.0185
805		0.0000	.05 6.6700e- 9.0000e- 2.8900e- 1.30 003 005 003 00	1.3000e- 004	2.2000e- 004
00		0.0000	6.6700e- 003	0.0407	0.0474
NOx		0.	.02	4.4800e- 3.1500e- 003 003	0.0236
ROG		0.0000	5.4000e- 0 004	4.4800e- 003	5.0200e- 003
	Category	Hauling	Vendor	Worker	Total

3.6 Paving - 2024

Unmitigated Construction On-Site

			:	
CO2e		3.9094	0.0000	3.9094
NZO		0.0000	0.0000	0.0000
CH4	/yr	1.2300e- 003	0.0000	7 1.2300e- 003
Total CO2	MT/yr	3.8787	0.0000	3.8787
Bio- CO2 NBio- CO2 Total CO2		3.8787	0.0000	3.8787
Bio- CO2		0.000.0	0.000.0	0.000.0
PM2.5 Total		9.1000e- 004	0.0000	9.1000e- 004
Exhaust PM2.5		9.1000e- 9.1000e- 004 004	0.0000	9.1000e- 004
Fugitive PM2.5				
PM10 Total		9.9000e- 004	0.0000	9.9000e- 004
Exhaust PM10	tons/yr	9.9000e- 004	0.000.0	9.9000e- 004
Fugitive PM10	ton			
S02		4.0000e- 005		4.0000e- 005
00		0.0293		0.0293
NOx		2.1100e- 0.0203 0.0293 4.0000e- 003 0.0203 0.0293 0.005		2.1100e- 0.0203 (
ROG		2.1100e- 003	0.0000	2.1100e- 003
	Category		Paving	Total

Date: 3/14/2022 9:34 AM Page 19 of 33 CalEEMod Version: CalEEMod.2020.4.0

Litt Road RV Storage - Sutter County, Annual

EMFAC Off-Model Adjustment Factors for Gasoline Light Duty Vehicle to Account for the SAFE Vehicle Rule Not Applied

3.6 Paving - 2024

Unmitigated Construction Off-Site

CO2e		0.0000	0.0000	0.3434	0.3434
N2O		0.0000	0.0000	1.0000e- 0 005	1.0000e- 005
CH4	/yr	0.000.0	0.0000	1.0000e- 005	1.0000e- 005
Total CO2	MT/yr	0.0000	0.0000	0.3406	0.3406
Bio- CO2 NBio- CO2 Total CO2		0.0000 0.0000 0.0000 0.0000	0.0000	0.0000 0.3406	0.3406
Bio- CO2		0.000.0	0.000.0	0.000.0	0.000.0
PM2.5 Total		0.0000	0.0000	1.2000e- (004	1.2000e- 004
Exhaust PM2.5		0.0000	0000	0000	0000'
Fugitive PM2.5		0.0000	0.0000	e- 1.2000e- 0. 004	1.2000e- 0 004
PM10 Total		0.000.0	0.0000	4.6000e- 004	4.6000e- 004
Exhaust PM10	s/yr	0.000.0	0.0000	0.0000	0.0000
Fugitive PM10	tons/yr	0.0000	0.0000	0.0000 4.6000e- 004	4.6000e- 004
S02		0.000.0	0.0000	0.000	0.000
00		0.0000	0.0000	1.3000e- 9.0000e- 1.2000e- 004 005 003	1.2000e- 003
×ON		0.0000	0.000 0.0000	9.0000e- 005	1.3000e- 004 005
ROG		0.0000	0.0000	1.3000e- 004	1.3000e- 004
	Category	Hauling 0.0000 0.0000 0.0000 0.0000 0.0000 0.0000 0.0000 0.0000 0.0000	Vendor	Worker	Total

Mitigated Construction On-Site

C02e		3.9094	0.0000	3.9094
N2O			0.0000	0.0000
CH4	yr		0.000.0	1.2300e- 0.
Total CO2	MT/yr	3.8787	0.0000	3.8787
Bio- CO2 NBio- CO2 Total CO2		0.0000 3.8787	0.0000 0.0000	3.8787
Bio- CO2		0.000.0	0.0000	0.000.0
PM2.5 Total		9.1000e- 004	0.0000	9.1000e- 004
Exhaust PM2.5		9.1000e- 9.1000e- 004 004	0.000	9.1000e- 9 004
Fugitive PM2.5				
PM10 Total		9.9000e- 004	0.0000	9.9000e- 004
Exhaust PM10	tons/yr		0.0000	9.9000e- 004
Fugitive PM10	ton			
S02		0.0293 4.0000e- 005		4.0000e- 005
00		0.0293		0.0293
XON				
ROG		2.1100e- 003	0.0000	2.1100e- 003
	Category		Paving	Total

Date: 3/14/2022 9:34 AM Page 20 of 33 CalEEMod Version: CalEEMod.2020.4.0

Litt Road RV Storage - Sutter County, Annual

EMFAC Off-Model Adjustment Factors for Gasoline Light Duty Vehicle to Account for the SAFE Vehicle Rule Not Applied

3.6 Paving - 2024
Mitigated Construction Off-Site

			,		
CO2e		0.0000	0.0000	0.3434	0.3434
N2O		0.0000	0.0000	1.0000e- 005	1.0000e- 005
CH4	MT/yr	0.000.0	0.000.0	1.0000e- 1.0000e- 005 005	1.0000e- 005
Total CO2	IM	0.0000	0.0000	0.3406	0.3406
Bio- CO2 NBio- CO2 Total CO2		0.0000	0.0000	0.3406	0.3406
Bio- CO2		0.0000 0.0000 0.0000 0.0000 0.0000	0.000.0	0.000.0	0.000.0
PM2.5 Total			0.0000	1.2000e- 004	1.2000e- 004
Exhaust PM2.5	tons/yr	0.0000	0000	0000	0.0000
Fugitive PM2.5		0.0000	0.0000	1.2000e- 0 004	1.2000e- 004
PM10 Total		0.0000 0.0000 0.0000 0.0000	0.0000	4.6000e- 004	4.6000e- 004
Exhaust PM10		0.000.0	0.000.0	0000.	0.0000
Fugitive PM10		0.0000	0.0000	0.0000 4.6000e- C	4.6000e- 004
SO2		0.000.0	0.0000	0.000.0	0.000
00		0.0000	0.0000	1.3000e- 9.0000e- 1.2000e- 004 005 003	9.0000e- 1.2000e- 005 003
XON		0.0000	0.0000	9.0000e- 005	9.0000e- 005
ROG		0.0000 0.0000 0.0000 0.0000	0.0000 0.0000 0.0000	1.3000e- 004	1.3000e- 004
	Category	Hauling	• • • • • •	Worker	Total

3.7 Architectural Coating - 2024 Unmitigated Construction On-Site

			:	
CO2e		0.0000	0.6392	0.6392
N20			0.0000	0.0000
CH4	'yr	0.000 0.0000	4.0000e- 005	4.0000e- 005
Total CO2	MT/yr		0.6383	0.6383
Bio- CO2 NBio- CO2 Total CO2		0.000.0	0.6383	0.6383
Bio- CO2			0.0000	0.000.0
PM2.5 Total		0.0000	.5000e- 004	1.5000e- 004
Exhaust PM2.5		0.0000	1.5000e- 1 004	1.5000e- 004
Fugitive PM2.5	s/yr			
PM10 Total		0.0000	- 1.5000e- 004	1.5000e- 004
Exhaust PM10		0.000.0	1.5000e- 004	1.5000e- 004
Fugitive PM10	tons/yr			
S02			1.0000e- 005	1.0000e- 005
00			4.5300e- 003	4.5300e- 003
×ON			4.5000e- 3.0500e- 4.5300e- 1.0000e- 004 003 003 005	0.2597 3.0500e- 4.5300e- 003 003
ROG		0.2592	4.5000e- 004	0.2597
	Category		Off-Road	Total

Date: 3/14/2022 9:34 AM Page 21 of 33 CalEEMod Version: CalEEMod.2020.4.0

Litt Road RV Storage - Sutter County, Annual

EMFAC Off-Model Adjustment Factors for Gasoline Light Duty Vehicle to Account for the SAFE Vehicle Rule Not Applied

3.7 Architectural Coating - 2024
Unmitigated Construction Off-Site

C02e		0.0000	0.000.0	0.2060	0.2060
N20		0.0000	0.0000	1.0000e- 005	1.0000e- 005
CH4	/yr	0.000.0	0.000.0	0.000.0	0.0000
Total CO2	MT/yr	0.000.0	0.0000	0.2043	0.2043
Bio- CO2 NBio- CO2 Total CO2		0.0000 0.0000 0.0000 0.0000	0.0000 0.0000	0.0000 0.2043	0.2043
Bio- CO2		0.000.0	0.000.0	0.000.0	0.000.0
PM2.5 Total		0.0000	0.0000	7.0000e- 005	7.0000e- 005
Exhaust PM2.5		0.0000	0.0000	0.0000	0.0000
Fugitive PM2.5	tons/yr	0.000.0	0.0000	7.0000e- 005	7.0000e- 005
PM10 Total		0.0000	0.0000	2.8000e- 004	2.8000e- 004
Exhaust PM10		0.000.0	0.000.0	0.000.0	0.0000
Fugitive PM10	ton	0.0000	0.0000	0.0000 2.8000e- 004	2.8000e- 004
S02		0.000.0	0.0000	0.000	0.000
00		0.0000	0.0000	7.2000e- 004	7.2000e- 004
XON		0.0000	0.0000 0.0000	8.0000e- 6.0000e- 7.2000e- 005 005 004	6.0000e- 005
ROG		0.0000	0.0000	8.0000e- 005	8.0000e- 005
	Category	Hauling	Vendor	Worker	Total

Mitigated Construction On-Site

CO2e		0.0000	0.6392	0.6392
N20		0.0000	0.0000	0.000
CH4	MT/yr	0.000.0	4.0000e- 005	3 4.0000e- 005
Total CO2	M	0.000.0	0.6383	0.6383
Bio- CO2 NBio- CO2 Total CO2			0.6383	0.6383
Bio- CO2			0.000.0	0.000.0
PM2.5 Total		0.0000	1.5000e- 004	1.5000e- 004
Exhaust PM2.5		0.0000	1.5000e- 1 004	1.5000e- 004
Fugitive PM2.5	tons/yr			
PM10 Total		0.0000	1.5000e- 004	1.5000e- 004
Exhaust PM10		0.000.0	1.5000e- 1.5 004	1.5000e- 1 004
Fugitive PM10				
S02			1.0000e- 005	4.5300e- 003 005
00			4.5300e- 1.0000e- 003 005	4.5300e- 003
NOX				
ROG		0.2592	4.5000e- 004	0.2597
	Category	<u>p</u>	Off-Road	Total

Page 22 of 33 CalEEMod Version: CalEEMod.2020.4.0

Litt Road RV Storage - Sutter County, Annual

Date: 3/14/2022 9:34 AM

EMFAC Off-Model Adjustment Factors for Gasoline Light Duty Vehicle to Account for the SAFE Vehicle Rule Not Applied

EMFAC Off-Model Adjustment Factors for Gasoline Light I
3.7 Architectural Coating - 2024

Mitigated Construction Off-Site

C02e		0.0000	0.000.0	0.2060	0.2060
N20		0.0000 0.0000	0.0000	1.0000e- 005	1.0000e- 005
CH4	/yr	0.0000	0.0000	0.0000	0.0000
Total CO2	MT/yr	0.0000	0.0000	0.2043	0.2043
Bio- CO2 NBio- CO2 Total CO2		0.0000	0.000	0.2043	0.2043
Bio- CO2		0.0000 0.0000 0.0000	0.000.0	0000	0.0000
PM2.5 Total		0.0000	0.000.0	7.0000e- 005	7.0000e- 005
Exhaust PM2.5			0.000.0	0.0000	0.0000
Fugitive PM2.5	tons/yr	0.0000	0.0000	7.0000e- 005	7.0000e- 005
PM10 Total		0.0000	0.0000	2.8000e- 004	2.8000e- 004
Exhaust PM10		0.000.0	0.000.0	0.0000	0.0000
Fugitive PM10		0.000.0	0.0000) 2.8000e- (004	0.0000 2.8000e- 004
S02		0.000.0	0.0000	0.0000	0.0000
00		0.0000	0.0000	7.2000e- 004	7.2000e- 004
NO×		0.0000 0.0000 0.0000 0.0000	0.0000 0.0000 0.0000 0.0000	6.0000e- 005	8.0000e- 6.0000e- 7.2000e- 005
ROG		0.000.0	0.0000	8.0000e- 6.0000e- 7.2000e- 005 005 004	8.0000e- 005
	Category	Hauling	Vendor	Worker	Total

4.0 Operational Detail - Mobile

4.1 Mitigation Measures Mobile

Page 23 of 33

Date: 3/14/2022 9:34 AM

Litt Road RV Storage - Sutter County, Annual

EMFAC Off-Model Adjustment Factors for Gasoline Light Duty Vehicle to Account for the SAFE Vehicle Rule Not Applied

	ROG	×ON	NO _x	802	Fugitive PM10	Exhaust PM10	PM10 Total	Fugitive PM2.5	Exhaust PM2.5	PM2.5 Total	Bio- CO2	Bio- CO2 NBio- CO2 Total CO2	Total CO2	CH4	NZO	CO2e
Category					tons/yr	/yr							MT/yr	'yr		
Aitigated	4.9000e- 0.0640 0.0728 6.3000e- 0. 003 004	0.0640	0.0728	6.3000e- 004	0.0300	1.4900e- 003	0.0315	8.4900e- 003	0.0300 1.4900e- 0.0315 8.4900e- 1.4200e- 9.9100e- 0.03 003		0.0000	0.0000 58.6360 58.6360 5.4000e- 2.3000e- 0.003	58.6360	5.4000e- 004	2.3000e- 003	59.3344
Unmitigated	4.9000e- 0.0640 0.0728 6.3000e- 0.0300 003 004	0.0640	0.0728	6.3000e- 004	0.0300	1.4900e- 003	0.0315	8.4900e- 003	1.4900e- 0.0315 8.4900e- 1.4200e- 9.9100e- 003 003 003	9.9100e- 003	0.0000	0.0000 58.6360 58.6360 5.4000e- 2.3000e- 004 003	58.6360	5.4000e- 004	2.3000e- 003	59.3344

4.2 Trip Summary Information

Land Use	Aver Weekday	Average Daily Trip Rate Saturday Sunday	ate Sunday	Unmitigated Annual VMT	Mitigated Annual VMT
General Office Building	2.40	2.40	2.40	9,272	9,272
Unrefrigerated Warehouse-No Rail	3.31	3.31	3.31	63,206	63,206
Total	5.71	5.71	5.71	72,479	72,479

4.3 Trip Type Information

			1
% ә	Pass-by	3	0
Trip Purpose %	Diverted		0
	Primary		100
	H-O or C-NW	6.60 6.60 59.00 0.00 41.00	50.00
Trip %	H-S or C-C	00.0	50.00
	H-W or C-W	29.00	0.00
	H-W or C-W H-S or C-C H-O or C-NW H-W or C-W H-S or C-C H-O or C-NW	09:9	100.00
Miles	H-S or C-C		
	H-W or C-W	14.70	00:00
	Land Use	General Office Building 14.70	Unrefrigerated Warehouse-No 0.00

4.4 Fleet Mix

MH	0.000000	0.500000
SBUS	0.000000 0.000000	0.000000
MCY	0.000000	0.000000
NBUS	0.00000.0	0.000000 0.000000 0.000000 0.000000 0.000000
OBUS	0.00000	0.000000
HHD	0.000000 0.000000	0.00000
MHD	0.00000.0	0.00000 0.000000
LHD2	0.00000.0	0.000000
LHD1	0.000000.0	0.000000
MDV	0.000000	0.000000
LDT2	0.00000.0	0.000000
LDT1	1.000000 0.000000 0.000000	0.500000 0.000000 0.000000
LDA	1.000000	0.500000
Land Use	General Office Building 1.000000 0.000000 0.0000000	Unrefrigerated Warehouse-No Rail

Page 24 of 33

Date: 3/14/2022 9:34 AM

Litt Road RV Storage - Sutter County, Annual

EMFAC Off-Model Adjustment Factors for Gasoline Light Duty Vehicle to Account for the SAFE Vehicle Rule Not Applied

5.0 Energy Detail

Historical Energy Use: N

5.1 Mitigation Measures Energy

C02e		214.0738	1.8800e- 214.0738 003	107.1068	107.1068
NZO		1.8800e- 214.0738 003	1.8800e- 003	1.9500e- 1 003	1.9500e- 1 003
CH4	/yr	0.0155	0.0155	2.0400e- 003	2.0400e- 003
Total CO2	MT/yr	213.1248	213.1248	106.4741	106.4741
Bio- CO2 NBio- CO2 Total CO2 CH4		0.0000 213.1248 213.1248 0.0155	0.0000 213.1248 213.1248	106.4741 106.4741 2.0400e-	106.4741 • 106.4741 • 2.0400e-
Bio- CO2		0.0000	0.0000	0.0000	0.000.0
PM2.5 Total		0.000	0.0000	7.4300e- 003	7.4300e- 003
Exhaust PM2.5		0.0000	0.0000	7.4300e- 003	7.4300e- 003
Fugitive PM2.5					
PM10 Total		0.0000	0.0000	7.4300e- 003	7.4300e- 003
Exhaust PM10	ons/yr	0.000.0 0.000.0	0.0000	i.	7.4300e- 003
Fugitive PM10	ton				
802			 	5.9000e- 004	5.9000e- 004
NOx CO				0.0822	0.0822
				0.0978	0.0978
ROG				0.0108	0.0108
	Category	Electricity Mitigated	Electricity Unmitigated	NaturalGas Mitigated	NaturalGas Unmitigated

Page 25 of 33

Date: 3/14/2022 9:34 AM

Litt Road RV Storage - Sutter County, Annual

EMFAC Off-Model Adjustment Factors for Gasoline Light Duty Vehicle to Account for the SAFE Vehicle Rule Not Applied

5.2 Energy by Land Use - NaturalGas

Unmitigated

CO2e		1.1097	105.9971	107.1068
N20		2.0000e- 005	1.9300e- 003	1.9500e- 10 003
CH4	'yr	2.0000e- 005	0 2.0200e- 1. 003	2.0400e- 003
Total CO2	MT/yr	1.1031	105.3710	106.4741
Bio- CO2 NBio- CO2 Total CO2		1.1031 1.1031 2.0000e- 2.0000e- 005 005	105.3710 105.3710	106.4741 106.4741
Bio- CO2		0.0000	0.0000	0.0000
PM2.5 Total		8.0000e- 005	7.3600e- 003	7.4400e- 003
Exhaust PM2.5		8.0000e- 005	7.3600e- 003	7.4400e- 7 003
Fugitive PM2.5				
PM10 Total		8.0000e- 8.0000e- 005 005	7.3600e- 003	7.4400e- 003
Exhaust PM10	tons/yr	8.0000e- 005	7.3600e- 003	7.4400e- 7.
Fugitive PM10	ton			
S02		1.0000e- 005	5.8000e- 004	5.9000e- 004
00		8.5000e- 004	0.0813	0.0822
XON		1.0100e- 003	0.0968	8260.0
ROG		1.1000e- 004	0.0107	0.0108
NaturalGa s Use	kBTU/yr	20672	1.97458e +006	
	Land Use	General Office 20672 i 1.1000e- 1.0100e- 8.5000e- 1.0000e- Building 004 003 004 005	Unrefrigerated Warehouse-No Rail	Total

Mitigated

Φ		26	171	890
CO2e		1.1097	105.9971	107.1068
N20		2.0000e- 005	. 1.9300e- 10 003	1.9500e- 10 003
CH4	MT/yr	2.0000e- 005	2.0200e 003	2.0400e- 003
Bio- CO2 NBio- CO2 Total CO2	M	0.0000 1.1031 1.1031 2.0000e- 2.0000e- 005	105.3710 105.3710	106.4741
NBio- CO2		1.1031	105.3710	106.4741
Bio- CO2		0.0000	0.0000	0.0000
PM2.5 Total		8.0000e- 005	7.3600e- 003	7.4400e- 003
Exhaust PM2.5		8.0000e- 005	7.3600e- 003	7.4400e- 003
Fugitive PM2.5				
PM10 Total	tons/yr	8.0000e- 005	- 7.3600e- 003	7.4400e- 003
Exhaust PM10		8.0000e- 005	7.3600e- 003	7.4400e- 7. 003
Fugitive PM10	ton			
S02		1.0000e- 005	5.8000e- 004	5.9000e- 004
00		8.5000e- 004	0.0813	0.0822
NOX		1.0100e- 003	0.0968	0.0978
ROG		1.1000e- 004	0.0107	0.0108
NaturalGa s Use	kBTU/yr	20672	d 1.97458e 0 lo +006	
	Land Use	General Office 20672 1.1000e- 1.0100e- 8.5000e- 1.0000e- Building 004 005	Unrefrigerated 1.974 Warehouse-No +00 Rail	Total

Page 26 of 33

Date: 3/14/2022 9:34 AM

Litt Road RV Storage - Sutter County, Annual

EMFAC Off-Model Adjustment Factors for Gasoline Light Duty Vehicle to Account for the SAFE Vehicle Rule Not Applied

5.3 Energy by Land Use - Electricity

Unmitigated

214.0738	1.8900e- 003	0.0155	213.1248		Total
211.1548	1.8600e- 003	0.0153	210.2187	1.02312e +006	Unrefrigerated Warehouse-No Rail
2.9191	3.0000e- 005	2.1000e- 004	2.9061	14144	General Office Building
	MT/yr	M		kWh⁄yr	Land Use
CO2e	N2O	CH4	Total CO2	Electricity Use	

Mitigated

214.0738	1.8900e- 003	0.0155	213.1248		Total
211.1548	1.8600e- 003	0.0153	210.2187	1.02312e +006	Unrefrigerated Warehouse-No Rail
2.9191	3.0000e- 005	2.1000e- 004	r (14144	General Office Building
	MT/yr	M		kWh⁄yr	Land Use
CO2e	N20	CH4	Total CO2	Electricity Use	

6.0 Area Detail

Date: 3/14/2022 9:34 AM Page 27 of 33 CalEEMod Version: CalEEMod.2020.4.0

Litt Road RV Storage - Sutter County, Annual

EMFAC Off-Model Adjustment Factors for Gasoline Light Duty Vehicle to Account for the SAFE Vehicle Rule Not Applied

6.1 Mitigation Measures Area

CO2e		.00e-	2.1300e- 003
Ö		2.13	2.13 0
N20		0.0000	0.0000
CH4	MT/yr	1.0000e- 005	1.0000e- 005
Bio- CO2 NBio- CO2 Total CO2	TM	2.0000e- 003	2.0000e- 2.0000e- 1.0000e- 003 003 005
NBio- CO2		2.0000e- 003	2.0000e- 003
Bio- CO2		0.0000	0.0000
PM2.5 Total			0.0000
Exhaust PM2.5			0.0000
Fugitive PM2.5			
PM10 Total		0.0000 0.0000	0.0000
Exhaust PM10	tons/yr	0.0000	0.0000
Fugitive PM10	ton		
SO2		0.0000	0.0000
00		1.0300e- 003	1.0300e- 003
NOX		1.0000e- 005	0.4629 1.0000e- 1.0300e- 0.0000 005 003
ROG		0.4629 1.0000e- 1.0300e- 0.0000 0.05 0.03	0.4629
	Category	Mitigated	Unmitigated

6.2 Area by SubCategory Unmitigated

				٠.	I .
CO2e		0.0000	0.0000	2.1300e- 003	2.1300e- 003
NZO		0.0000	0.000.0	0.000.0	0000
CH4	/yr	0.0000	0.0000	1.0000e- 005	1.0000e- 0 005
Total CO2	MT/yr	0.000.0	0.0000	2.0000e- 003	2.0000e- 003
Bio- CO2 NBio- CO2 Total CO2		0.0000	0.0000	2.0000e- 003	2.0000e- 003
Bio- CO2		0.0000 0.0000 0.0000 0.0000 0.0000	0.0000	0.0000	0.0000
PM2.5 Total		0.0000 0.0000	0.0000	0.0000	0.0000
Exhaust PM2.5		0.000.0	0.0000	0.000.0	0.000
Fugitive PM2.5					
PM10 Total		0.0000	0.0000	0.0000	0.0000
Exhaust PM10	tons/yr	0.0000 0.0000	0.0000	0.0000	0.0000
Fugitive PM10	ton				
SO2				0.0000	0.0000
00				1.0300e- 003	1.0300e- 003
XON				1.0000e- 005	0.4628 1.0000e- 1.0300e- 005 003
ROG		0.0259	0.4368	9.0000e- 1.0000e- 1.0300e- 005 005 003	0.4628
	SubCategory			Landscaping	Total

Page 28 of 33 CalEEMod Version: CalEEMod.2020.4.0

Litt Road RV Storage - Sutter County, Annual

Date: 3/14/2022 9:34 AM

EMFAC Off-Model Adjustment Factors for Gasoline Light Duty Vehicle to Account for the SAFE Vehicle Rule Not Applied

6.2 Area by SubCategory

Mitigated

	ROG	×ON	00	S02	Fugitive PM10	Exhaust PM10	PM10 Total	Fugitive PM2.5	Exhaust PM2.5	PM2.5 Total	Bio- CO2	Bio- CO2 NBio- CO2 Total CO2	Total CO2	CH4	N20	CO2e
					tons/yr	s/yr							MT/yr	'yr		
Architectural Coating	0.0259					0.0000 0.0000	0.0000		0.0000	0.0000 0.00000	0.0000	0.0000 0.0000 0.0000 0.0000	0.000.0	0.000.0	0.0000	0.0000
	0.4368		 		r 	0.0000	0.0000		0.0000	0.0000	0.0000	0.000	0.0000	0.0000	0.0000	0.0000
Landscaping	9.0000e- 005	9.0000e- 1.0000e- 1.0300e- 005 005 003		0.0000		0.0000	0.0000		0.0000	0.0000	0.0000	2.0000e- 003	2.0000e- 003	- 1.0000e- 0 005	0000	2.1300e- 003
	0.4628	1.0000e- 1.0300e- 005 003	1.0300e- 003	0.0000		0.0000	0.0000		0.0000	0.0000	0.0000	2.0000e- 003	2.0000e- 003	1.0000e- 0	.0000	2.1300e- 003

7.0 Water Detail

7.1 Mitigation Measures Water

Apply Water Conservation Strategy

Page 29 of 33

Date: 3/14/2022 9:34 AM

Litt Road RV Storage - Sutter County, Annual

EMFAC Off-Model Adjustment Factors for Gasoline Light Duty Vehicle to Account for the SAFE Vehicle Rule Not Applied

 Category
 MT/yr

 Mitigated
 0.7505
 0.0149
 3.6000e-3.004
 1.2282

 Unmitigated
 0.9381
 0.0186
 4.4000e-4.1.5352

7.2 Water by Land Use

Unmitigated

		_		_
CO2e		0.8306	0.7047	1.5352
N2O	MT/yr	2.2000e- 004	2.2000e- 004	4.4000e- 004
CH4	MT	9.3000e- 003	9.2900e- 003	0.0186
Indoor/Out Total CO2 door Use		0.5317	0.4064	0.9381
Indoor/Out door Use	Mgal	0.284374 / 0.174294	0.284374 / 0	
	Land Use	e S	Unrefrigerated Warehouse-No Rail	Total

Page 30 of 33

Date: 3/14/2022 9:34 AM

Litt Road RV Storage - Sutter County, Annual

EMFAC Off-Model Adjustment Factors for Gasoline Light Duty Vehicle to Account for the SAFE Vehicle Rule Not Applied

7.2 Water by Land Use

Mitigated

CO2e		0.6644	0.5637	1.2282
သ			0.5	1.2
NZO	MT/yr	1.8000e- 004	1.8000e- 004	3.6000e- 004
CH4	M	7.4400e- 003	7.4300e- 003	0.0149
Indoor/Out Total CO2 door Use		0.4254	0.3251	0.7505
Indoor/Out door Use	Mgal	0.227499 / 0.139435	0.227499 / 0	
	Land Use	General Office Building	Unrefrigerated Warehouse-No Rail	Total

8.0 Waste Detail

8.1 Mitigation Measures Waste

Institute Recycling and Composting Services

Page 31 of 33

Date: 3/14/2022 9:34 AM

Litt Road RV Storage - Sutter County, Annual

EMFAC Off-Model Adjustment Factors for Gasoline Light Duty Vehicle to Account for the SAFE Vehicle Rule Not Applied

Category/Year

CO2e		0.3747	1.4987
N2O	r	·	0.0000
CH4	MT/yr	0.1512 8.9400e- 003	0.0358
Total CO2		0.1512	0.6049
		Mitigated	Unmitigated

8.2 Waste by Land Use

Unmitigated

	Waste Disposed	Total CO2	CH4	N20	CO2e
Land Use	tons		M	MT/yr	
General Office Building	1.49	0.3025	0.0179	0.0000	0.7493
Unrefrigerated Warehouse-No Rail	1.49	0.3025	0.0179	0.0000	0.7493
Total		0.6049	0.0357	0.0000	1.4986

Page 32 of 33

Date: 3/14/2022 9:34 AM

Litt Road RV Storage - Sutter County, Annual

EMFAC Off-Model Adjustment Factors for Gasoline Light Duty Vehicle to Account for the SAFE Vehicle Rule Not Applied

8.2 Waste by Land Use

Mitigated

	Waste Disposed	Total CO2	CH4	N2O	CO2e
Land Use	tons		M	MT/yr	
General Office Building	0.3725	0.0756	4.4700e- 003	0.0000	0.1873
Unrefrigerated Warehouse-No Rail	0.3725	0.0756	4.4700e- 003	0.0000	0.1873
Total		0.1512	8.9400e- 003	0.0000	0.3747

9.0 Operational Offroad

!	Fuel Type	
	Load Factor	
:	Horse Power	
	Days/Year	
:	Hours/Day	
	Number	
	Equipment Type	

10.0 Stationary Equipment

Fire Pumps and Emergency Generators

Fuel Type	
Load Factor	
Horse Power	
Hours/Year	
Hours/Day	
Number	
Equipment Type	

Boilers

	Fuel Type	Boiler Rating	Heat Input/Year	Heat Input/Day	Number	Equipment Type
	Fuel lype	Boiler Rating	Heat Input/Year	Heat Input/Day	Number	Equipment Type

User Defined Equipment

Number	
Equipment Type	

11.0 Vegetation

CalEEMod Version: CalEEMod.2020.4.0

Litt Road RV Storage - Sutter County, Annual Page 33 of 33

Date: 3/14/2022 9:34 AM

EMFAC Off-Model Adjustment Factors for Gasoline Light Duty Vehicle to Account for the SAFE Vehicle Rule Not Applied

-37.2000 0.0000 0.0000 -37.2000 CO2e NZO CH4 Total CO2 Unmitigated Category

11.1 Vegetation Land Change

Vegetation Type

-37.2000	0.0000	0.0000	-37.2000		Total
-37.2000	0.0000	0.0000	18 / 12 - 37.2000 0.0000 -37.2000	18/12	Cropland
	T	MT		Acres	
C02e	N20	CH4	Initial/Fina Total CO2	Initial/Fina I	

CENTRAL CALIFORNIA INFORMATION CENTER



California Historical Resources Information System

Department of Anthropology – California State University, Stanislaus

One University Circle, Turlock, California 95382

(209) 667-3307

Alpine, Calaveras, Mariposa, Merced, San Joaquin, Stanislaus & Tuolumne Counties

Date: 10/8/2021 Records Search File #:11935N

Project: Litt Road Storage, Stanislaus County

APN 084-003-006

Kevin Genasci, PLS Siegfried Engineering, Inc. 3728 Brookside Road Stockton, CA 95219 209-943-2021

kgenasci@siegfriedeng.com

Dear Mr. Genasci:

We have conducted a non-confidential extended records search as per your request for the above-referenced project area located on the Riverbank USGS 7.5-minute quadrangle map in Stanislaus County.

Search of our files includes review of our maps for the specific project area and the immediate vicinity of the project area, and review of the following:

National Register of Historic Places (NRHP)

California Register of Historical Resources (CRHR)

California Inventory of Historic Resources (1976)

California Historical Landmarks

California Points of Historical Interest listing

Office of Historic Preservation Built Environment Resource Directory (BERD) and the

Archaeological Determinations of Eligibility (ADOE)

Survey of Surveys (1989)

Caltrans State and Local Bridges Inventory

General Land Office Plats

Other pertinent historic data available at the CCaIC for each specific county

The following details the results of the records search:

Prehistoric or historic resources within the project area:

- There are no formally recorded prehistoric or historic archaeological resources or historic buildings or structures within the project area.
- The General Land Office Survey Plat for T3S R9E (dated 1854) shows the SE ¼ of Section 1 as a 160-acre parcel.

- The Official Map of the County of Stanislaus, California (1906) shows Edward Litt as the landowner in the SE ¼ of Section 1, T3S R9E.
- The 1916 edition of the Riverbank USGS quadrangle shows the street alignment of Litt Road.

Prehistoric or historic resources within the immediate vicinity of the project area:

- There are no formally recorded prehistoric or historic archaeological resources or historic buildings within the immediate vicinity of the project area.
- The Atchison, Topeka & Santa Railroad just east of the project area has been recorded elsewhere in Stanislaus County as P-50-002006, and is referenced as a historic feature on the 1916 edition of the Riverbank USGS quadrangle.
- The Cavill Drain just south of the project area has been recorded elsewhere in Stanislaus County as P-50-000511, and is referenced as a historic feature on the 1916 edition of the Riverbank USGS quadrangle.

Resources that are known to have value to local cultural groups: None has been formally reported to the Information Center.

Previous investigations within the project area: No project-specific survey has been reported to the Information Center, but the project area is within the boundary covered by an overview report, referenced as follows:

CCaIC Report ST-07244

Waechter, S. and M. Bunse (Far Western A.R.G, Inc.& JRP Historical Consulting; for Circle Point and Stanislaus Council of Governments)

2007 North County Corridor Environmental Constraints Analysis: Cultural Resources.

Recommendations/Comments:

Please be advised that a historical resource is defined as a building, structure, object, prehistoric or historic archaeological site, or district possessing physical evidence of human activities over 45 years old. Since the area has not been subject to project-specific investigations, there may be unidentified features involved in your project that are 45 years or older and considered as historical resources requiring further study and evaluation by a qualified professional of the appropriate discipline.

If the current project does not include ground disturbance, further study for archaeological resources is not recommended at this time. If ground disturbance is considered a part of the current project, we recommend further review for the possibility of identifying prehistoric or historic-era archaeological resources.

If the proposed project contains buildings or structures that meet the minimum age requirement (45 years in age or older) it is recommended that the resource/s be assessed by a professional familiar with architecture and history of the county. Review of the available historic building/structure data has included only those sources listed above and should not be considered comprehensive.

If at any time you might require the services of a qualified professional the Statewide Referral List for Historical Resources Consultants is posted for your use on the internet at http://chrisinfo.org

If archaeological resources are encountered during project-related activities, work should be temporarily halted in the vicinity of the discovered materials and workers should avoid altering the materials and their context until a qualified professional archaeologist has evaluated the situation and provided appropriate recommendations. Project personnel should not collect cultural resources.

If human remains are discovered, California Health and Safety Code Section 7050.5 requires you to protect the discovery and notify the county coroner, who will determine if the find is Native American. If the remains are recognized as Native American, the coroner shall then notify the Native American Heritage Commission (NAHC). California Public Resources Code Section 5097.98 authorizes the NAHC to appoint a Most Likely Descendant (MLD) who will make recommendations for the treatment of the discovery.

Due to processing delays and other factors, not all of the historical resource reports and resource records that have been submitted to the State Office of Historic Preservation are available via this records search. Additional information may be available through the federal, state, and local agencies that produced or paid for historical resource management work in the search area. Additionally, Native American tribes have historical resource information not in the CHRIS Inventory, and you should contact the California Native American Heritage Commission for information on local/regional tribal contacts.

The California Office of Historic Preservation (OHP) contracts with the California Historical Resources Information System's (CHRIS) regional Information Centers (ICs) to maintain information in the CHRIS inventory and make it available to local, state, and federal agencies, cultural resource professionals, Native American tribes, researchers, and the public. Recommendations made by IC coordinators or their staff regarding the interpretation and application of this information are advisory only. Such recommendations do not necessarily represent the evaluation or opinion of the State Historic Preservation Officer in carrying out the OHP's regulatory authority under federal and state law.

We thank you for contacting this office regarding historical resource preservation. Please let us know when we can be of further service. Thank you for submitting the **Access Agreement Short Form.**

Note: Billing will be transmitted separately via email from the Financial Services office (\$150.00), payable within 60 days of receipt of the invoice.

If you wish to include payment by Credit Card, you must wait to receive the official invoice from Financial Services so that you can reference the CMP # (Invoice Number), and then contact the link below:

https://commerce.cashnet.com/ANTHROPOLOGY

Sincerely,

E. A. Greathouse

E. A. Greathouse, Coordinator Central California Information Center California Historical Resources Information System

^{*} Invoice Request sent to: ARBilling@csustan.edu, CSU Stanislaus Financial Services



City of Modesto Community and Economic Development Department Land Development Engineering Division Transportation, Engineering and Design Division

1010 Tenth Street, Third Floor, Suite 3100 Modesto, CA 95354

September 30, 2021

James Bates 3833 Lakeside Drive Modesto, CA 95355

Subject: Sewer Will Serve Letter for a property located at (APN: 084-003-006) Modesto, CA

Dear Mr. Bates:

As requested in your application dated September 25, 2021, the proposed RV storage facility located at (APN: 084-003-006) in Modesto, will be allowed (subject to Council approval), to make the necessary sewer service connection to the City's existing sewer system to accommodate normal usage as described below.

Sewer Service:

Pursuant to Modesto City Council Resolution No. 91-434 that establishes various conditions for the extension of sewer services into unincorporated areas, it has been determined that a connection to the City's sewer system will be allowed to accommodate normal usage by the proposed development, once the developer constructs a 21-inch sewer main at his or her expense in Litt Road that will make the sewer service connection available for the proposed development (RV storage facility).

The proposed 21- inch sewer main construction in Litt Road will be connecting to the existing North/South 21-inch main in Litt Road extending approximately 700 + feet north, to the northerly property line of the proposed development. The design of the connecting sewer main shall be per City Standards and designed by a registered engineer authorized to perform such work. The proposed design shall be approved by the City and all costs associated with its design, installation, and permits shall be borne by the property owner.

The construction and inspection of the 8-inch sewer main must be completed within two years from the date of this letter; otherwise an application for extension has to be submitted to the City for review and issuance for an additional year.

An Outside Service Agreement with the City of Modesto must be submitted and approved by the City Council after the construction by the developer and inspection approved by the City of the 8-inch sewer main. The applicable processing fee must be paid at such time.

The final approval of the process will be contingent upon the property owner receiving the appropriate land use zone change and entitlement from the County, and approval from LAFCO.

If you have any questions, please contact Eva Dankha-Kelly at (209) 571-5120.

Recommended By:

Eva Dankha-Kelly, Associate Engineer

Sincerely,

Joseph Lopez City Manager

cc:

William Wong, Director of Utilities

Jim Alves- Utilities

Kerrie Freeman- Stanislaus County- PW Robert Englent- Wastewater- Utilities

Thomas Sinclair- Environmental Compliance- Utilities



City of Modesto Community and Economic Development Department Land Development Engineering Division Transportation, Engineering and Design Division

1010 Tenth Street, Third Floor, Suite 3100 Modesto, CA 95354

September 30, 2021

James Bates 3833 Lakeside Drive Modesto, CA 95355

Subject: Water Will Serve Letter for a property located at (APN: 084-003-006) Modesto, CA

Dear Mr. Bates:

As requested in your application dated September 25, 2021, the proposed RV storage facility located at (APN: 084-003-006) in Modesto, will be allowed (subject to Council approval), to make the necessary water service connection/s to the City's existing water system to accommodate normal usage as described below.

Water Service:

Pursuant to Modesto City Council Resolution No. 98-306 and City Council Policy No. 5.001, which both address the extension of water service into unincorporated areas, areas outside of the city limits, and inside of the sphere of influence, it has been determined that sufficient quantity of potable domestic water will be available for normal usage (including landscaping, etc.) once the developer constructs a 12-inch water main at his or her expense in Litt Road that will make the water service connection available for the proposed development (RV storage facility).

The proposed 12- inch water main construction in Litt Road will be connecting to the existing North/South 12-inch main in Litt Road extending approximately 700 + feet north, to the northerly property line of the proposed development. The design of the connecting water main shall be per City Standards and designed by a registered engineer authorized to perform such work. The proposed design shall be approved by the City and all costs associated with its design, installation, and permits shall be borne by the property owner.

The construction and inspection of the 12-inch water main must be completed within two years from the date of this letter; otherwise an application for extension has to be submitted to the City for review and issuance for an additional year.

An Outside Service Agreement with the City of Modesto must be submitted and approved by the City Council after the construction by the developer and inspection approved by the City of the 12-inch water main. The applicable processing fee must be paid at such time.

The final approval of the process will be contingent upon the property owner receiving the appropriate land use zone change and entitlement from the County, and approval from LAFCO.

If you have any questions, please contact Eva Dankha-Kelly at (209) 571-5120.

Recommended By:

Eva Dankha-Kelly, Associate Engineer

Sincerely,

Joseph P. Lopez City Manager

cc: William S. Wong- Director of Utilities

Jim Alves- Utilities Jeff Daniels- Utilities

Kerrie Freeman- Stanislaus County - Building

Transportation Engineers

March 30, 2022

Mr. Barrett Lipomi, AIA **RED INC ARCHITECTS** 1217 J Street Modesto, CA 95354

RE: LITT ROAD RV & BOAT STORAGE VEHICLE TURNING ANALYSIS

Dear Mr. Lipomi:

This letter report presents an assessment of vehicle turning movements at two local intersections along Plainview Road that would potentially affect the proposed Litt Road RV & Boat Storage project in Stanislaus County. The following is a description of:

- the proposed project,
- the technical approach used in this assessment, and
- the results of the assessment.

Project Description

The Litt Road RV & Boat Storage project will provide storage of oversized vehicles including motorhomes and boats in Stanislaus County. The project is located northeast of Modesto and south of Riverbank, in the southeast quadrant of the Plainview Road / Litt Road intersection.

Purpose of Analysis

Stanislaus County has requested that an AutoTurn analysis be conducted at two intersections, Plainview Road at Litt Road and Plainview Road at Terminal Road to identify whether the intersections can accommodate the design vehicles. The following vehicles were analyzed:

- Passenger car towing boat
- 30-foot Motorhome

Controls:

The AutoTurn analysis included a swept path analysis and a tracking path analysis. The swept path illustrates the widest path swept by the sides and overhang of the vehicle while the tracking path illustrates the wheel paths of the vehicle. The results of these paths indicate whether a design vehicle can travel the route without leaving the roadway, and whether the vehicle envelope could be impeded by existing conditions.

Constraints:

- The Plainview Road / Litt Road intersection is a tee intersection with stop control along Litt Road. The project is located in the southeast quadrant of the intersection; therefore, any improvements

needed at the intersection to accommodate the design vehicles were assumed to occur in the project quadrant.

- The Plainview Road / Terminal Road intersection is a four-way intersection with stop control along Plainview Road. A rail line is present west of and paralleling Terminal Road, with about 100 feet separating the centerlines of both. The rail line was considered with regard to storage of eastbound project design vehicles at the intersection assuming the railroad gates are activated while a vehicle is waiting to enter the intersection. Additionally, all utility poles and railroad structures (crossing gates) were considered with regard to the swept path of the vehicles while the tracking path was used to determine whether the vehicles would leave the roadway.

Technical Approach

Based on the ability of the design vehicles to complete turns at the intersection, this assessment identifies whether improvements are needed to allow project-related vehicles to make turns without leaving the paved surface, encroaching into an opposing travel lane or interfering with existing facilities off the travel way. The spatial database used for this analysis included Google Earth imagery from September 2020. The assessment was conducted using *AutoTURN* software prepared by Transoft.

Results

Litt Road / Plainview Road (Location 1)

Figures 1A and 1B present the turning movements for the Litt Road / Plainview Road intersection. Figure 1A illustrates the turning movements for a passenger car – boat combination (P-B). Both turns, north to east and west to south, can be made simultaneously without encroaching in the opposing lane and without leaving the roadway; additionally, the swept path is also maintained within the paved shoulder.

Figure 1B presents the turning movements for a 30-foot motorhome. The inbound west to south movement can complete the turn without the outside wheels leaving the pavement. Without encroaching into the westbound traffic lane, the northbound to eastbound movement cannot complete the movement without the outside wheels leaving the pavement. Figure 1B illustrates the additional pavement required to complete this movement.

Plainview Road / Terminal Road (North Side)

Figures 2A and 2B present the turning movements for vehicles arriving and departing from the north side of the intersection. Figure 2A illustrates the tracking for the P-B vehicle combination while Figure 2B illustrates the motorhome tracking. Both vehicles can complete the movements within the existing pavement.

Plainview Road / Terminal Road (South Side)

Figures 3A and 3B present the turning movements for vehicles arriving and departing from the south side of the intersection. Figure 3A illustrates the tracking for the P-B vehicle combination while Figure 3B illustrates the motorhome tracking. Both vehicles can complete the movements within the existing pavement.



mad flel

Conclusions

Both vehicle types can complete westbound to southbound left turns at the Plainview Road / Litt Road intersection. However, to allow motorhomes to complete the northbound to eastbound right turn at the intersection additional paving will be required in the southeast quadrant. Both vehicle can complete turns from and to Terminal Road at the Plainview Road intersection.

If you have any questions please contact me at (916) 660-1555 with any questions.

Sincerely,

KD Anderson & Associates, Inc.

Jonathan D. Flecker, P.E. Transportation Engineer

Enclosures Litt Rd RV ATurn Assessment.ltr



PASSENGER CAR - BOAT COMBINATION PLAINVIEW RD - LITT RD

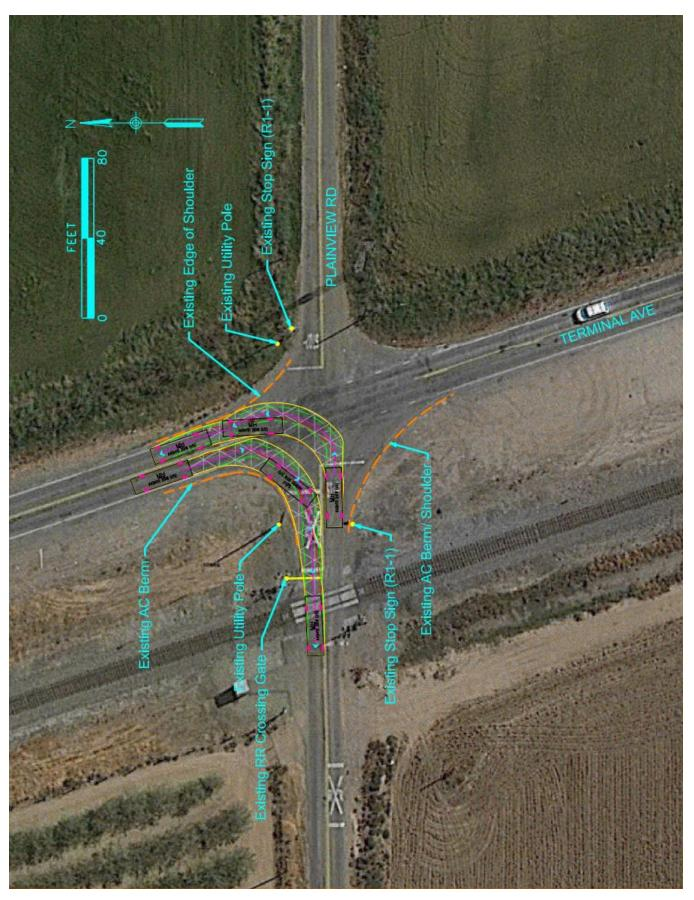
KD Anderson & Associates, Inc.
Transportation Engineers
2540-01 RA 3/29/2022

30-FOOT MOTORHOME PLAINVIEW RD - LITT RD

KD Anderson & Associates, Inc.
Transportation Engineers
2540-01 RA 3/29/2022

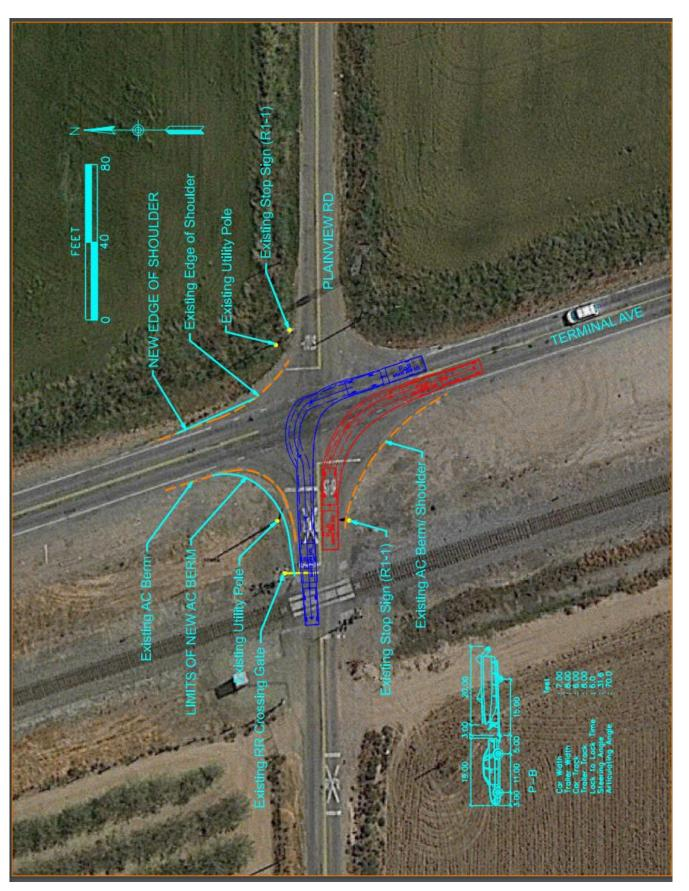
PASSENGER CAR - BOAT COMBINATION PLAINVIEW RD - TERMINAL AVE

KD Anderson & Associates, Inc. Transportation Engineers 2540-01 RA 3/29/2022



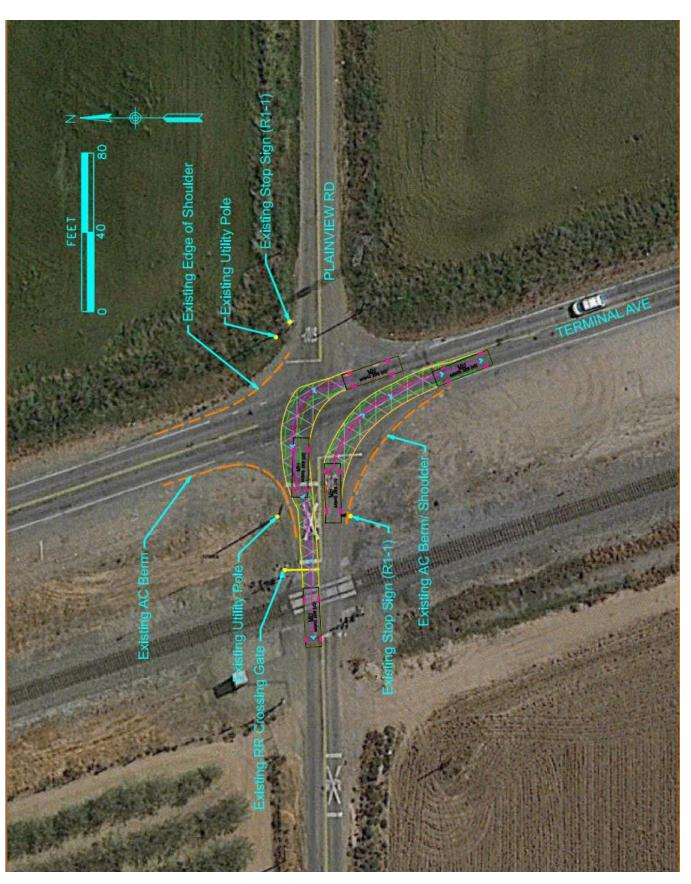
30-FOOT MOTORHOME PLAINVIEW RD - TERMINAL AVE

KD Anderson & Associates, Inc.
Transportation Engineers
2540-01 RA 3/29/2022



PASSENGER CAR - BOAT COMBINATION PLAINVIEW RD - TERMINAL AVE

KD Anderson & Associates, Inc. Transportation Engineers 2540-01 RA 3/29/2022



30-FOOT MOTORHOME PLAINVIEW RD - TERMINAL AVE

KD Anderson & Associates, Inc. Transportation Engineers 2540-01 RA 3/29/2022

DEPARTMENT OF PLANNING AND COMMUNITY DEVELOPMENT



1010 10TH Street, Suite 3400, Modesto, CA 95354 Planning Phone: (209) 525-6330 Fax: (209) 525-5911

Building Phone: (209) 525-6557 Fax: (209) 525-7759

NEGATIVE DECLARATION

NAME OF PROJECT: General Plan Amendment and Rezone Application No.

PLN2021-0108 – James Bater RV and Boat Storage

LOCATION OF PROJECT: Litt Road, on the southeast corner of Plainview and Litt

Roads, west of Terminal Avenue and the Burlington

Northern Santa Fe Railroad, in the Modesto area.

APNs: 084-003-011 and -012

PROJECT DEVELOPERS: Eagles and Spartans, LLC (James Bates and David Bates)

3833 Lakeside Drive Modesto, CA 95355

DESCRIPTION OF PROJECT: Request to amend the General Plan and zoning designations of 18.5 acres, from Urban Transition (UT) and General Agriculture (A-2-10) to Planned Development (P-D) to allow for development consistent with permitted uses in the Planned Industrial (PI) zoning district. Specifically, the applicant proposes the development of a RV and boat storage facility; however, other P-I uses may be developed on the site in the future with a use permit.

Based upon the Initial Study, dated <u>June 1, 2022</u> the Environmental Coordinator finds as follows:

- 1. This project does not have the potential to degrade the quality of the environment, nor to curtail the diversity of the environment.
- 2. This project will not have a detrimental effect upon either short-term or long-term environmental goals.
- 3. This project will not have impacts which are individually limited but cumulatively considerable.
- 4. This project will not have environmental impacts which will cause substantial adverse effects upon human beings, either directly or indirectly.

The Initial Study and other environmental documents are available for public review at the Department of Planning and Community Development, 1010 10th Street, Suite 3400, Modesto, California.

Initial Study prepared by: Kristy Doud, Deputy Director

Submit comments to: Stanislaus County

Planning and Community Development Department

1010 10th Street, Suite 3400

Modesto, CA 95354

SUMMARY OF RESPONSES FOR ENVIRONMENTAL REVIEW REFERRALS

PROJECT: GENERAL PLAN AMENDMENT & REZONE APPLICATION NO. PLN2021-0108 – JAMES BATES RV AND BOAT STORAGE

REFERRED TO:				RESPO	ONDED		RESPONSE			ATION SURES	CONE	ITIONS
	2 WK	30 DAY	PUBLIC HEARING NOTICE	YES	ON	WILL NOT HAVE SIGNIFICANT IMPACT	MAY HAVE SIGNIFICANT IMPACT	NO COMMENT NON CEQA	YES	ON	YES	ON
CA DEPT OF CONSERVATION	Х	Х	Х	Х				Х		Х		Х
CA DEPT OF FISH & WILDLIFE	Х	Х	Х		Χ							
CA DEPT OF TRANSPORTATION DIST 10	Х	Х	Х	Х				Х		Х	Х	
CA OPR STATE CLEARINGHOUSE	Х	Х	Х	Х				Х		Х		Х
CA RWQCB CENTRAL VALLEY REGION	Х	Х	Х	Х				Х		Х	Х	
CITY OF: MODESTO	Х	Х	Х	Х				Х		Х	Х	
COOPERATIVE EXTENSION	Х	Х	Х		Х							
FIRE PROTECTION DIST: STANISLAUS												
CONSOLIDATED FIRE	х	Х	Х		Х							
GSA: STANISLAUS & TUOLUMNE RIVERS												
GROUNDWATER BASIN ASSOC.	х	х	х		Х							
IRRIGATION DISTRICT: MODESTO	Х	Х	Х	Х				х		Х	Х	
MOSQUITO DISTRICT: EASTSIDE	Х	Х	X		Х							
MT VALLEY EMERGENCY MEDICAL	Х	Х	Х		Х							
PACIFIC GAS & ELECTRIC	Х	Х	Х		Х							
RAILROAD: BURLINGTON NORTHERN												
SANTA FE	Х	X	X		Χ							
SAN JOAQUIN VALLEY APCD	Х	Х	Х	Х				Х		X	X	
SCHOOL DISTRICT 1: SYLVAN UNION	Х	Х	Х		Χ							
SCHOOL DIST 2: MODESTO CITY												
SCHOOLS	Х	X	Х		Χ							
STAN CO AG COMMISSIONER	Х	X	Х		Х							
STAN CO BUILDING PERMITS DIVISION	X	X	X		Х							
STAN CO CEO	Х	X	Х		Χ							
STAN CO DER	Х	X	Х	Х				Х		X	Х	
STAN CO ERC	Х	X	Х	Х				X		X		X
STAN CO FARM BUREAU	X	X	Х		X							
STAN CO HAZARDOUS MATERIALS	X	X	Х	Х				Х		X	Х	
STAN CO PARKS & RECREATION	Х	X	Х		X							
STAN CO PUBLIC WORKS	Х	X	Х	X				Х		X	X	
STAN CO SHERIFF	Х	X	Х		X							
STAN CO SUPERVISOR DIST 1: B. CONDIT	Х	X	Х		X							
STAN COUNTY COUNSEL	Х	Χ	Х		Х							
StanCOG	Х	Χ	Х		Х							
STANISLAUS FIRE PREVENTION BUREAU	Х	Χ	Х		Х							
STANISLAUS LAFCO	Х	Х	Х	Х				Х		Х	Х	
SURROUNDING LAND OWNERS		Х	Х	Х				Х		X		Х
TELEPHONE COMPANY: AT&T	Х	Х	Х		Х							
TRIBAL CONTACTS												
(CA Government Code §65352.3)	Х	Х	Х	Х				х		X		Х
US FISH & WILDLIFE	Х	Х	Х		Χ							