STANISLAUS COUNTY PLANNING COMMISSION

August 18, 2022

STAFF REPORT

USE PERMIT APPLICATION NO. PLN2021-0056 N&C SILVEIRA DAIRY – HULTBERG ROAD

REQUEST: TO EXPAND AN EXISTING DAIRY FACILITY, OPERATING ON 32.57± ACRES

OF A 40 ACRE PARCEL IN THE GENERAL AGRICULTURE (A-2-40) ZONING DISTRICT, TO ALLOW THE HERD SIZE TO INCREASE FROM 897 MATURE COWS TO 1,500 AND FROM 40 SUPPORT STOCK TO 80, AND TO ALLOW CONSTRUCTION OF A 32,480± SQUARE-FOOT ANIMAL HOUSING STRUCTURE, AND INSTALLATION OF A NEW MECHANICAL SEPARATOR.

APPLICATION INFORMATION

Applicant:	Natalino Silveira, N&C Silveira Dairy
Property owner:	Natalino and Charlene Silveira
Agent.	Manny Sousa, Sousa Engineering

Agent: Manny Sousa, Sousa Engineering Location: 6025 Hultberg Road, between

6025 Hultberg Road, between Bradbury Road and the Merced County line, in the

Turlock area.

Section, Township, Range: 5-6-10

Supervisorial District: Two (Supervisor Chiesa)
Assessor's Parcel: 057-017-006 and 057-017-007

Referrals: See Exhibit F

Environmental Review Referrals

Area of Parcel(s): 40± acres
Water Supply: Private well

Sewage Disposal: Private septic system

General Plan Designation:

Community Plan Designation:

Agriculture
N/A

Existing Zoning: General Agriculture (A-2-40)

Sphere of Influence: N/A

Williamson Act Contract No.: 1978-3447

Environmental Review: Mitigated Negative Declaration

Present Land Use: Single-family dwelling, a dairy facility, and

irrigated cropland.

Surrounding Land Use: Confined animal facilities, orchards, irrigated

cropland, and scattered single-family dwellings in all directions; and the County of

Merced to the south.

RECOMMENDATION

Staff recommends the Planning Commission approve this request based on the discussion below and on the whole of the record provided to the County. If the Planning Commission decides to approve the project, Exhibit A provides an overview of all of the findings required for project approval.

PROJECT DESCRIPTION

The project is a request to expand an existing dairy facility, operating on 32.57± acres of a 40± acre parcel in the General Agriculture (A-2-40) zoning district, by increasing the herd size from 897 mature cows to 1,500. Additionally, the applicant proposes to increase support stock numbers by 40 for a total of 80 heifers, 15-24 months old. Due to the proposed increases in animal units, the request also includes construction of a new 32,480± square-foot animal housing structure (free stall barn) within the existing dairy production area boundary, a new mechanical manure separator, and a concrete manure drying area at the northwest corner of the project site.

Nutrients produced from the herd will be utilized to fertilize approximately 64± acres of irrigated cropland; with 24± acres located on the project site on Assessor Parcel Numbers (APN's) 057-017-006 and 057-017-007, and the remaining 40± acres located off-site to the northwest of the project site on APN 057-017-010 (see Exhibit B9 – *Maps, Site Plans, and Elevations*). Hours of operation will remain the same at 24 hours a day, seven days a week. The applicant anticipates the expansion will include one additional employee, increasing employees from eight to nine on a maximum shift. The proposed request is expected to increase the number of feed truck trips from eight to 10 per week. The number of trips associated with the moving of heifers is expected to increase from seven to nine per week. The number of milk truck, tallow truck, visitor, and veterinary trips are not expected to increase as part of this request.

SITE DESCRIPTION

The project site is located at 6025 Hultberg Road, between Bradbury Road and the Merced County line, in the Turlock area. The project site consists of 32.57± acres bisected by a canal and recognized by two separate Assessor Parcel Numbers (APN's). The 32.57± acres are the Stanislaus County portion of a legal 40± acre parcel. The remaining 7.43± acres of the legal parcel are located in Merced County and are not part of the project site. The project site is improved with the existing dairy facility, irrigated cropland, and a single-family dwelling. The Turlock Irrigation District (TID) Lateral No. 5 ½ runs through the project site. The site is served by a private well and septic system and has access to County-maintained Hultberg and Ehrlich Roads.

The project site is surrounded by confined animal facilities, irrigated cropland, and scattered single-family dwellings in all directions. The County of Merced is located directly to the south.

<u>ISSUES</u>

The Central Valley Regional Water Quality Control Board (CVRWQCB) monitors dairies for compliance with their Nutrient Management Plans (NMP), Waste Management Plans (WMP), and Waste Discharge Requirements (WDRs). A WMP and NMP have been drafted to reflect the changes proposed as part of this project. CVRWQCB staff is responsible for determining if the plans are compliant with the State's Dairy General Order and that the existing lagoons are adequately sized to handle any additional waste resulting from the project. The CVRWQCB

provided correspondence dated February 18, 2022, which stated the NMP is in agreement with the current General Order; however, data collected by the Central Valley Dairy Representative Monitoring Program (CVDRMP) have indicated that these nutrient management practices are not sufficient to prevent the pollution of groundwater from cropland. The CVRWQCB is placing the review of all NMP and WMP on hold and operators are to proceed at their own discretion. Accordingly, Mitigation Measures have been included in the project to mitigate potential impacts to water quality to a less than significant level. A summary of the Mitigation Measures applied to the project is provided below in the Environmental Review section of this report.

GENERAL PLAN CONSISTENCY

The site is currently designated "Agriculture" in the Stanislaus County General Plan; this designation is consistent with the site's General Agriculture (A-2-40), 40-acre minimum, zoning district. The agricultural designation recognizes the value and importance of agriculture by acting to preclude incompatible urban development within agricultural areas and, as such, should generally be zoned with 40- to 160-acre minimum parcel sizes. This designation establishes agriculture as the primary use, but allows dwelling units, limited agriculturally related commercial services, agriculturally related light industrial uses, and other uses which by their unique nature are not compatible with urban uses, provided they do not conflict with the primary use.

The proposed project is addressed by the multiple goals, policies, and implementation measures of the Land Use and Agriculture Elements of the General Plan. Goal One, Policy Two of the Land Use Element requires that land designated Agriculture be restricted to uses that are compatible with agricultural practices. Goal Two, Policy 14, Implementation Measure One of the Land Use Element requires all development proposals that require discretionary action to be carefully reviewed to ensure that approval will not adversely affect an existing agricultural area. Goal Three, Policy 17 of the Land Use Element states that, "Agriculture, as the primary industry of the County, shall be promoted and protected." Goal One of the Agricultural Element is to strengthen the agricultural sector of our economy.

Policy 1.10 of the Agricultural Element requires buffers between agriculture operations and nonagricultural uses in order to minimize conflicts. Dairies are included in the Agricultural Element's definition of "Agriculture" and are considered to be permitted agricultural uses. Accordingly, an agricultural buffer would not be required between surrounding agricultural uses and the proposed project, as the proposed project is also considered to be an agricultural use.

Staff believes that the proposed project is consistent with the General Plan policies discussed above.

ZONING CONSISTENCY

The site is currently zoned General Agriculture (A-2-40), 40 acres minimum. It is the intent of A-2 zoning district to support and enhance agriculture as the predominant land use in the unincorporated areas of Stanislaus County. The procedures contained within the A-2 zoning district are specifically established to ensure that all land uses are compatible with agriculture.

Confined Animal Facilities (CAF), which include dairies, are considered to be permitted agricultural uses; however, a use permit is required for new or expanding CAFs requiring a new or modified permit waiver, order, or Waste Discharge Requirements (WDRs) from the Central Valley Regional Water Quality Control Board (CVRWQCB), where the issuance of such permit, waiver, order, or WDR requires compliance with the California Environmental Quality Act (CEQA)

(Section 21.20.030 (F) of the Stanislaus County Zoning Ordinance). The County adopted the use permit requirement in 2003 in order to allow the County to facilitate the environmental review (in accordance with CEQA) required for issuance of any permit, waiver, order, or WDR by the CVRWQCB. The proposed project is only required to obtain a use permit because the CVRWQCB has determined that the proposed dairy is subject to issuance of WDRs requiring CEQA review. WDRs are State regulations pertaining to the treatment, storage, processing or disposal of solid waste.

Any project required to obtain a use permit is subject to the following finding for approval:

The establishment, maintenance, and operation of the proposed use or building applied for is consistent with the General Plan designation of "Agriculture" and will not, under the circumstances of the particular case, be detrimental to the health, safety, and general welfare of persons residing or working in the neighborhood of the use and that it will not be detrimental or injurious to property and improvements in the neighborhood or to the general welfare of the County.

CAFs are agricultural uses protected by the County's Right-to-Farm Ordinance which was adopted in 1991. The Ordinance states that:

The County of Stanislaus recognizes and supports the right-to-farm agricultural lands in a manner consistent with accepted customs and standards. Residents of property on or near agricultural land should be prepared to accept the inconveniences or discomforts associated with agricultural operations, including but not limited to noise, odors, flies, fumes, dust, the operation of machinery of any kind during any 24-hour period (including aircraft), the storage and disposal of manure, and the application by spraying or otherwise of chemical fertilizers, soil amendments, herbicides, and pesticides. Stanislaus County has determined that inconveniences or discomfort associated with such agricultural operations shall not be considered to be a nuisance if such operations are consistent with accepted customs and standards.

The project site is enrolled in Williamson Act Contract No. 1978-3447. Section 21.20.045(A) of the zoning ordinance requires that all uses requiring use permits that are approved on Williamson Act contracted lands shall be consistent with the following three principles of compatibility:

- The use will not significantly compromise the long-term productive agricultural capability
 of the subject contracted parcel or parcels or on other contracted lands in the A-2 zoning
 district.
- 2. The use will not significantly displace or impair current or reasonably foreseeable agricultural operations on the subject contracted parcel or parcels or on other contracted lands in the A-2 zoning district. Uses that significantly displace agricultural operations on the subject contracted parcel or parcels may be deemed compatible if they relate directly to the production of commercial agricultural products on the subject contracted parcel or parcels or neighboring lands, including activities such as harvesting, processing, or shipping.
- 3. The use will not result in the significant removal of adjacent contracted land from agricultural or open-space use.

Staff believes the necessary findings for approval of this project can be made. With the mitigation measures and conditions of approval in place, there is no indication that, under the circumstances of this particular case, the proposed project will be detrimental to the health, safety, and general welfare of persons residing or working in the neighborhood of the use or that it will be detrimental or injurious to property and improvements in the neighborhood or to the general welfare of the County. Dairy facilities are an important component of the agricultural economy in Stanislaus County. There is no indication this project will interfere or conflict with other agricultural uses in the area, compromise the long-term productive agricultural capability of the subject parcel or other contracted parcels in the A-2 zoning district, or result in the significant removal of adjacent contracted land from agricultural or open-space use.

ENVIRONMENTAL REVIEW

An environmental assessment for the project has been prepared in accordance with the California Environmental Quality Act (CEQA). The assessment included preparation of an Initial Study (see Exhibit D – *Initial Study*). Pursuant to CEQA, the proposed project was circulated to interested parties and responsible agencies for review and comment and no significant issues were raised (see Exhibit F – *Environmental Review Referrals*).

As discussed in the Issues section of this report, in response to the Central Valley Regional Water Quality Control Board (CVRWQCB) correspondence dated February 18, 2022, regarding groundwater impacts, Mitigation Measures have been incorporated into the project to mitigate potential impacts to water quality. The Mitigation Measures included in the Initial Study and Mitigation Monitoring and Reporting Plan for the project include the following: requirements for the operator to follow best management practices; compliance with the Waste Management Plan (WMP), Nutrient Management Plan (NMP), and CVRWQCB requirements included in the individual Waste Discharge Requirements (WDRs); compliance with the permit requirements to protect surface waters and groundwater from salts in wastewater, in conformance with the CVRWQCB Resolution R5-2018-0034; groundwater monitoring of the on-site domestic and irrigation wells as required under the General Order and individual WDRs; and if the dairy shows increased concentration in groundwater of constituents of concern, additional manure exportation, a reduction in herd size, or additional crop acres may be necessary to accommodate the proposed expansion.

A Mitigated Negative Declaration has been prepared for approval prior to action on the project (see Exhibit E – *Mitigated Negative Declaration*). Conditions of approval reflecting referral responses have been placed on the project (see Exhibit C – *Conditions of Approval and Mitigation Measures*).

Note: Pursuant to California Fish and Game Code Section 711.4, all project applicants subject to the California Environmental Quality Act (CEQA) shall pay a filing fee for each project; therefore, the applicant will further be required to pay **\$2,605.00** for the California Department of Fish and Wildlife (formerly the Department of Fish and Game) and the Clerk-Recorder filing fees. The attached Conditions of Approval ensure that this will occur.

Contact Person: Teresa McDonald, Associate Planner, (209) 525-6330

Attachments:

Exhibit A - Findings and Actions Required for Project Approval

Exhibit B - Maps, Site Plans, and Elevations

Exhibit C - Conditions of Approval and Mitigation Measures

Exhibit D - Initial Study

Exhibit E - Mitigated Negative Declaration Exhibit F - Environmental Review Referrals

 $! PLANNING STAFF REPORTS UP \ 2021 PLN \ 2021 - 0056 - N\&C SILVEIRA DAIRY-HULTBERG ROAD \ PLANNING COMMISSION \ 18, 2022 \ STAFF REPORT. STAFF REPORT. DOCX$

Findings and Actions Required for Project Approval

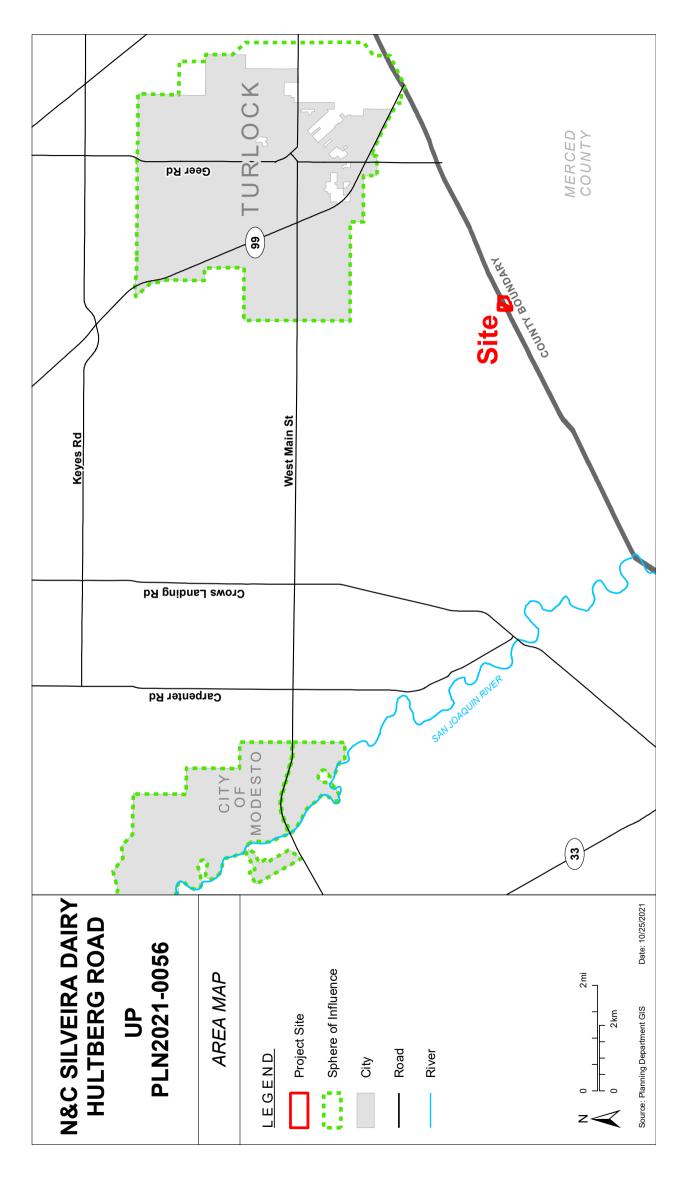
- 1. Adopt the Mitigated Negative Declaration pursuant to CEQA Guidelines Section 15074(b), by finding that on the basis of the whole record, including the Initial Study and any comments received, that there is no substantial evidence the project will have a significant effect on the environment and that the Mitigated Negative Declaration reflects Stanislaus County's independent judgment and analysis.
- Order the filing of a Notice of Determination with the Stanislaus County Clerk-Recorder's Office pursuant to Public Resources Code Section 21152 and CEQA Guidelines Section 15075.

3. Find That:

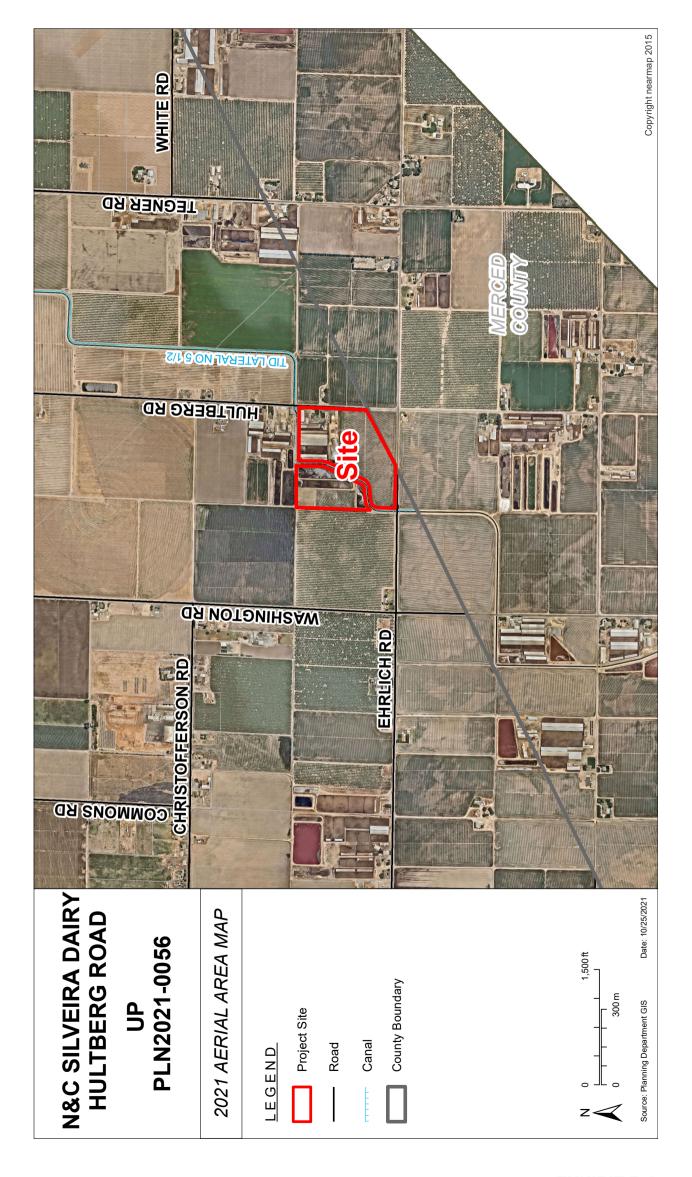
- a. The establishment, maintenance, and operation of the proposed use or building applied for is consistent with the General Plan designation of "Agriculture" and will not, under the circumstances of the particular case, be detrimental to the health, safety, and general welfare of persons residing or working in the neighborhood of the use and that it will not be detrimental or injurious to property and improvements in the neighborhood or to the general welfare of the County.
- b. The use will not significantly compromise the long-term productive agricultural capability of the subject contracted parcel or parcels or on other contracted lands in the A-2 zoning district.
- c. The use will not significantly displace or impair current or reasonably foreseeable agricultural operations on the subject contracted parcel or parcels or on other contracted lands in the A-2 zoning district. Uses that significantly displace agricultural operations on the subject contracted parcel or parcels may be deemed compatible if they relate directly to the production of commercial agricultural products on the subject contracted parcel or parcels or neighboring lands, including activities such as harvesting, processing, or shipping.
- d. The use will not result in the significant removal of adjacent contracted land from agricultural or open-space use.
- e. The project will increase activities in and around the project area, and increase demands for roads and services, thereby requiring dedication and improvements.
- 4. Approve Use Permit Application No. PLN2021-0056 N&C Silveira Dairy Hultberg Road, subject to the attached Conditions of Approval.

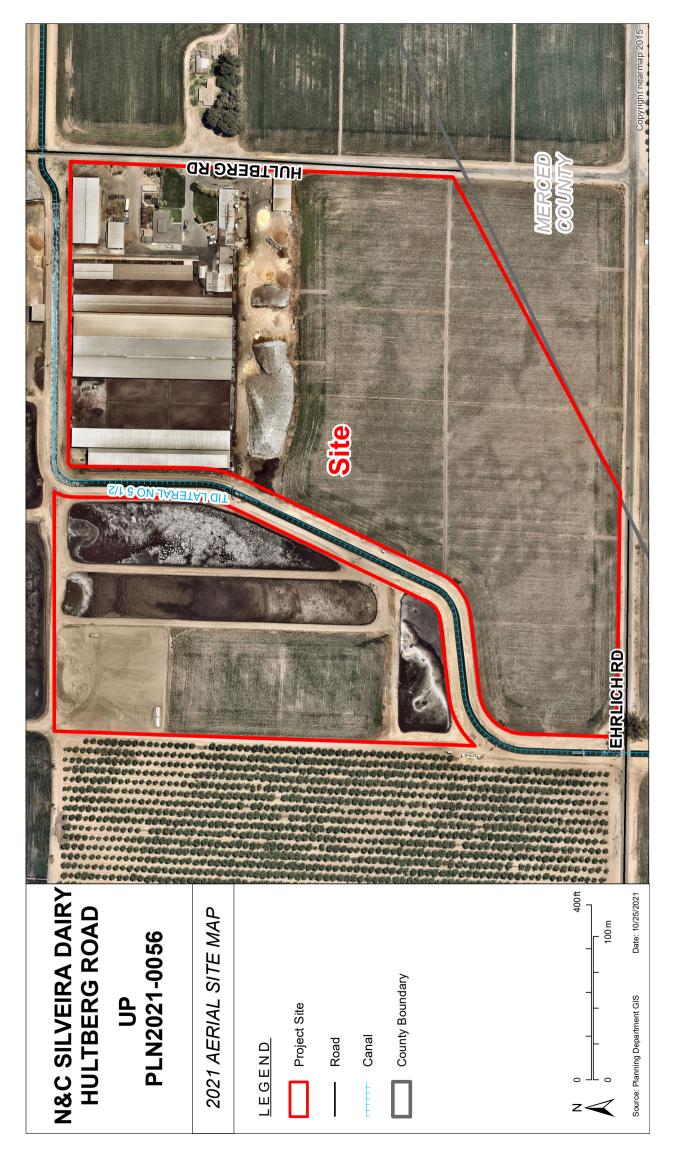
7

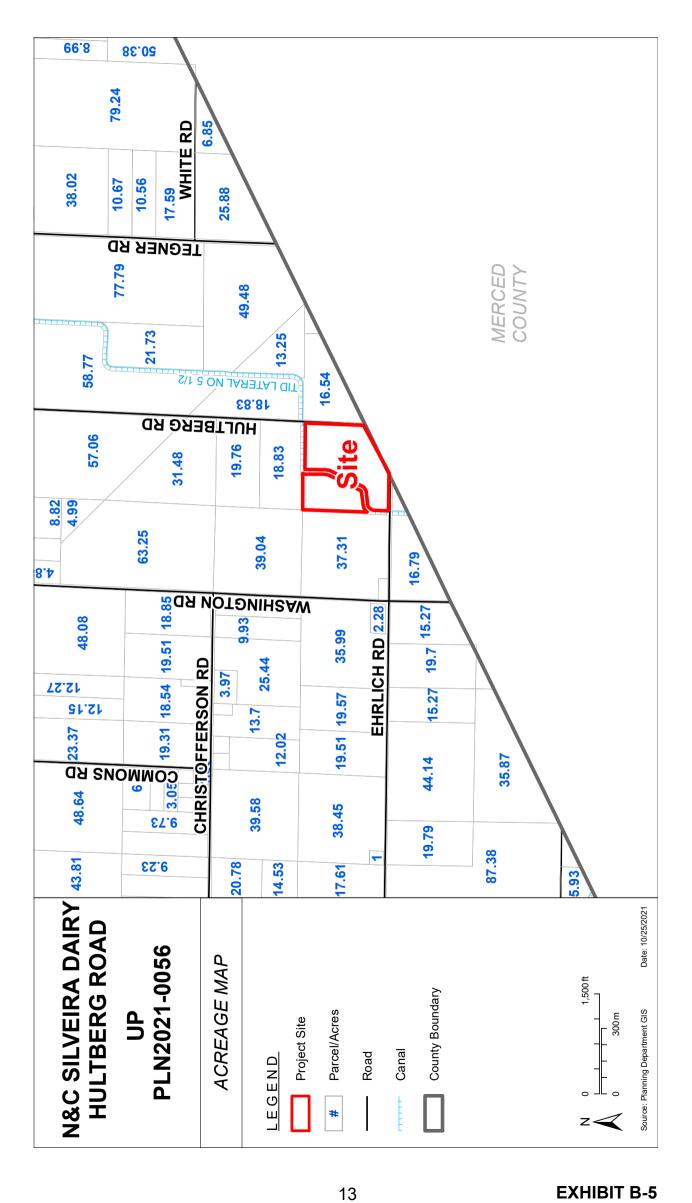
EXHIBIT A

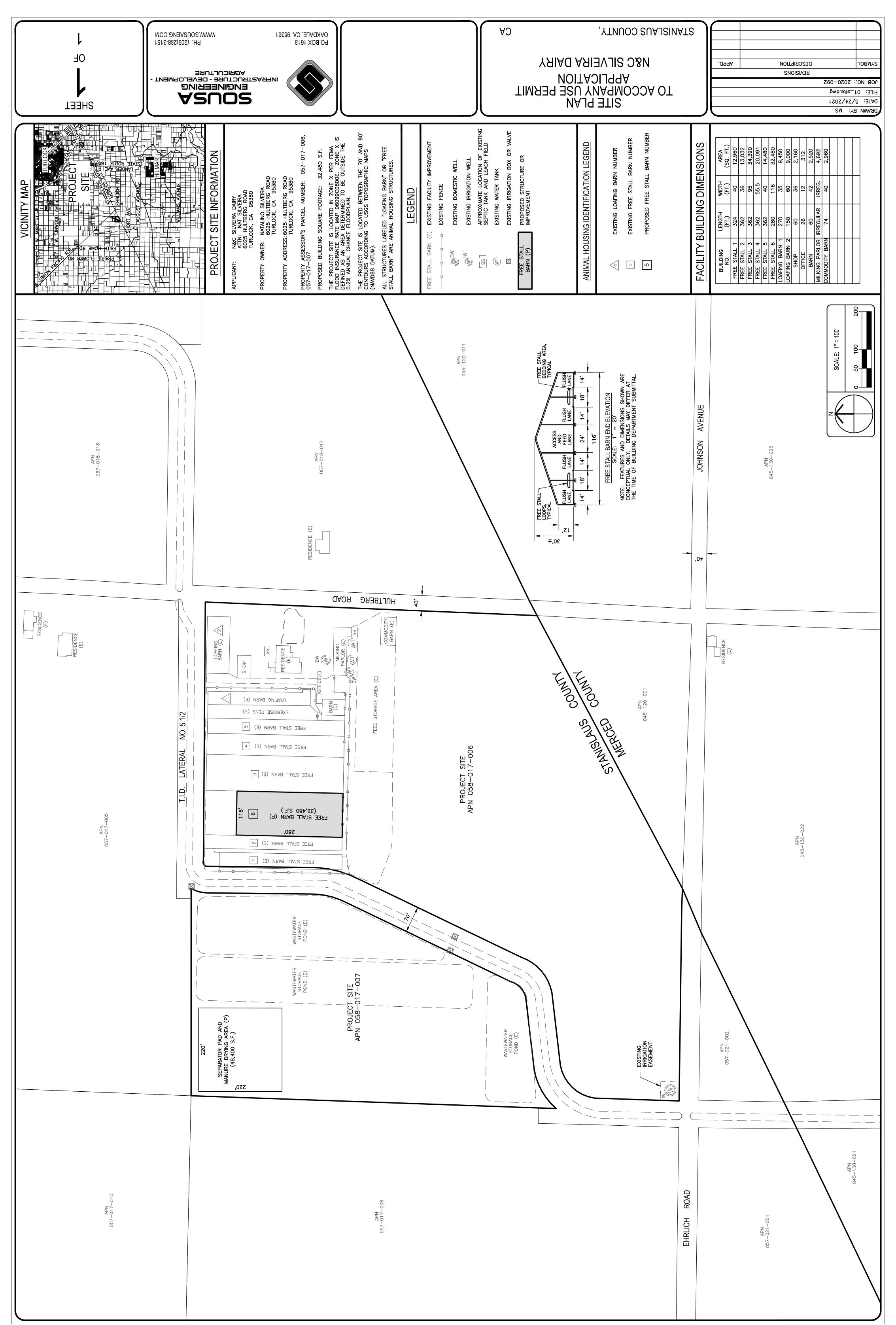


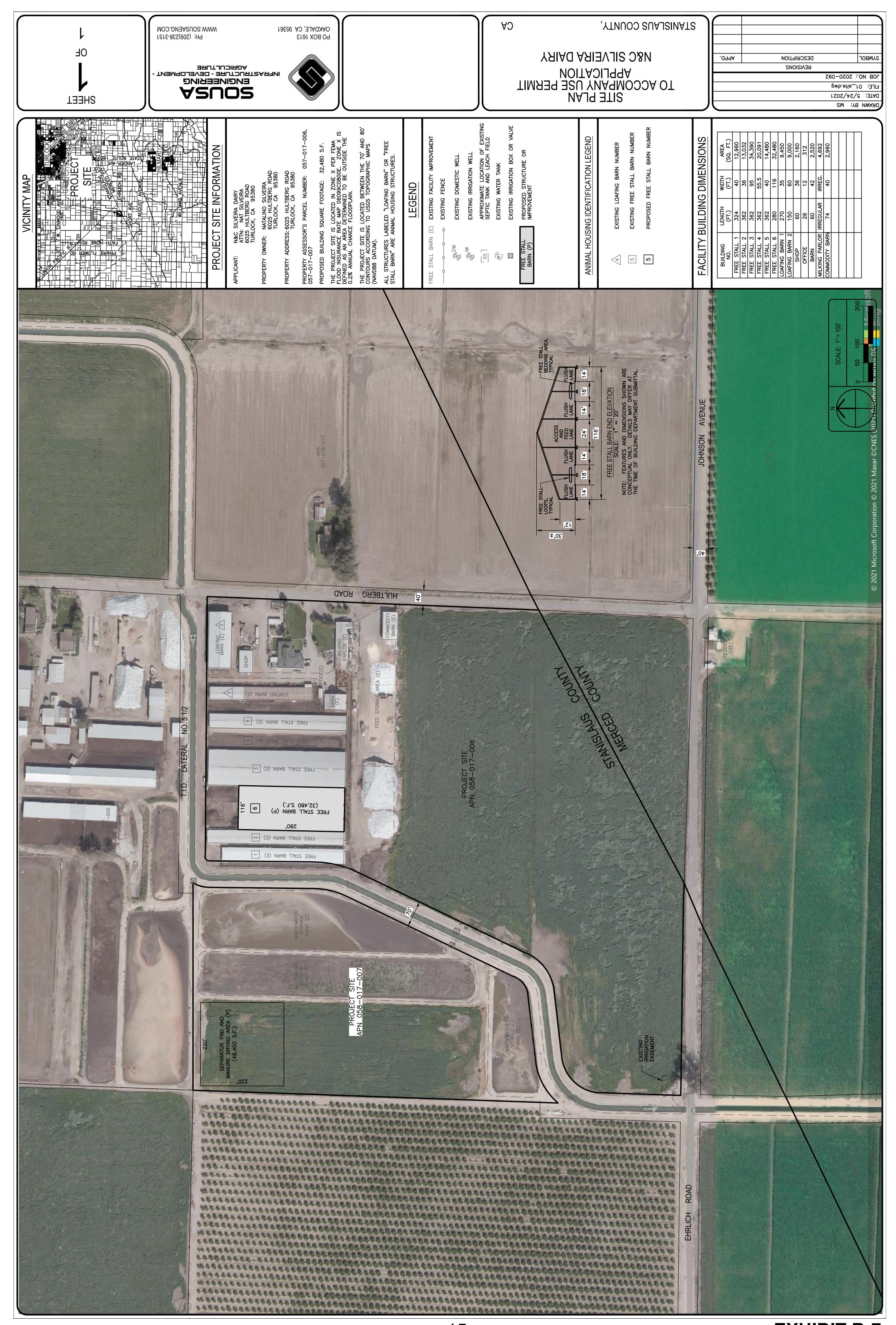





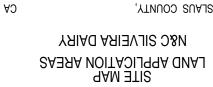







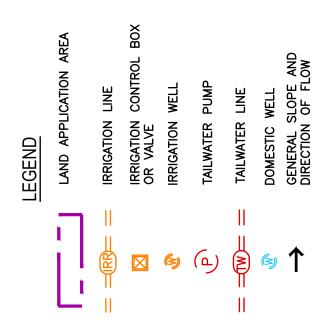




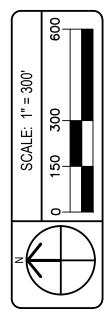


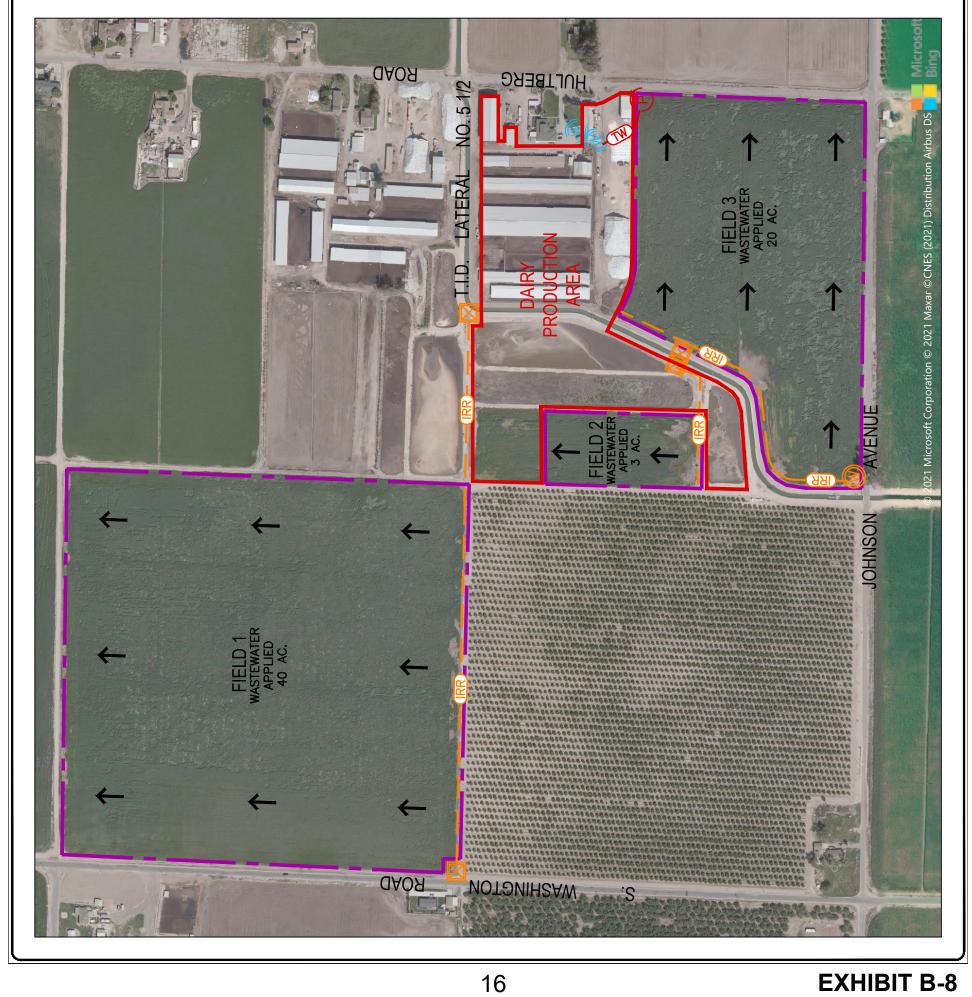
STANISLAUS COUNTY,

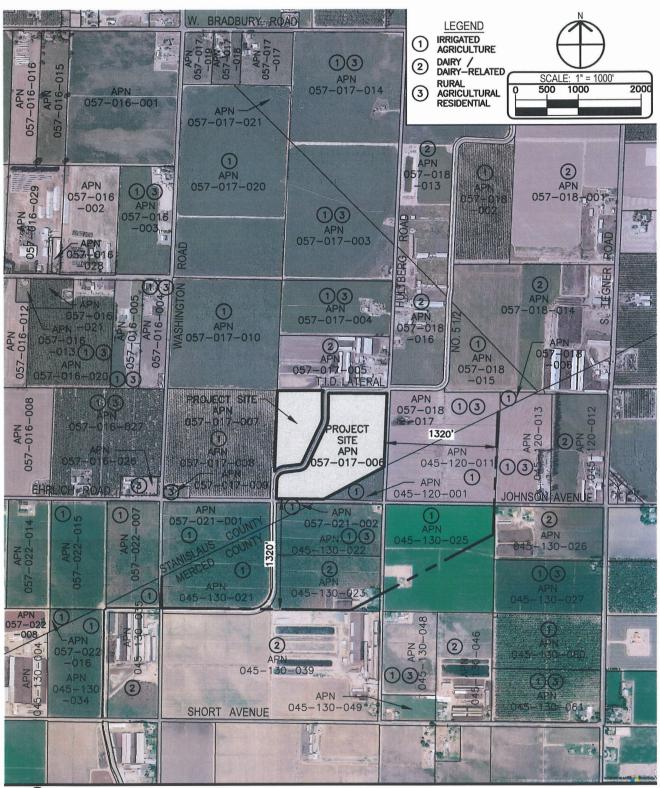




		DISCF	IARGI	DISCHARGE POINTS	(0		
	LAND APP. AREA	7	LATITUDE	JDE	ЮП	LONGITUDE	JDE
1	FIELD 1	.22N	26'	N37° 26' 21.08"	W120° 54' 06.86"	54,	06.86"
	FIELD 2	.22N	26,	N37° 26' 08.79"	W120° 53' 57.68"	53,	57.68"
	FIELD 3	.22N	26'	N37°26'04.63"	W120° 53' 49.47"	53,	49.47"
ı							







SOUSA
ENGINEERING
INFRASTRUCTURE - DEVELOPMENT AGRICULTURE

AREA LAND USE MAP N&C SILVEIRA DAIRY

PO BOX 1613 OAKDALE, CA 95361 PH: (209)238-3151 WWW.SOUSAENG.COM

STANISLAUS COUNTY, CA

NOTE: Approval of this application is valid only if the following conditions are met. This permit shall expire unless activated within 18 months of the date of approval. In order to activate the permit, it must be signed by the applicant and one of the following actions must occur: (a) a valid building permit must be obtained to construct the necessary structures and appurtenances; or, (b) the property must be used for the purpose for which the permit is granted. (Stanislaus County Ordinance 21.104.030)

CONDITIONS OF APPROVAL

USE PERMIT APPLICATION NO. PLN2021-0056 N&C SILVEIRA DAIRY – HULTBERG ROAD

Department of Planning and Community Development

- 1. Use(s) shall be conducted as described in the application and supporting information (including the plot plan) as approved by the Planning Commission and/or Board of Supervisors and in accordance with other laws and ordinances.
- Pursuant to Section 711.4 of the California Fish and Game Code (effective January 1, 2014), the applicant is required to pay a California Department of Fish and Wildlife (formerly the Department of Fish and Game) fee at the time of filing a "Notice of Determination." Within five (5) days of approval of this project by the Planning Commission or Board of Supervisors, the applicant shall submit to the Department of Planning and Community Development a check for \$2,605.00, made payable to Stanislaus County, for the payment of California Department of Fish and Wildlife and Clerk-Recorder filing fees.

Pursuant to Section 711.4 (e) (3) of the California Fish and Game Code, no project shall be operative, vested, or final, nor shall local government permits for the project be valid, until the filing fees required pursuant to this section are paid.

- 3. Developer shall pay all Public Facilities Impact Fees and Fire Facilities Fees as adopted by Resolution of the Board of Supervisors. The fees shall be payable at the time of issuance of a building permit for any construction in the development project and shall be based on the rates in effect at the time of building permit issuance.
- 4. The applicant/owner is required to defend, indemnify, or hold harmless the County, its officers, and employees from any claim, action, or proceedings against the County to set aside the approval of the project which is brought within the applicable statute of limitations. The County shall promptly notify the applicant of any claim, action, or proceeding to set aside the approval and shall cooperate fully in the defense.
- 5. The Department of Planning and Community Development shall record a Notice of Administrative Conditions and Restrictions with the County Recorder's Office within 30 days of project approval. The Notice includes: Conditions of Approval/Development Standards and Schedule; any adopted Mitigation Measures; and a project area map.
- 6. Should any archeological or human remains be discovered during development, work

18 EXHIBIT C

shall be immediately halted within 150 feet of the find until it can be evaluated by a qualified archaeologist. If the find is determined to be historically or culturally significant, appropriate mitigation measures to protect and preserve the resource shall be formulated and implemented. The Central California Information Center shall be notified if the find is deemed historically or culturally significant.

7. A photometric lighting plan shall be submitted for review and approval by the Planning Department, prior to the installation of any additional lighting. All exterior lighting shall be designed (aimed down and toward the site) to provide adequate illumination without a glare effect. This shall include, but not be limited to, the use of shielded light fixtures to prevent skyglow (light spilling into the night sky) and the installation of shielded fixtures to prevent light trespass (glare and spill light that shines onto neighboring properties). The height of any freestanding lighting fixtures should not exceed 15 feet above grade.

Department of Public Works

- 8. No parking, loading, or unloading of vehicles will be permitted within the Stanislaus County road right-of-way.
- 9. The developer will be required to install or pay for the installation of any signs and/or markings, if warranted.
- 10. An Encroachment Permit shall be obtained for the unpaved driveways on Hultberg Road and Ehrlich Road that provide access to the project site prior to issuance of a building permit or grading permit, or increasing the herd. The driveways shall be installed as per Stanislaus County Public Work Standards and Specifications.
- 11. Hultberg Road is classified as a 60-foot-wide Local Road. The current right-of-way width of the Hultberg Road at the project site is 40 feet for the full road width. The required ½ width of Hultberg Road is 30 feet west of the centerline of the roadway. The existing right-of-way is 20 feet west of the centerline of the roadway. The remaining 10 feet west of the centerline shall be dedicated as an Irrevocable Offer of Dedication prior to issuance of a building permit or grading permit, or increasing the herd.
- 12. Ehrlich Road is classified as a 60-foot-wide Local Road. The current right-of-way width of the Ehrlich Road at the project site is 40 feet for the full road width. The required ½ width of Ehrlich Road is 30 feet north of the centerline of the roadway. The existing right-of-way is 20 feet north of the centerline of the roadway. The remaining 10 feet north of the centerline shall be dedicated as an Irrevocable Offer of Dedication prior to issuance of a building permit or grading permit, or increasing the herd.
- 13. A grading, drainage, and erosion/sediment control plan for the project site shall be submitted for any building permit that will create a larger or smaller building footprint. The grading and drainage plan shall include the following information:
 - A. The plan shall contain drainage calculations and enough information to verify that all runoff will be kept from going onto adjacent properties and Stanislaus County road right-of-way. Public Works will review and approve the drainage calculations.
 - B. For projects greater than one acre in size, the grading drainage and erosion/sediment control plan shall comply with the current State of California

National Pollutant Discharge Elimination System (NPDES) General Construction Permit. A Waste Discharge Identification Number (WDID) and a copy of the Notice of Intent (NOI) and the project's Storm Water Pollution Prevention Plan (SWPPP) shall be provided prior to the approval of any grading, if applicable.

- C. The applicant of the grading permit shall pay the current Stanislaus County Public Works weighted labor rate for the plan review of the grading plan.
- D. The applicant of the grading permit shall pay the current Stanislaus County Public Works weighted labor rate for all on-site inspections. The Public Works inspector shall be contacted 48 hours prior to the commencement of any grading or drainage work on-site.

Building Permits Division

14. Building permits are required and the project must conform with the California Code of Regulations, Title 24.

Department of Environmental Resources

- 15. The applicant should contact the Department of Environmental Resources (DER) regarding appropriate permitting requirements for hazardous materials and/or wastes. Applicant and/or occupants handling hazardous materials or generating hazardous wastes must notify the Department of Environmental Resources relative to the following (Calif. H&S, Division 20):
 - A. Requirements and fees for installing aboveground storage tanks holding petroleum substances (e.g. diesel, gasoline, waste oil, new oil, etc.).
 - B. Requirements for registering as a handler of hazardous materials in the County.
 - C. Submittal of an updated Hazardous Materials Business Plan to the California Electronic Reporting System (CERS) by handlers of materials in excess of 55 gallons, 500 pounds of a hazardous material, or of 200 cubic feet of compressed gas.
 - D. Generators of hazardous waste must notify the Department relative to the: (1) quantity of waste generated; (2) plans for reducing wastes generated; and (3) proposed waste disposal practices. Generators of hazardous waste must also use the CERS database to submit chemical and facility information to the DER.

Turlock Irrigation District

- 16. The owner/developer must apply for a facility change for any pole or electrical facility relocation. Facility changes are performed at developer's expense.
- 17. The District shall review and approve all maps and plans for the project prior to issuance of a building permit or grading permit. Any improvements to this property which impact irrigation facilities shall be subject to the District's approval and meet all District standards and specifications. If it is determined that irrigation facilities will be impacted, the applicant will need to provide irrigation improvement plans and enter into an Irrigation Improvements

DRAFT

Agreement for the required irrigation facility modifications.

18. The owner/developer shall contact Electrical Engineering regarding any new electrical services required as part of the project.

Regional Water Quality Control Board

19. Prior to increasing the herd or start of construction, the developer shall be responsible for contacting the California Regional Water Quality Control Board to determine if a Construction Storm Water General Permit, Industrial Storm Water General Permit, Clean Water Act Section 404 Permit, Limited Threat General NPDES Permit, NPDES Permit, Clean Water Act Section 401 Permit, or any other permit is required, and that the Waste Discharge Requirement (WDR) permits are complete.

San Joaquin Valley Air Pollution Control District

20. Any construction resulting from this project shall comply with standardized dust controls adopted by the San Joaquin Valley Air Pollution Control District (SJVAPCD) and may be subject to additional regulations/permits, as determined by the SJVAPCD.

Mitigation Measures

- 21. The following Best Management Practices shall be implemented as applicable: Positive drainage shall be included in project design and construction to ensure that excessive ponding does not occur. The design shall comply with Title 3, Division 2, Chapter 1, Article 22, Section 646.1 of the Food and Agriculture Code for construction and maintenance of dairy or facility surroundings, corrals, and ramps, as described below. Dirt or unpaved corrals, or unpaved lanes, shall not be located closer than 25 feet from the milking barn or closer than 50 feet from the milk house. Corral drainage must be provided. A paved (concrete or equivalent) ramp or corral shall be provided to allow the animals to enter and leave the milking barn. This paved area shall be curbed (minimum of 6 inches high and 6 inches wide) and sloped to a drain. Cow washing areas shall be paved (concrete or equivalent) and sloped to a drain. The perimeter of the area shall be constructed in a manner that will retain the wash water to a paved drained area. Paved access shall be provided to permanent feed racks, mangers, and water troughs. Water troughs shall be provided with: (1) a drain to carry the water from the corrals; and (2) pavement (concrete or equivalent) which is at least 10 feet wide at the drinking area. The cow standing platform at permanent feed racks shall be paved with concrete or equivalent for at least 10 feet back of the stanchion line. As unpaved areas are cleaned, depressions tend to form, allowing ponding and increased infiltration. Regular maintenance shall include filling of depressions. Personnel shall be taught the correct use of manure collection machines (wheel loaders or elevating scrapers).
- 22. The applicant shall comply with requirements of the approved Nutrient Management Plan (NMP) and Waste Management Plan (WMP) and implement Central Valley Regional Water Quality Control Board (CVRWQCB) requirements included in the individual Waste Discharge Requirements (WDR) for the proposed expansion. The application rates of liquid and/or solid manure identified within the NMP shall not exceed agronomic rates. Compliance shall be verified by the collection of nutrient samples for nitrogen, potassium, phosphorus, and salts prior to and during application periods to confirm agronomic rates within all portions of cropped areas receiving manure, and to protect water supplies.

- 23. The applicant shall comply with the permit requirements to protect surface waters and groundwater from salts in wastewater, in conformance with the Central Valley Regional Water Quality Control Board's (CVRWQCB) Resolution R5-2018-0034.
- 24. Groundwater monitoring of the on-site domestic and irrigation wells as required under the General Order and individual Waste Discharge Requirements (WDR) shall be completed by the dairy operator. Potential future groundwater monitoring wells may be sampled as required by the WDR or depending on the success of the regional representative monitoring program. A well monitoring schedule shall be incorporated into the WDR issued for the facility.
- 25. After project implementation and subsequent groundwater monitoring, if the dairy shows increased concentration in groundwater of constituents of concern, additional manure exportation, a reduction in herd size, or additional crop acres may be necessary to accommodate the proposed expansion. A new Report of Waste Discharge (ROWD) may be required by the Central Valley Regional Water Quality Control Board (CVRWQCB). The ROWD shall clearly demonstrate that the herd size will not constitute a threat to groundwater quality. If necessary, the CVRWQCB shall revise the WDR issued to the facility.

Please note: If Conditions of Approval/Development Standards are amended by the Planning Commission or Board of Supervisors, such amendments will be noted in the upper right-hand corner of the Conditions of Approval/Development Standards; new wording is in **bold**, and deleted wording will have a line through it.



DEPARTMENT OF PLANNING AND COMMUNITY DEVELOPMENT

1010 10TH Street, Suite 3400, Modesto, CA 95354 Planning Phone: (209) 525-6330 Fax: (209) 525-5911 Building Phone: (209) 525-6557 Fax: (209) 525-7759

CEQA INITIAL STUDY

Adapted from CEQA Guidelines APPENDIX G Environmental Checklist Form, Final Text, January 1, 2020

I. Project title:	Use Permit Application No. PLN2021-0056 -
-------------------	---

N&C Silveira Dairy – Hultberg Road

2. Lead agency name and address: Stanislaus County

1010 10th Street, Suite 3400 Modesto, CA 95354

3. Contact person and phone number: Teresa McDonald, Associate Planner

4. Project location: 6025 Hultberg Road, east of Washington Road,

north of the Merced County line, in the Turlock area. (APN: 057-017-006 and 057-017-007).

5. Project sponsor's name and address: Manny Sousa, Sousa Engineering

PO Box 1613 Oakdale, CA 95361

6. General Plan designation: Agriculture

7. Zoning: General Agriculture (A-2-40)

8. Description of project:

Request to expand an existing dairy facility located on 32.57± acres of a 40 acre parcel, in the General Agriculture (A-2-40) zoning district. The applicant proposes to expand the herd from 897 to 1,500 mature cows, which includes an increase of 600 milk and three dry cows. Additionally, the applicant proposes to increase support stock numbers by 40 for a total of 80 heifers, 15-24 months old. Proposed construction includes one new 32,480 square-foot animal housing structure within the existing dairy production area boundary. The applicant will also install a new mechanical manure separator, developing a concrete manure drying area at the northwest corner of the project site. The applicant anticipates an increase of 1,303 cubic feet of additional manure per day generated from the proposed herd expansion for a total of 3,183 cubic feet of manure per day. Nutrients produced from the herd will be utilized to fertilize irrigated cropland on parcels surrounding the existing dairy operation owned by the property owner. Hours of operation are 24-hours a day, seven days a week.

The 32.57 acre project site consists of a portion of one legal parcel identified by two assessor parcel numbers. The remaining 7.43± acres of the parcel located in Merced County is not included in the project. There is currently one single-family dwelling on-site occupied by the property owner. The proposed request is expected to increase the number of employees by one, for a total of nine employees on a maximum shift. No employee housing is proposed as part of this request. The applicant does not anticipate any customers or visitors on-site. The proposed request is expected to increase the number of feed truck trips from eight to 10 per week. The number of trips associated with the moving of heifers is expected to increase from seven to nine per week. The number of milk truck, tallow truck, and veterinary trips are not expected to increase as part of this request. The existing dairy facility is currently improved with 126,047± square feet of building space and approximately 8.5± acres of corrals, storage ponds, and feed storage. The project site is served by private well and septic system and has access to County-maintained Hultberg Road.

23 EXHIBIT D

- 9. Surrounding land uses and setting:
- 10. Other public agencies whose approval is required (e.g., permits, financing approval, or participation agreement.):

11. Attachments:

Confined animal facilities, orchards, irrigated cropland, and scattered single-family dwellings in all directions; the County of Merced is located directly to the south.

Stanislaus County Department of Public Works Stanislaus County Department of Environmental Resources

Central Valley Regional Water Quality Control Board

San Joaquin Valley Air Pollution Control District

- 1. Waste Management Plan prepared by Sousa Engineering, dated May 16, 2021
- 2. Nutrient Management Plan prepared by Sousa Engineering, dated May 25, 2021
- 3. Health Risk Assessment and Ambient Air Quality Analysis prepared by Trinity Consultants, dated February 2022

	ENTIALLY AFFECTED: led below would be potentially affected ficant Impact" as indicated by the check	
□Aesthetics	☐ Agriculture & Forestry Resources	☐ Air Quality
☐Biological Resources	☐ Cultural Resources	□ Energy
□Geology / Soils	☐ Greenhouse Gas Emissions	☐ Hazards & Hazardous Materials
☑ Hydrology / Water Quality	☐ Land Use / Planning	☐ Mineral Resources
□ Noise	☐ Population / Housing	☐ Public Services
☐ Recreation	☐ Transportation	☐ Tribal Cultural Resources
☐ Utilities / Service Systems	□ Wildfire	☐ Mandatory Findings of Significance
I find that although the proposed unless mitigated" impact an earlier document purmeasures based on the erepotentially significant epoced. I find that although the proposed unless mitigated" impact an earlier document purmeasures based on the ereport is required, but I find that although the proposed unless mitigated impact an earlier document purmeasures based on the ereport is required, but I find that although the proposed unless mitigated impact an earlier equired, but	oroposed project could have a significant in this case because revisions in the p . A MITIGATED NEGATIVE DECLARATION of the project MAY have a significant	nt effect on the environment, there will roject have been made by or agreed to DN will be prepared. effect on the environment, and an eart impact" or "potentially significant fect 1) has been adequately analyzed in 2) has been addressed by mitigation sheets. An ENVIRONMENTAL IMPACT rain to be addressed. effect on the environment, because all ately in an earlier EIR or NEGATIVE been avoided or mitigated pursuant to
Signature on File		2

EVALUATION OF ENVIRONMENTAL IMPACTS:

- 1) A brief explanation is required for all answers except "No Impact" answers that are adequately supported by the information sources a lead agency cites in the parentheses following each question. A "No Impact" answer is adequately supported if the referenced information sources show that the impact simply does not apply to projects like the one involved (e.g., the project falls outside a fault rupture zone). A "No Impact" answer should be explained where it is based on project-specific factors as well as general standards (e.g., the project will not expose sensitive receptors to pollutants, based on a project-specific screening analysis).
- 2) All answers must take account of the whole action involved, including off-site as well as on-site, cumulative as well as project-level, indirect as well as direct, and construction as well as operational impacts.
- 3) Once the lead agency has determined that a particular physical impact may occur, than the checklist answers must indicate whether the impact is potentially significant, less than significant with mitigation, or less than significant. "Potentially Significant Impact" is appropriate if there is substantial evidence that an effect may be significant. If there are one or more "Potentially Significant Impact" entries when the determination is made, an EIR is required.
- 4) "Negative Declaration: Less Than Significant With Mitigation Incorporated" applies where the incorporation of mitigation measures has reduced an effect from "Potentially Significant Impact" to a "Less Than Significant Impact." The lead agency must describe the mitigation measures, and briefly explain how they reduce the effect to a less than significant level (mitigation measures from Section XVII, "Earlier Analyses," may be cross-referenced).
- 5) Earlier analyses may be used where, pursuant to the tiering, program EIR, or other CEQA process, an effect has been adequately analyzed in an earlier EIR or negative declaration.

Section 15063(c)(3)(D). In this case, a brief discussion should identify the following:

- a) Earlier Analysis Used. Identify and state where they are available for review.
- b) Impacts Adequately Addressed. Identify which effects from the above checklist were within the scope of and adequately analyzed in an earlier document pursuant to applicable legal standards, and state whether such effects were addressed by mitigation measures based on the earlier analysis.
- c) Mitigation Measures. For effects that are "Less than Significant with Mitigation Measures Incorporated," describe the mitigation measures which were incorporated or refined from the earlier document and the extent to which they address site-specific conditions for the project.
- 6) Lead agencies are encouraged to incorporate into the checklist references to information sources for potential impacts (e.g., general plans, zoning ordinances). References to a previously prepared or outside document should, where appropriate, include a reference to the page or pages where the statement is substantiated.
- 7) Supporting Information Sources: A source list should be attached, and other sources used or individuals contacted should be cited in the discussion.
- 8) This is only a suggested form, and lead agencies are free to use different formats; however, lead agencies should normally address the questions from this checklist that are relevant to a project's environmental effects in whatever format is selected.
- 9) The explanation of each issue should identify:
 - a) the significant criteria or threshold, if any, used to evaluate each question; and
 - b) the mitigation measure identified, if any, to reduce the impact to less than significant.

ISSUES

I. AESTHETICS – Except as provided in Public Resources Code Section 21099, could the project:	Potentially Significant Impact	Less Than Significant With Mitigation Included	Less Than Significant Impact	No Impact
a) Have a substantial adverse effect on a scenic vista?			Χ	
b) Substantially damage scenic resources, including, but not limited to, trees, rock outcroppings, and historic buildings within a state scenic highway?			x	
c) In non-urbanized areas, substantially degrade the existing visual character or quality of public views of the site and its surroundings? (Public views are those that are experienced from publicly accessible vantage point). If the project is in an urbanized area, would the project conflict with applicable zoning and other regulations governing scenic quality?			X	
d) Create a new source of substantial light or glare which would adversely affect day or nighttime views in the area?			х	

Discussion: The site itself is not considered to be a scenic resource or unique scenic vista. The only scenic designation in the County is along I-5, which is not near the project site. As the site is already developed with a dairy facility, aesthetics associated with the project site are not anticipated to change as a result of this project. Standard conditions of approval will be added to this project to address glare and nightglow from any proposed on-site lighting.

Mitigation: None.

References: Application information; Stanislaus County Zoning Ordinance; the Stanislaus County General Plan; and Support Documentation¹.

II. AGRICULTURE AND FOREST RESOURCES: In determining whether impacts to agricultural resources are significant environmental effects, lead agencies may refer to the California Agricultural Land Evaluation and Site Assessment Model (1997) prepared by the California Department of Conservation as an optional model to use in assessing impacts on agriculture and farmland. In determining whether impacts to forest resources, including timberland, are significant environmental effects, lead agencies may refer to information compiled by the California Department of Forestry and Fire Protection regarding the state's inventory of forest land, including the Forest and Range Assessment Project and the Forest Legacy Assessment project; and forest carbon measurement methodology provided in Forest Protocols adopted by the California Air Resources Board Would the project:	Potentially Significant Impact	Less Than Significant With Mitigation Included	Less Than Significant Impact	No Impact
a) Convert Prime Farmland, Unique Farmland, or Farmland of Statewide Importance (Farmland), as shown on the maps prepared pursuant to the Farmland Mapping and Monitoring Program of the California Resources Agency, to non-agricultural use?			X	

b)	Conflict with existing zoning for agricultural use, or a Williamson Act contract?		X	
c)	Conflict with existing zoning for, or cause rezoning of, forest land (as defined in Public Resources Code section 12220(g)), timberland (as defined by Public Resources Code section 4526), or timberland zoned Timberland Production (as defined by Government Code section 51104(g))?			х
d)	Result in the loss of forest land or conversion of forest land to non-forest use?			x
е)	Involve other changes in the existing environment which, due to their location or nature, could result in conversion of Farmland, to non-agricultural use or conversion of forest land to non-forest use?		х	

Discussion: The applicant proposes to expand the herd of an existing dairy operation from 897 to 1,500 mature cows, which includes an increase of 600 milk and three dry cows. Additionally, the applicant proposes to increase support stock numbers by 40 for a total of 80 heifers, 15-24 months old. Proposed construction includes one new 32,480 square-foot animal housing structure within the existing dairy production area boundary. The applicant will also install a new mechanical manure separator, developing a concrete manure drying area at the northwest corner of the project site. The applicant anticipates an increase of 1,303 cubic feet of additional manure per day generated from the proposed herd expansion for a total of 3,183 cubic feet of manure per day. Nutrients produced from the herd will be utilized to fertilize irrigated cropland on parcels surrounding the existing dairy operation owned by the property owner. Surrounding land uses consist of confined animal facilities, cropland, orchards, and scattered single-family dwellings in all directions.

The Stanislaus County's Williamson Act Uniform Rules defines prime farmland as land that qualifies for rating as class I or class II in the Natural Resource Conservation Service land use capability classification, land which qualifies for rating of 80 through 100 in the Storie Index Rating, irrigated pasture land which supports livestock used for the production of food and fiber, or land planted with crops that gross \$800 per acre for three of the last five years. The USDA uses the class system for soils which ranges from I to VIII to score the capability of the soils for agricultural production, with Class I soils being the most productive and Class VIII soils being non-agricultural. The California Revised Storie Index is a rating system based on soil properties, including texture, steepness, and drainage, that dictate the potential for soils to be used for irrigated agricultural production in California. This rating system grades soils with an index rating between 81-100 to be excellent (Grade 1), 61-80 to be good (Grade 2), 41-60 to be fair (Grade 3), 21-40 to be poor (Grade 4), 11-20 to be very poor (Grade 5), and 10 or less to be nonagricultural (Grade 6). The project site is designated by the California Department of Conservation Farmland Mapping and Monitoring Program as Confined Animal Agriculture and Farmland of Statewide Importance. According to the California Department of Agriculture's Natural Resources Conservation Service's Soil Survey. the project site's soil is classified as being comprised 88.8%± Hilmar loamy sand, 0 to 1 percent slopes (HfA - California Revised Storie Index Rating: 68, Grade 2); and 11.2%± Hilmar loamy sand, 0 to 3 percent slopes (HgA - Storie Index Rating: 52, Grade 3). However, the site does qualify as prime agricultural land based on the site having irrigated land which supports livestock used for the production of food and fiber.

The Agricultural Element includes a requirement for an agricultural buffer to protect the long-term health of local agriculture by minimizing conflicts resulting from normal agricultural practices as a consequence of new or expanding uses approved in or adjacent to the A-2 (General Agriculture) zoning district. These guidelines apply to all new or expanding uses approved by discretionary permit in the A-2 zoning district or on a parcel adjoining the A-2 zoning district. However, dairies are considered to be a permitted agricultural use in the A-2 zoning district in Stanislaus County. Use permits are only processed for the expansion of dairy facilities when the Regional Water Quality Control Board (RWQCB) determines that Waste Discharge Requirements (WDRs) are required, which requires CEQA compliance. As dairies are a permitted use, an agricultural buffer is not required for this project. Additionally, the project site is currently enrolled under California Land Conservancy ("Williamson Act") Contract No. 78-3447. Uses requiring use permits that are approved on lands under California Land Conservation Contracts (Williamson Act Contracts) shall be consistent with all of the following principles of compatibility:

- 1. The use will not significantly compromise the long-term productive agricultural capability of the subject contracted parcel or parcels or on other contracted lands in the A-2 zoning district;
- 2. The use will not significantly displace or impair current or reasonably foreseeable agricultural operations on the subject contracted parcel or parcels or on other contracted lands in the A-2 zoning district; and
- 3. The use will not result in the significant removal of adjacent contracted land from agricultural or open-space use.

As a permitted agricultural use, the project is considered to be consistent with the Williamson Act Principals of Compatibility. The existing dairy facility utilizes a flush and scrape cleaning system and the requested expansion includes a new mechanical separator. The site is served by an on-site domestic well and private septic system. The attached Waste Management Plan (WMP) and Nutrient Management Plan (NMP) provide details on managing the expanded dairy cow stock. The nutrients produced by the herd will be utilized to fertilize approximately 63± farmable acres of irrigated cropland.

The Turlock Irrigation District responded stating they shall review and approve all plans and any improvements which impact irrigation facilities shall be subject to District standards and specifications.

The project will have no impact to forest land or timberland. The project does not appear to conflict with any agricultural activities in the area and/or lands enrolled in the Williamson Act. The project was referred to the Department of Conservation, and no response has been received to date.

Based on the specific features and design of this project, it does not appear this project will impact the long-term productive agricultural capability of surrounding contracted lands in the A-2 zoning district. There is no indication this project will result in the removal of adjacent contracted land from agricultural use.

Mitigation: None.

References: Application information; Referral response from the Turlock Irrigation District, dated November 16, 2021; USDA Natural Resource Conservation Service Web Soil Survey; USDA Soil Conservation Service Soil Survey of Eastern Stanislaus Area CA; California Farmland Mapping and Monitoring Program Data; Application Materials; Stanislaus County General Plan and Support Documentation¹.

III. AIR QUALITY: Where available, the significance criteria established by the applicable air quality management district or air pollution control district may be relied upon to make the following determinations Would the project:	Potentially Significant Impact	Less Than Significant With Mitigation Included	Less Than Significant Impact	No Impact
a) Conflict with or obstruct implementation of the applicable air quality plan?			x	
b) Result in a cumulatively considerable net increase of any criteria pollutant for which the project region is non-attainment under an applicable federal or state ambient air quality standard?			X	
c) Expose sensitive receptors to substantial pollutant concentrations?			x	
d) Result in other emissions (such as those odors adversely affecting a substantial number of people?			х	

Discussion: The proposed project is located within the San Joaquin Valley Air Basin (SJVAB) and, therefore, falls under the jurisdiction of the San Joaquin Valley Air Pollution Control District (SJVAPCD). In conjunction with the Stanislaus Council of Governments (StanCOG), the SJVAPCD is responsible for formulating and implementing air pollution control strategies. The SJVAPCD's most recent air quality plans are the 2007 PM10 (respirable particulate matter) Maintenance Plan, the 2008 PM2.5 (fine particulate matter) Plan, and the 2007 Ozone Plan. These plans establish a comprehensive air pollution control program leading to the attainment of state and federal air quality standards in the SJVAB, which has been classified

as "extreme non-attainment" for ozone, "attainment" for respirable particulate matter (PM-10), and "non-attainment" for PM 2.5, as defined by the Federal Clean Air Act.

This project requests to expand the herd from 897 to 1,500 mature cows and to increase support stock numbers by 40 for a total of 80 heifers, 15-24 months old. The existing dairy operation has been previously developed with areas for feed storage, waste containment, milking facility infrastructure, and utilities. Due to the proposed increases in animal units, this applicant is also requesting construction of one new 32,480 square-foot animal housing structure within the existing dairy production area boundary. The applicant will also install a new mechanical manure separator, developing a concrete manure drying area at the northwest corner of the project site. The applicant anticipates increasing employees from eight to nine employees on a maximum shift. The applicant does not anticipate any customers or visitors on-site. The proposed request is expected to increase the number of feed truck trips from eight to 10 per week. The number of trips associated with the moving of heifers is expected to increase from seven to nine per week. The number of milk truck, tallow truck, and veterinary trips are not expected to increase as part of this request.

A referral response was received from the SJVAPCD indicating that emissions resulting from construction and/or operation of the project may exceed the District's thresholds of significance for carbon monoxide (CO), oxides of nitrogen (NOx), reactive organic gases (ROG), oxides of sulfur (SOx), and particulate matter (PM10 and PM2.5). The SJVAPCD recommended that a more detailed preliminary review of the project be conducted for the project's construction and operational emissions. Further, the Air District recommended other potential air impacts related to Toxic Air Contaminants, Ambient Air Quality Standards, and Hazards and Odors be addressed. The SJVAPCD recommended the project be evaluated for potential health impacts to surrounding receptors (on-site and off-site) resulting from operational and multi-year construction Toxic Air Contaminants (TAC) emissions, and stated that a Health Risk Assessment should evaluate the risk associated with sensitive receptors in the area and mitigate any potentially significant risk to help limit emission exposure to sensitive receptors. The SJVAPCD also recommended the County evaluate heavy duty truck routing patterns to help limit emission exposure to sensitive receptors, reduce idling of heavy duty trucks, and utilize zero emission equipment.

The Air District response also indicated that the project is subject to District Rule 2010 (Permits Required) and Rule 2201 (New and Modified Stationary Source Review). The project may also be subject to the following rules: Regulation VIII, (Fugitive PM10 Prohibitions), Rule 4102 (Nuisance), Rule 4601 (Architectural Coatings), Rule 4641 (Cutback, Slow Cure, and Emulsified Asphalt, Paving and Maintenance Operations), Rule 4550 (Conservation Management Practices), and Rule 4570 (Confined Animal Facilities). In the event an existing building will be renovated, partially demolished or removed, the project may be subject to District Rule 4002 (National Emission Standards for Hazardous Air Pollutants). The project may be subject to other applicable District permits and rules, which must be met as part of the District's Authority to Construct (ATC) permitting process.

In response to the Air District comments, a Health Risk Assessment (HRA) and Ambient Air Quality Analysis (AAQA) were prepared by Trinity Consultants, dated February 2022. The HRA evaluated the potential risk to the population attributable to emissions of hazardous air pollutants from the proposed dairy expansion and the AAQA evaluated the criteria pollutants compared to the California and national ambient air quality standards. Emissions of hazardous air pollutants attributable to the proposed construction activities, animal movement, manure management, and on-site mobile sources were calculated using generally accepted emission factors and the California Emissions Estimator Model (CalEEMod). Construction emissions were evaluated assuming construction would occur within one phase and take approximately six months.

Construction equipment sources evaluated included diesel-fueled dozers, loaders, backhoes, excavators, graders, cranes, forklifts, generator sets, concrete/industrial saws, and welders. CalEEMod default equipment listing for general heavy industrial usages were utilized. Default horsepower, daily operating hours, and load factors were also used. Operational mobile sources include a diesel-fueled solids manure removal trucks, feed loading tractor, a bedding delivery tractor, and a feed delivery tractor. Other diesel-fueled sources that will not have an increase in usage as a result of the project are a scraping tractor, milk tankers, and commodity delivery trucks. There will also be emissions from the housing barns, milk barn, lagoons, solid manure storage, and land application areas associated with increased herd size.

The air dispersion model, which calculates the concentration of selected pollutants at specific downwind points such as residential or off-site workplace receptors, used for this HRA was the American Meteorological Society/Environmental Protection Agency Regulatory Model (AERMOD), which is the model recommended by the SJVAPCD. The construction activities, animal housing areas, milk barn, lagoons, solid manure storage and land application areas were modeled as area sources. A total of 257 off-site receptors of residences and workers were assessed in the HRA modeling.

Ambient air concentrations were predicted with dispersion modeling to arrive at a conservative estimate of increased individual carcinogenic risk that might occur as a result of continuous exposure over a 70-year lifetime. Similarly, concentrations of compounds with non-cancer adverse health effects were used to calculate health hazard indexes, which are the ratio of expected exposure to acceptable exposure. The Air District has set the level of significance for carcinogenic risk to twenty in one million and the maximum predicted cancer risk among the modeled receptors is 7.71 in one million. The level of significance for acute and chronic non-cancer risk is a hazard index of 1.0, and the maximum predicted acute and chronic non-cancer hazard index among the modeled receptors are 0.336 and 0.085, respectively. As both levels are below the SJVAPCD's level of significance, the potential health risk attributable to the proposed project is determined to be less than significant.

The Air District recommends that an AAQA be performed for all criteria pollutants when emissions of any criteria pollutant resulting from project construction or operational activities exceed the 100 pounds per day screening level, after compliance with Rule 9510 requirements (which does not apply to this project) and implementation of all enforceable mitigation measures. The proposed project's construction emissions were estimated to be 5.5 NOx, 5.46 CO, 0.01 SOx, 0.53 PM10, and 0.35 PM2.5 (pounds per day). Operational emissions were estimated to be 0.07 NOx, 0.66 CO, 0.002 Sox, -1.016 PM10, and -0.126 PM2.5 (pounds per day). The proposed project's construction and operational activities will not exceed 100 pounds per day of any criteria pollutant that has an ambient air quality standard. Therefore, the proposed project is considered less than significant for ambient air quality impacts.

The SJVAPCD reviewed the HRA/AAQA and had no comments. Impacts to air quality are anticipated to be less than significant.

Mitigation: None.

References: Application information; Referral response from the San Joaquin Valley Air Pollution Control District (SJVAPCD) dated November 17, 2021; Email response to HRA/AAQA from the SJVAPCD, dated March 30, 2022; San Joaquin Valley Air Pollution Control District - Regulation VIII Fugitive Dust/PM-10 Synopsis; www.valleyair.org; Health Risk Assessment (HRA) and Ambient Air Quality Analysis (AAQA), prepared by Trinity Consultants, dated February 2022; Stanislaus County General Plan and Support Documentation¹.

IV. BIOLOGICAL RESOURCES Would the project:	Potentially Significant Impact	Less Than Significant With Mitigation Included	Less Than Significant Impact	No Impact
a) Have a substantial adverse effect, either directly or through habitat modifications, on any species identified as a candidate, sensitive, or special status species in local or regional plans, policies, or regulations, or by the California Department of Fish and Game or U.S. Fish and Wildlife Service?			x	
b) Have a substantial adverse effect on any riparian habitat or other sensitive natural community identified in local or regional plans, policies, regulations, or by the California Department of Fish and Game or U.S. Fish and Wildlife Service?			х	
c) Have a substantial adverse effect on state or federally protected wetlands (including, but not limited to, marsh, vernal pool, coastal, etc.) through direct removal, filling, hydrological interruption, or other means?			x	

d) Interfere substantially with the movement of any native resident or migratory fish or wildlife species or with established native resident or migratory wildlife corridors, or impede the use of native wildlife nursery sites?	х
e) Conflict with any local policies or ordinances protecting biological resources, such as a tree preservation policy or ordinance?	x
f) Conflict with the provisions of an adopted Habitat Conservation Plan, Natural Community Conservation Plan, or other approved local, regional, or state habitat conservation plan?	х

Discussion: The project is located within the Hatch Quad of the California Natural Diversity Database (CNDDB). There are five species of animals which are state or federally listed, threatened, or identified as species of special concern within the Hatch California Natural Diversity Database Quad. These species include the following: Swainson's hawk, tricolored blackbird, green sturgeon - southern DPS, steelhead - Central Valley DPS, and western pond turtle. According to the CNDDB, none of the species have been sited within the project area. The swainson's hawk and tricolored blackbird have been sited approximately 1.3 and 1.5 miles east of the project site, respectively. The entire project site is developed or disturbed.

The project site is developed with an existing dairy and the area where the proposed construction will be located is already disturbed. There are no known Waters of the United States on-site. It does not appear that this project will result in impacts to endangered species or habitats, locally designated species, wildlife dispersal, or mitigation corridors as the site is disturbed and improved. The project is anticipated to have a less than significant impact to biological resources.

The project was referred to the California Department of Fish and Wildlife, and no comments have been received to date.

Mitigation: None.

References: Application information; California Department of Fish and Wildlife's Natural Diversity Database Quad Species List; California Department of Fish and Wildlife's Natural Diversity Database spatial data for element occurrences; Stanislaus County General Plan and Support Documentation¹.

V. CULTURAL RESOURCES Would the project:	Potentially Significant Impact	Less Than Significant With Mitigation Included	Less Than Significant Impact	No Impact
 a) Cause a substantial adverse change in the significance of a historical resource pursuant to in § 15064.5? 			x	
b) Cause a substantial adverse change in the significance of an archaeological resource pursuant to § 15064.5?			x	
c) Disturb any human remains, including those interred outside of formal cemeteries?			х	

Discussion: As this project is not a General Plan Amendment it was not referred to the tribes listed with the Native American Heritage Commission (NAHC), in accordance with SB 18. Tribal notification of the project was not referred to any tribes in conjunction with AB 52 requirements, as Stanislaus County has not received any requests for consultation from the tribes listed with the NAHC. It does not appear that this project will result in significant impacts to any archaeological or cultural resources. The project site is already developed and the proposed construction is within the area which has already been disturbed. However, standard conditions of approval regarding the discovery of cultural resources during the construction process will be added to the project.

Mitigation: None.

References: Application information; Stanislaus County General Plan and Support Documentation¹.

VI. ENERGY Would the project:	Potentially Significant Impact	Less Than Significant With Mitigation Included	Less Than Significant Impact	No Impact
a) Result in potentially significant environmental impact due to wasteful, inefficient, or unnecessary consumption of energy resources, during project construction or operation?			х	
b) Conflict with or obstruct a state or local plan for renewable energy or energy efficiency?			х	

Discussion: The CEQA Guidelines Appendix F states that energy consuming equipment and processes, which will be used during construction or operation such as: energy requirements of the project by fuel type and end use, energy conservation equipment and design features, energy supplies that would serve the project, and total estimated daily vehicle trips to be generated by the project, and the additional energy consumed per trip by mode, which shall be taken into consideration when evaluating energy impacts. Additionally, the project's compliance with applicable state or local energy legislation, policies, and standards must be considered.

This project requests to expand the herd from 897 to 1,500 mature cows and to increase support stock numbers by 40 for a total of 80 heifers, 15-24 months old. The existing dairy operation has been previously developed with areas for feed storage, waste containment, milking facility infrastructure, and utilities. Due to the proposed increases in animal units, this applicant is also requesting construction of one new 32,480 square-foot animal housing structure within the existing dairy production area boundary. The applicant will also install a new mechanical manure separator, developing a concrete manure drying area at the northwest corner of the project site. All construction activities shall be in compliance with all SJVAPCD regulations and with Title 24, Green Building Code, which includes energy efficiency requirements.

Energy consuming equipment and processes include equipment, trucks, and the employee and customer vehicles. These activities would not significantly increase Vehicle Miles Traveled (VMT), due to the number of vehicle trips not exceeding a total of 110 vehicle trips per day. The applicant anticipates increasing employees from eight to nine employees on a maximum shift. The applicant does not anticipate any customers or visitors on-site. The proposed request is expected to increase the number of feed truck trips from eight to 10 per week. The number of trips associated with the moving of heifers is expected to increase from seven to nine per week. The number of milk truck, tallow truck, and veterinary trips are not expected to increase as part of this request. Additionally, the trucks are the main consumers of energy associated with this project but shall be required to meet all Air District regulations, including rules and regulations that increase energy efficiency for heavy trucks. Consequently, emissions would be minimal. Therefore, consumption of energy resources would be less-than significant without mitigation for the proposed project.

A referral response was received from the SJVAPCD indicating that emissions resulting from construction and/or operation of the project may exceed the District's thresholds of significance for carbon monoxide (CO), oxides of nitrogen (NOx), reactive organic gases (ROG), oxides of sulfur (SOx), (PM10), and particulate matter. The SJVAPCD recommended that a more detailed preliminary review of the project be conducted for the project's construction and operational emissions.

Construction and operational emissions were analyzed with the California Emissions Estimator Model (CalEEMOD), by Trinity Consultants, dated February 16, 2022. The analysis evaluated construction and operational ROG, NOx, CO, SO2, PM10, PM2.5, CO2, CH4, and N2O emissions. CalEEMod default equipment listing for general heavy industrial usages were utilized. Default horse power, daily operating hours, and load factors were also used. Operational mobile sources include a diesel-fueled solids manure removal trucks, feed loading tractor, a bedding delivery tractor, and a feed delivery tractor. Other diesel-fueled sources that will not have an increase in usage as a result of the project are manure scraping tractors, milk tankers, and commodity delivery trucks. The actual total construction activities were estimated to be six months. The analysis found the average daily emissions for construction and operational activities associated with this

project would not exceed 100 pounds per day for any criteria pollutant that has an ambient air quality standard and therefore are below the Air District's thresholds of significance.

Impacts to energy are considered to be less than significant.

Mitigation: None.

References: Application information; Referral response from the San Joaquin Valley Air Pollution Control District (SJVAPCD) dated November 17, 2021; Email response to HRA/AAQA from the SJVAPCD, dated March 30, 2022; Health Risk Assessment (HRA) and Ambient Air Quality Analysis (AAQA), prepared by Trinity Consultants, dated February 2022; CEQA Guidelines; Title 16 of County Code; CA Building Code; Governor's Office of Planning and Research Technical Advisory, December 2018; Stanislaus County General Plan and Support Documentation¹.

VII. GEOLOGY AND SOILS Would the project:	Potentially Significant Impact	Less Than Significant With Mitigation Included	Less Than Significant Impact	No Impact
 a) Directly or indirectly cause potential substantial adverse effects, including the risk of loss, injury, or death involving: 			x	
i) Rupture of a known earthquake fault, as delineated on the most recent Alquist-Priolo Earthquake Fault Zoning Map issued by the State Geologist for the area or based on other substantial evidence of a known fault? Refer to Division of Mines and Geology Special Publication 42.			х	
ii) Strong seismic ground shaking?			Х	
iii) Seismic-related ground failure, including liquefaction?			Х	
iv) Landslides?			Х	
b) Result in substantial soil erosion or the loss of topsoil?			Х	
c) Be located on a geologic unit or soil that is unstable, or that would become unstable as a result of the project, and potentially result in on- or off-site landslide, lateral spreading, subsidence, liquefaction or collapse?			х	
d) Be located on expansive soil, as defined in Table 18- 1-B of the Uniform Building Code (1994), creating substantial direct or indirect risks to life or property?			Х	
e) Have soils incapable of adequately supporting the use of septic tanks or alternative waste water disposal systems where sewers are not available for the disposal of waste water?			Х	
f) Directly or indirectly destroy a unique paleontological resource or site or unique geologic feature?			X	

Discussion: The USDA Natural Resources Conservation Service's Eastern Stanislaus County Soil Survey indicates that the property is comprised of 88.8%± Hilmar loamy sand, 0 to 1 percent slopes (HfA); and 11.2%± Hilmar loamy sand, 0 to 3 percent slopes (HgA). As contained in Chapter 5 of the General Plan Support Documentation, the areas of the County subject to significant geologic hazard are located in the Diablo Range, west of Interstate 5; however, as per the California Building Code, all of Stanislaus County is located within a geologic hazard zone (Seismic Design Category D, E, or F) and

a soils test may be required at building permit application. Results from the soils test will determine if unstable or expansive soils are present. If such soils are present, special engineering of the structure will be required to compensate for the soil deficiency. Any structures resulting from this project will be designed and built according to building standards appropriate to withstand shaking for the area in which they are constructed. An early consultation referral response received from the Department of Public Works indicated that a grading, drainage, and erosion/sediment control plan for the project will be required, subject to Public Works review and Standards and Specifications. While the Department of Environmental Resources (DER) responded with no comment, any addition or expansion of a septic tank or alternative waste water disposal system would require the approval of the DER through the building permit process, which also takes soil type into consideration within the specific design requirements.

The project site is not located near an active fault or within a high earthquake zone. Landslides are not likely due to the flat terrain of the area.

DER, Public Works, and the Building Permits Division review and approve any building or grading permit to ensure their standards are met. Conditions of approval regarding these standards will be applied to the project. Impacts associated with geology and soils are considered to be less than significant.

Mitigation: None.

References: Application information; Email from the Department of Environmental Resources (DER), dated November 12, 2021; Referral response from the Stanislaus County Department of Public Works dated October 27, 2021; Stanislaus County General Plan and Support Documentation¹.

VIII. GREENHOUSE GAS EMISSIONS Would the project:	Potentially Significant Impact	Less Than Significant With Mitigation Included	Less Than Significant Impact	No Impact
a) Generate greenhouse gas emissions, either directly or indirectly, that may have a significant impact on the environment?			х	
b) Conflict with an applicable plan, policy or regulation adopted for the purpose of reducing the emissions of greenhouse gases?			х	

Discussion: This project requests to expand the herd from 897 to 1,500 mature cows, which includes an increase of 600 milk and three dry cows. Additionally, the applicant proposes to increase support stock numbers by 40 for a total of 80 heifers, 15-24 months old. The existing dairy operation has been previously developed with areas for feed storage, waste containment, milking facility infrastructure, and utilities. Due to the proposed increases in animal units, this applicant is also requesting construction of one new 32,480 square-foot animal housing structure within the existing dairy production area boundary and installation of a new mechanical manure separator, developing a concrete manure drying area at the northwest corner of the project site. The applicant anticipates increasing employees from eight to nine on a maximum shift. There will be a maximum total of 20 truck trips per week (for feed deliveries, the moving of heifers, and tallow), which is an increase of four weekly truck trips. Daily truck trips associated with milk pick up are staying the same at two. There will be a maximum total 10 automobile trips per day (anticipated inbound and outbound trips by employees and one weekly veterinary trip), which is an increase of one daily automobile trip.

The principal Greenhouse Gasses (GHGs) are carbon dioxide (CO2), methane (CH4), nitrous oxide (N2O), sulfur hexafluoride (SF6), perfluorocarbons (PFCs), hydrofluorocarbons (HFCs), and water vapor (H2O). CO2 is the reference gas for climate change because it is the predominant greenhouse gas emitted. To account for the varying warming potential of different GHGs, GHG emissions are often quantified and reported as CO2 equivalents (CO2e). In 2006, California passed the California Global Warming Solutions Act of 2006 (Assembly Bill [AB] No. 32), which requires the California Air Resources Board (ARB) design and implement emission limits, regulations, and other measures, such that feasible and cost-effective statewide GHG emissions are reduced to 1990 levels by 2020. Two additional bills, SB350 and SB32, were passed in 2015 further amending the states Renewables Portfolio Standard (RPS) for electrical generation and amending the reduction targets to 40% of 1990 levels by 2030.

Under its mandate to provide local agencies with assistance in complying with CEQA in climate change matters, the SJVAPCD developed its Guidance for Valley Land-Use Agencies in Addressing GHG Emissions Impacts for New Projects under CEQA. As a general principal to be applied in determining whether a proposed project would be deemed to have a less-than significant impact on global climate change, a project must be in compliance with an approved GHG emission reduction plan that is supported by a CEQA-compliant environmental document or be determined to have reduced or mitigated GHG emissions by 29 percent relative to Business-As-Usual conditions, consistent with GHG emission reduction targets established in ARB's Scoping Plan for AB 32 implementation. The SJVAPCD guidance is intended to streamline the process of determining if project specific GHG emissions would have a significant effect. The proposed approach relies on the use of performance-based standards and their associated pre-quantified GHG emission reduction effectiveness (Best Performance Standards, or BPS). Establishing BPS is intended to help project proponents, lead agencies, and the public by proactively identifying effective, feasible mitigation measures. Emission reductions achieved through implementation of BPS would be pre-quantified, thus reducing the need for project specific quantification of GHG emissions.

A referral response was received from the SJVAPCD indicating that emissions resulting from construction and/or operation of the project may exceed the District's thresholds of significance for carbon monoxide (CO), oxides of nitrogen (NOx), reactive organic gases (ROG), oxides of sulfur (SOx), (PM10), and particulate matter. The SJVAPCD recommended that a more detailed preliminary review of the project be conducted for the project's construction and operational emissions.

Construction and operational emissions were analyzed with the California Emissions Estimator Model (CalEEMOD), by Trinity Consultants, dated February 16, 2022. The analysis evaluated construction and operational ROG, NOx, CO, SO2, PM10, PM2.5, CO2, CH4, and N2O emissions. CalEEMod default equipment listing for general heavy industrial usages were utilized. Default horsepower, daily operating hours, and load factors were also used. Operational mobile sources include a diesel-fueled solids manure removal trucks, feed loading tractor, a bedding delivery tractor, and a feed delivery tractor. Other diesel-fueled sources that will not have an increase in usage as a result of the project are manure scraping tractors, milk tankers, and commodity delivery trucks. The actual total construction activities were estimated to be six months. The analysis found the average daily emissions for construction and operational activities associated with this project would not exceed 100 pounds per day for any criteria pollutant that has an ambient air quality standard and therefore are below the Air District's thresholds of significance.

The Air District response also indicated that the project is subject to District Rule 2010 (Permits Required) and Rule 2201 (New and Modified Stationary Source Review). The project may also be subject to the following rules: Regulation VIII, (Fugitive PM10 Prohibitions), Rule 4102 (Nuisance), Rule 4601 (Architectural Coatings), Rule 4641 (Cutback, Slow Cure, and Emulsified Asphalt, Paving and Maintenance Operations), Rule 4550 (Conservation Management Practices), and Rule 4570 (Confined Animal Facilities). In the event an existing building will be renovated, partially demolished or removed, the project may be subject to District Rule 4002 (National Emission Standards for Hazardous Air Pollutants). The project may be subject to other applicable District permits and rules, which must be met as part of the District's Authority to Construct (ATC) permitting process.

The 2016 California Green Building Standards Code (CALGreen Code) went into effect on January 1, 2017, and includes mandatory provisions applicable to all new residential, commercial, and school buildings. The intent of the CALGreen Code is to establish minimum statewide standards to significantly reduce the greenhouse gas emissions from new construction. The Code includes provisions to reduce water use, wastewater generation, and solid waste generation. It is the intent of the CALGreen Code that buildings constructed pursuant to the Code achieve at least a 15 percent reduction in energy usage when compared to the state's mandatory energy efficiency standards contained in Title 24. The Code also sets limits on VOCs (volatile organic compounds) and formaldehyde content of various building materials, architectural coatings, and adhesives. With the requirements of meeting the Title 24, Green Building Code energy impacts from the project are considered to be less-than significant. A condition of approval will be added to this project to address compliance with Title 24, Green Building Code, which includes energy efficiency requirements.

Impacts associated with greenhouse gas emissions are expected to have a less than significant impact.

Mitigation: None.

References: Application information; Referral response from the San Joaquin Valley Air Pollution Control District (SJVAPCD), dated November 17, 2021; Email from the SJVAPCD, dated March 30, 2022; Health Risk Assessment (HRA)

and Ambient Air Quality Analysis (AAQA), prepared by Trinity Consultants, dated February 2022; Stanislaus County General Plan and Support Documentation¹.

IX. HAZARDS AND HAZARDOUS MATERIALS Would the project:	Significant Impact	Less Than Significant With Mitigation Included	Less Than Significant Impact	No Impact
a) Create a significant hazard to the public or the environment through the routine transport, use, or disposal of hazardous materials?			X	
b) Create a significant hazard to the public or the environment through reasonably foreseeable upset and accident conditions involving the release of hazardous materials into the environment?			X	
c) Emit hazardous emissions or handle hazardous or acutely hazardous materials, substances, or waste within one-quarter mile of an existing or proposed school?			X	
d) Be located on a site which is included on a list of hazardous materials sites compiled pursuant to Government Code Section 65962.5 and, as a result, would it create a significant hazard to the public or the environment?			x	
e) For a project located within an airport land use plan or, where such a plan has not been adopted, within two miles of a public airport or public use airport, would the project result in a safety hazard or excessive noise for people residing or working in the project area?			Х	
f) Impair implementation of or physically interfere with an adopted emergency response plan or emergency evacuation plan?			X	
g) Expose people or structures, either directly or indirectly, to a significant risk of loss, injury or death involving wildland fires?			Х	

Discussion: According to the Waste Management Plan (WMP), the following chemicals are utilized during the milking process: 250 gallons of iodine /teat dip, 75 gallons of acid, and 150 gallons of CIP detergent per year. Chemicals and other contaminants handled at the facility will not be disposed of in any manure or process wastewater, storm water storage, or treatment system unless specifically designed to treat such chemicals and other contaminants. The County Department of Environmental Resources (DER) is responsible for overseeing hazardous materials. This project was referred to the Department of Environmental Resources – Hazardous Materials Division who responded that the applicant should contact DER for any appropriate permitting requirements for hazardous materials and/or wastes. This will be added as a condition of approval to the project. Pesticide exposure is a risk in areas located in the vicinity of agriculture. Sources of exposure include contaminated groundwater from drift from spray applications. Application of sprays is strictly controlled by the Agricultural Commissioner and can only be accomplished after first obtaining permits.

Animal waste resulting from daily operations will be managed through Waste and Nutrient Management Plans, which were reviewed by the Central Valley Regional Water Quality Control Board (CVRWQCB).

The project site is not listed on the EnviroStor database managed by the CA Department of Toxic Substances Control or within the vicinity of any airport. The site is located in a Local Responsibility Area (LRA) for fire protection, and is served by Mountain View Fire Protection District. The project was referred to the District, and no comments have been received to date. The project was referred to the Environmental Review Committee (ERC), which responded with no comments. The

project site is not within the vicinity of any airstrip or wildlands. No significant impacts associated with hazards or hazardous materials are anticipated to occur as a result of the proposed project.

Mitigation: None.

References: Application information; Department of Toxic Substances Control's data management system (EnviroStar); Referral response from Stanislaus County Environmental Review Committee dated November 10, 2021; Referral response from the Department of Environmental Resources Hazardous Materials Division, dated November 2, 2021; Stanislaus County General Plan and Support Documentation¹.

X. HYDROLOGY AND WATER QUALITY Would the project:	Potentially Significant Impact	Less Than Significant With Mitigation Included	Less Than Significant Impact	No Impact
 a) Violate any water quality standards or waste discharge requirements or otherwise substantially degrade surface or ground water quality? 		х		
b) Substantially decrease groundwater supplies or interfere substantially with groundwater recharge such that the project may impede sustainable groundwater management of the basin?			X	
c) Substantially alter the existing drainage pattern of the site or area, including through the alteration of the course of a stream or river or through the addition of impervious surfaces, in a manner which would:			x	
 i) result in substantial erosion or siltation on- or off-site; 			х	
ii) substantially increase the rate of amount of surface runoff in a manner which would result in flooding on- or off-site.			X	
iii) create or contribute runoff water which would exceed the capacity of existing or planned stormwater drainage systems or provide substantial additional sources of polluted runoff; or			x	
iv) impede or redirect flood flows?			Х	
d) In flood hazard, tsunami, or seiche zones, risk release of pollutants due to project inundation?			х	
e) Conflict with or obstruct implementation of a water quality control plan or sustainable groundwater management plan?			x	

Discussion: Dairies pose a number of potential risks to water quality, primarily related to the amount of manure and wastewater that they generate. Manure and wastewater from animal confinement facilities can contribute pollutants such as nutrients (nitrogen), ammonia, phosphorus, organic matter, sediments, pathogens, hormones, antibiotics, and total dissolved solids (salts). These pollutants, if uncontrolled, can cause several types of water quality impacts, including contamination of drinking water, interference with irrigation systems, and impairment of surface water and groundwater quality. Federal, state, and local regulations have been implemented to protect the quality of surface water and groundwater resources. The primary federal laws for protection of water quality are the Clean Water Act (CWA) and the Safe Drinking Water Act (SDWA). Federal and state regulations based on this underlying legislation range from establishing maximum contaminant levels to setting antidegradation policies.

The primary regulatory program for implementing water quality standards is the federal National Pollutant Discharge Elimination System (NPDES) Program. The United States Environmental Protection Agency (EPA) has delegated NPDES

enforcement and administration to the State of California Regional Water Quality Control Board (RWQCB). The Central Valley RWQCB (CVRWQCB) administers the federal NPDES program for dairies within Stanislaus County. The CVRWQCB adopted the General Waste Discharge Requirements and General NPDES Permit for Existing Milk Cow Dairy Concentrated Animal Feeding Operations (CAFO) within the Central Valley Region, Revised Order No. R5-2011-0091, in December 2011. The CAFO Order serves as a NPDES permit. Under the CAFO Order, owners and operators ("dischargers") of dairies are required to apply for and receive an NPDES permit if the dairy is an operation that stables or confines 700 or more mature dairy cows, whether milked or dry (a Large CAFO) and the operator discharges, or proposes to discharge, pollutants to the waters of the United States. This project is a request to expand the number of combined milk and dry cows from 897 to 1,500 mature cows; and to increase support stock numbers by 40 for a total of 80 heifers, 15-24 months old. The total number of animals is to increase by 643. The CAFO Order was written to follow the format of the 2007 General Order for Existing Milk Cow Dairies and Individual Waste Discharge Requirements as closely as possible, while incorporating requirements of the Federal CAFO rule.

Large CAFOs are required to prepare and implement a Nutrient Management Plan (NMP) and Waste Management Plan (WMP) which describe the regulatory requirements for the facility, and together they serve as the primary tool to prevent groundwater contamination and to establish best management practices (BMP) for dairy waste management. The General Order establishes a schedule for dischargers to develop and implement their WMP and NMP, and requires them to make facility modifications as necessary to protect surface water, improve storage capacity, and improve the facility's nitrogen balance before all infrastructure changes are completed. In addition, BMPs intended to minimize surface water discharges and subsurface discharges at dairies are required.

The WMP and NMP were reviewed by CVRWQCB staff to determine if the amount of wastewater generated was in accordance with the standards outlined in the General Order and whether new individual WDRs are needed. The purpose of review of these plans and compliance with the General Order is to ensure that approved plans are designed and implemented to ensure that the impact of animal waste on surface and groundwater quality is minimized and poses a less than significant impact on water quality. According to the WMP, the total process wastewater generated daily will be 42,135 gallons per day under normal precipitation. The existing and required storage capacities were calculated to be 5,009,771 and 4,075,899 gallons, respectively. CVRWQCB staff is responsible for determining that the aforementioned plans are compliant with the General Order and that the existing lagoons are adequately sized to handle any additional waste resulting from the reorganization.

In May 2018, the CVRWQCB approved new Salt and Nitrate Control Programs. The Nitrate Control Program was developed to address widespread nitrate pollution in the Central Valley. The Board identified areas, referred to as Priority 1 and Priority 2 basins, where nitrates pose a high risk based on the presence of nitrates in groundwater that is being used for drinking water. The site is located within the Turlock Subbasin, which was included in one of these priority areas. Most nitrates in the Turlock Subbasin groundwater is from anthropogenic sources, such as nitrogen fertilizer, feedlot and dairy drainage, septic systems, or wastewater drainage. Nitrate concentrations are generally highest at shallow depths in the unconfined aquifer system, but can reach deeper portions of aquifers by downward vertical hydraulic gradients, which can be exacerbated by pumping, or by intra-borehole flow through wells screened at multiple aquifer depths. During Water Year (WY) 2021, nitrate concentrations ranged from ND to 159 mg/L. In total, 92 wells (28.9% of all wells) had baseline values that are greater than the 10 mg/L MT, and the maximum nitrate concentration was measured during WY 2021 for 52 of these wells. The average of all nitrate baseline values was 11.7 mg/L, and the median was 7.5 mg/L. Elevated nitrate concentrations are observed primarily in the Western Principal Aquifers and in the western portion of the Eastern Principal Aquifer. Of the 198 wells in the Western Principal Aquifers, 70 have baseline values greater than the MT. Of the 166 wells in the Eastern Principal Aquifer than the Western Lower Principal Aquifer.

An email provided by CVRWQCB dated February 18, 2022 stated the NMP is in agreement with the current Dairy General Order; however, data collected by the Central Valley Dairy Representative Monitoring Program (CVDRMP) has indicated that these nutrient management practices are not sufficient to prevent the pollution of groundwater from cropland. CVRWQCB is placing the review of all NMP & WMP on hold and operators are to proceed at their own discretion; therefore, the proposed project could result in degradation of groundwater resources. The CVRWQCB suggested the CAFO enrolls in the Central Valley Dairy Representative Monitoring Program (CVDRMP) to meet the requirements for groundwater monitoring, and the subject CAFO is already enrolled. While the proposed dairy expansion is not anticipated to increase the potential for impacts to groundwater quality, because elevated nitrate levels have been observed from agricultural operations in general in the Central Valley, mitigation measures have been incorporated into the project requiring

implementation of BMPs, compliance with their WMP and NMP, compliance with the permit requirements to protect surface waters and groundwater from salts in wastewater, in conformance with the Central Valley Regional Water Quality Control Board's (CVRWQCB) Resolution R5-2018-0034, and well monitoring. With mitigation in place impacts to hydrology and water quality are considered to be less than significant.

Stanislaus County adopted a Groundwater Ordinance in November 2014 (Chapter 9.37 of the County Code, hereinafter, the "Ordinance") that codifies requirements, prohibitions, and exemptions intended to help promote sustainable groundwater extraction in unincorporated areas of the County. The Ordinance prohibits the unsustainable extraction of groundwater and makes issuing permits for new wells, which are not exempt from this prohibition, discretionary. For unincorporated areas covered in an adopted GSP pursuant to SGMA, the County can require holders of permits for wells it reasonably concludes, are withdrawing groundwater unsustainably to provide substantial evidence that continued operation of such wells does not constitute unsustainable extraction and has the authority to regulate future groundwater extraction. The project site utilizes an existing septic system and on-site well and no additional septic systems or wells are included in the request. The project was referred to the Department of Environmental Resources and Environmental Review Committee, who had no comments regarding impacts to water. Any future proposals for new wells will be subject to review under the County's Groundwater Ordinance and Well Permitting Program.

The Sustainable Groundwater Management Act (SGMA) was passed in 2014 with the goal of ensuring the long-term sustainable management of California's groundwater resources. SGMA requires agencies throughout California to meet certain requirements including forming Groundwater Sustainability Agencies (GSA), developing Groundwater Sustainability Plans (GSP), and achieving balanced groundwater levels within 20 years. The site is located in the West Turlock Subbasin covered by the West Turlock Subbasin GSA. The West Turlock Subbasin GSA (consisting of 12 public agencies) and the East Turlock Subbasin GSA (five agencies) are jointly developing a single GSP to manage groundwater sustainably through at least 2042. The West Turlock Subbasin Groundwater Sustainability Agency (GSA) and the East Turlock Subbasin GSA submitted the Groundwater Sustainability Plan (GSP) to California's Department of Water Resources (DWR) on January 28, 2022. DWR has posted the final GSP on its website and is in the process of adopting the final plan. The GSAs jointly prepared this first annual report for the Turlock Subbasin addressing groundwater and surface water conditions during Water Year (WY) 2021 and submitted the report to DWR. Total groundwater extractions in the Turlock Subbasin during WY 2021 were approximately 557,200 AFY. This total is based on both direct measurements by local water agencies and estimates. During WY 2021, agricultural groundwater extraction accounts for 92% (513,800 AFY) of the total pumping in the Turlock Subbasin, while urban groundwater extraction accounts for the remaining 8% (43,400 AFY). The proposed dairy expansion would be subject to the requirements of the GSP for the region, when adopted, which would further minimize impacts to groundwater supplies.

Areas subject to flooding have been identified in accordance with the Federal Emergency Management Act (FEMA). Runoff is not considered an issue because of several factors which limit the potential impact. These factors include a relative flat terrain of the subject site and relatively low rainfall intensities. Areas subject to flooding have been identified in accordance with the Federal Emergency Management Act (FEMA). The project site is located in FEMA Flood Zone X, which includes areas determined to be outside the 0.2% annual chance floodplains. As such, flooding is not considered to be an issue with respect to this project. Flood zone requirements will be addressed by the Building Permits Division during the building permit application process. The Stanislaus County Department of Public Works has reviewed the project and is requiring a grading, drainage, and erosion/sediment control plan for any on-site work that will alter the building footprint for the site. Consequently, run-off associated with the construction of any new structure will be reviewed as part of the overall building permit review process.

Impacts to hydrology and water quality are considered to be less-than significant with mitigation.

Mitigation:

1. The following Best Management Practices shall be implemented as applicable: Positive drainage shall be included in project design and construction to ensure that excessive ponding does not occur. The design shall comply with Title 3, Division 2, Chapter 1, Article 22, Section 646.1 of the Food and Agriculture Code for construction and maintenance of dairy or facility surroundings, corrals, and ramps, as described below. Dirt or unpaved corrals, or unpaved lanes, shall not be located closer than 25 feet from the milking barn or closer than 50 feet from the milk house. Corral drainage must be provided. A paved (concrete or equivalent) ramp or corral shall be provided to allow the animals to enter and leave the milking barn. This paved area shall be curbed

(minimum of 6 inches high and 6 inches wide) and sloped to a drain. Cow washing areas shall be paved (concrete or equivalent) and sloped to a drain. The perimeter of the area shall be constructed in a manner that will retain the wash water to a paved drained area. Paved access shall be provided to permanent feed racks, mangers, and water troughs. Water troughs shall be provided with: (1) a drain to carry the water from the corrals; and (2) pavement (concrete or equivalent) which is at least 10 feet wide at the drinking area. The cow standing platform at permanent feed racks shall be paved with concrete or equivalent for at least 10 feet back of the stanchion line. As unpaved areas are cleaned, depressions tend to form, allowing ponding and increased infiltration. Regular maintenance shall include filling of depressions. Personnel shall be taught the correct use of manure collection machines (wheel loaders or elevating scrapers).

- 2. The applicant shall comply with requirements of the approved Nutrient Management Plan (NMP) and Waste Management Plan (WMP) and implement Central Valley Regional Water Quality Control Board (CVRWQCB) requirements included in the individual Waste Discharge Requirements (WDR) for the proposed expansion. The application rates of liquid and/or solid manure identified within the NMP shall not exceed agronomic rates. Compliance shall be verified by the collection of nutrient samples for nitrogen, potassium, phosphorus, and salts prior to and during application periods to confirm agronomic rates within all portions of cropped areas receiving manure, and to protect water supplies.
- The applicant shall comply with the permit requirements to protect surface waters and groundwater from salts in wastewater, in conformance with the Central Valley Regional Water Quality Control Board's (CVRWQCB) Resolution R5-2018-0034.
- 4. Groundwater monitoring of the on-site domestic and irrigation wells as required under the General Order and individual Waste Discharge Requirements (WDR) shall be completed by the dairy operator. Potential future groundwater monitoring wells may be sampled as required by the WDR or depending on the success of the regional representative monitoring program. A well monitoring schedule shall be incorporated into the WDR issued for the facility.
- 5. After project implementation and subsequent groundwater monitoring, if the dairy shows increased concentration in groundwater of constituents of concern, additional manure exportation, a reduction in herd size, or additional crop acres may be necessary to accommodate the proposed expansion. A new Report of Waste Discharge (ROWD) may be required by the Central Valley Regional Water Quality Control Board (CVRWQCB). The ROWD shall clearly demonstrate that the herd size will not constitute a threat to groundwater quality. If necessary, the CVRWQCB shall revise the WDR issued to the facility.

References: Application information; Referral response from the Department of Public Works, October 27, 2021; Email from the Department of Environmental Resources (DER), dated November 12, 2021; Referral response from the Environmental Review Committee, dated November 10, 2021; Email from the Central Valley Regional Water Quality Control Board (CVRWQCB), dated February 18, 2022; West Turlock Subbasin and East Turlock Subbasin Groundwater Sustainability Agencies (GSAs) Turlock Subbasin Groundwater Sustainability Plan (GSP) First Annual Report Water Year 2021; Valley Water Collaborative Interactive Ambient Nitrate Map; Stanislaus County General Plan and Support Documentation¹.

XI. LAND USE AND PLANNING Would the project:	Potentially Significant Impact	Less Than Significant With Mitigation Included	Less Than Significant Impact	No Impact
a) Physically divide an established community?			Χ	
b) Cause a significant environmental impact due to a conflict with any land use plan, policy, or regulation adopted for the purpose of avoiding or mitigating an environmental effect?			x	

Discussion: The project site is designated Agriculture in the County General Plan and is zoned General Agriculture (A-2-40). This project is a request to expand the herd from 897 to 1,500 mature cows; and to increase support stock numbers

by 40 for a total of 80 heifers, 15-24 months old. The total number of animals is to increase by 643. Consequently, additional waste will be generated. The dairy's existing Waste Management Plan (WMP) and Nutrient Management Plan (NMP) were revised to account for the increase in waste and resulting storage and disposal needs associated with the increase in herd size. The updated WMP estimates that the expansion will increase the daily manure production by 1,303 cubic feet for a total of 3,183 cubic feet (23,812.67 gallons) of manure per day, pre-separation, which equates to approximately 381,995 cubic feet (2,857,520 gallons) of manure per storage period (120 days). The estimated wastewater storage needs will be accommodated by the existing capacity of the on-site lagoons.

The existing dairy operation has been previously developed with areas for feed storage, waste containment, milking facility infrastructure, and utilities. Due to the proposed increases in animal units, this applicant is also requesting construction of one new 32,480 square-foot animal housing structure within the existing dairy production area boundary and installation of a new mechanical manure separator, developing a concrete manure drying area at the northwest corner of the project site. A dairy herd expansion is permitted in the agricultural zone; however, the Regional Water Quality Control Board (RWQCB) has determined that the proposed project required amended Waste Discharge Requirements (WDR) which is subject to CEQA and, therefore, requires that the applicants obtain a Use Permit in accordance with §21.20.030(F) of the Stanislaus County Zoning Ordinance. Agricultural uses requiring a Use Permit which do not fall under Tier One, Two, or Three uses may be allowed when the Planning Commission finds that the establishment, maintenance, and operation of the proposed use or buildings applied for are consistent with the General Plan and will not, under the circumstances of the particular case. be detrimental to the health, safety, and general welfare of persons residing or working in the neighborhood of the use, and that it will not be detrimental or injurious to property and improvements in the neighborhood or to the general welfare of the County.

Based on the specific features and design of this project, it does not appear this project will impact the long-term productive agricultural capability of surrounding contracted lands in the A-2 zoning district. There is no indication this project will result in the removal of adjacent contracted land from agricultural use. The project was referred to the Department of Conservation, and no response has been received to date. This request will not physically divide an established community, nor conflict with any habitat conservation plans. Impacts associated with land use and planning are considered to be less than significant.

Mitigation: None.

References: Application information; Stanislaus County General Plan and Support Documentation¹.

XII. MINERAL RESOURCES Would the project:	Potentially Significant Impact	Less Than Significant With Mitigation Included	Less Than Significant Impact	No Impact
a) Result in the loss of availability of a known mineral resource that would be of value to the region and the residents of the state?			x	
b) Result in the loss of availability of a locally- important mineral resource recovery site delineated on a local general plan, specific plan or other land use plan?			x	

Discussion: The location of all commercially viable mineral resources in Stanislaus County has been mapped by the State Division of Mines and Geology in Special Report 173. There are no known significant resources on the site, nor is the project site located in a geological area known to produce resources.

Mitigation: None.

References:

Application information; Stanislaus County General Plan and Support Documentation¹.

XIII. N	OISE Would the project result in:	Potentially Significant Impact	Less Than Significant With Mitigation Included	Less Than Significant Impact	No Impact
a)	Generation of a substantial temporary or permanent increase in ambient noise levels in the vicinity of the project in excess of standards established in the local general plan or noise ordinance, or applicable standards of other agencies?			x	
b)	Generation of excessive groundborne vibration or groundborne noise levels?			х	
c)	For a project located within the vicinity of a private airstrip or an airport land use plan or, where such a plan has not been adopted, within two miles of a public airport or public use airport, would the project expose people residing or working in the project area to excessive noise levels?			х	

Discussion: The Stanislaus County General Plan identifies noise levels up to 75 dB Ldn (or CNEL) as the normally acceptable level of noise for agricultural uses. The Stanislaus County General Plan identifies noise levels for residential or other noise-sensitive land uses of up to 55 hourly Leq, dBA and 75 Lmax, dBA from 7 a.m. to 10 p.m. and 45 hourly Leq, dBA and 65 Lmax, dBA from 10 p.m. to 7 a.m. Pure tone noises, such as music, shall be reduced by five dBA; however, when ambient noise levels exceed the standards, the standards shall be increased to the ambient noise levels. Noise impacts associated with on-site activities and traffic are not anticipated to exceed the normally acceptable level of noise. On-site grading and construction may result in a temporary increase in the area's ambient noise levels; however, noise impacts associated with on-site activities and traffic are not anticipated to exceed the normally acceptable level of noise. Permanent increases may result as the number of animal units is increased on-site; however, Stanislaus County has adopted a Right-to-Farm Ordinance (§9.32.050) which states that inconveniences associated with agricultural operations, such as noise, odors, flies, dust, or fumes shall not be considered to be a nuisance if agricultural operations are consistent with accepted customs and standards. The site itself is impacted by noise generated by vehicular traffic on Hultberg and Ehrlich Roads and neighboring dairy operations.

The site is not located within an airport land use plan. Impacts associated with noise are considered to be less than significant.

Mitigation: None.

References: Application information; Stanislaus County Noise Control Ordinance (Title 10); Stanislaus County General Plan and Support Documentation¹.

XIV. POPULATION AND HOUSING Would the project:	Potentially Significant Impact	Less Than Significant With Mitigation Included	Less Than Significant Impact	No Impact
a) Induce substantial unplanned population growth in an area, either directly (for example, by proposing new homes and businesses) or indirectly (for example, through extension of roads or other infrastructure)?			x	
b) Displace substantial numbers of existing people or housing, necessitating the construction of replacement housing elsewhere?			X	

Discussion: The site is not included in the vacant sites inventory for the 2016 Stanislaus County Housing Element, which covers the 5th cycle Regional Housing Needs Allocation (RHNA) for the county and will therefore not impact the

County's ability to meet their RHNA. No population growth will be induced nor will any existing housing be displaced as a result of this project. The project site is adjacent to large scale agricultural operations, and the nature of the use is considered consistent with the A-2 (General Agriculture) zoning district.

As no employee housing is proposed, the project is not required to obtain a Permit to Operate Employee Housing through the Department of Environmental Resources, which addresses housing standards. Should any employee housing be proposed in the future, it will be evaluated to determine which permits are necessary or if environmental review is required. The provisions of the California Building Standards Code (Title 24) govern the construction of permanent buildings used for employee housing. Additionally, Title 25 of the California Code of Regulations includes specific requirements for the construction of housing, maintenance of grounds and buildings, minimum allowable sleeping space and facilities, sanitation, and heating.

Mitigation: None.

References: Application information; California Building Standards Code (Cal. Code Regs., Title 24); Employee Housing (Cal Code Regs., Title 25, Division 1, Chapter 1, Subchapter 3); Stanislaus County General Plan and Support Documentation¹.

XV. PUBLIC SERVICES	Potentially Significant Impact	Less Than Significant With Mitigation Included	Less Than Significant Impact	No Impact
a) Would the project result in the substantial adverse physical impacts associated with the provision of new or physically altered governmental facilities, need for new or physically altered governmental facilities, the construction of which could cause significant environmental impacts, in order to maintain acceptable service ratios, response times or other performance objectives for any of the public services:			X	
Fire protection?			X	
Police protection?			X	
Schools?			X	
Parks?	_		X	
Other public facilities?			X	

Discussion: The project site is served by the Mountain View Fire District for fire protection services, the Stanislaus County Sherriff for police services, the Chatom Union and Turlock Unified School Districts for schools, by the Turlock Irrigation District (TID) for electrical services, and by Stanislaus County for other public services such as environmental health, roads, and parks services. The County has adopted Public Facilities Fees, as well as one for Fire Facility Fees on behalf of the appropriate fire district, to address impacts to public services. Such fees are required to be paid at the time of building permit issuance. The project was referred to the appropriate public service agencies, as well as the Stanislaus County Environmental Review Committee (ERC), which includes the Sheriff's Department. This project was circulated to all applicable school, fire, police, irrigation, and public works departments and districts during the early consultation referral period and no concerns regarding impacts to County services were identified. The Turlock Irrigation District responded stating they shall review and approve all plans and any improvements which impact irrigation facilities shall be subject to District standards and specifications, and that the owner/developer must apply for a facility change for any pole or electrical facility relocation. A referral response received from the Department of Public Works indicated that a grading, drainage, and erosion/sediment control plan for the project shall be submitted prior to the herd increase or issuance of any grading or building permit, an encroachment permit shall be required for the unpaved driveways, and a Storm Water Pollution Prevention Plan (SWPPP) will be required for future construction. Public Works also requested road dedication be provided for the half-width of Hultberg and Ehrlich Roads. These comments will be applied as conditions of approval. Impacts to Public Services are considered to be less than significant.

Mitigation: None.

References: Application information; Referral response from the Department of Public Works, dated October 27, 2021; Referral response from the Turlock Irrigation District, dated November 16, 2021; Referral response from Stanislaus County Environmental Review Committee, November 10, 2021; Stanislaus County General Plan and Support Documentation¹.

XVI. RECREATION	Potentially Significant Impact	Less Than Significant With Mitigation Included	Less Than Significant Impact	No Impact
a) Would the project increase the use of existing neighborhood and regional parks or other recreational facilities such that substantial physical deterioration of the facility would occur or be accelerated?			x	
b) Does the project include recreational facilities or require the construction or expansion of recreational facilities which might have an adverse physical effect on the environment?			X	

Discussion: The project site is served by Stanislaus County for parks services. This project will not increase demands for recreational facilities, as such impacts typically are associated with residential development. Non-residential development pays parks fees through the payment of public facilities fees, which are collected during the issuance of a building permit. This requirement will be incorporated into the project as a development standard.

Impacts to recreation are considered to be less than significant.

Mitigation: None.

References: Application information; Stanislaus County General Plan and Support Documentation¹.

XVII. TRANSPORTATION Would the project:	Potentially Significant Impact	Less Than Significant With Mitigation Included	Less Than Significant Impact	No Impact
 a) Conflict with a program plan, ordinance or polic addressing the circulation system, including transi- roadway, bicycle and pedestrian facilities? 			х	
b) Would the project conflict or be inconsistent with CEQA Guidelines section 15064.3, subdivision (b)?			х	
c) Substantially increase hazards due to a geometri design feature (e.g., sharp curves or dangerou intersections) or incompatible uses (e.g., farm equipment)?	s		x	
d) Result in inadequate emergency access?			Х	

Discussion: The site has access to County-maintained Hultberg and Ehrlich Roads which are classified as 60-foot-wide local roads.

Section 15064.3 of the CEQA Guidelines establishes specific considerations for evaluating a project's transportation impacts. The CEQA Guidelines identify vehicle miles traveled (VMT), which is the amount and distance of automobile travel attributable to a project, as the most appropriate measure of transportation impacts. A technical advisory on evaluating transportation impacts in CEQA published by the Governor's Office of Planning and Research (OPR) in December of 2018 clarified the definition of automobiles as referring to on-road passenger vehicles, specifically cars and light trucks. While heavy trucks are not considered in the definition of automobiles for which VMT is calculated for, heavy-duty truck VMT could

be included for modeling convenience. According to the same technical advisory from OPR, projects that generate or attract fewer than 110 trips per day generally may be assumed to cause a less-than significant transportation impact. There will be a maximum total of 20 truck trips per week (for feed deliveries, the moving of heifers, and tallow), which is an increase of four weekly truck trips. Daily truck trips associated with milk pick up are staying the same at two. There will be a maximum total 10 automobile trips per day (anticipated inbound and outbound trips by employees and one weekly veterinary trip), which is an increase of one daily automobile trip. The VMT increase associated with the proposed project is less-than significant as the number of vehicle trips will not exceed 110 per day.

It is not anticipated that the project would substantially affect the level of service on Hultberg or Ehrlich Roads. The project was referred to the Stanislaus County Department of Public Works, which has requested conditions of approval to address driveway approaches installed according to Public Works' Standards and Specifications, restrictions on loading, parking, unloading within the County right-of-way, the need for road reservations, and a grading, drainage, and sediment management plan.

Transportation impacts associated with the project are considered to be less than significant.

Mitigation: None.

References: Application information; Governor's Office of Planning and Research Technical Advisory, December 2018; Referral response from the Department of Public Works, dated October 27, 2021; Stanislaus County General Plan and Support Documentation¹.

XVIII. TRIBAL CULTURAL RESOURCES Would the project:	Potentially Significant Impact	Less Than Significant With Mitigation Included	Less Than Significant Impact	No Impact
a) Cause a substantial adverse change in the significance of a tribal cultural resource, defined in Public Resources Code section 21074 as either a site, feature, place, cultural landscape that is geographically defined in terms of the size and scope of the landscape, sacred place, or object with cultural value to a California native American tribe, and that is:			X	
i) Listed or eligible for listing in the California Register of Historical Resources, or in a local register of historical resources as defined in Public Resources Code section 5020.1(k), or			x	
ii) A resource determined by the lead agency, in its discretion and supported by substantial evidence, to be significant pursuant to criteria set for the in subdivision (c) of Public Resource Code section 5024.1. In applying the criteria set forth in subdivision (c) of Public Resource Code section 5024.1, the lead agency shall consider the significance of the resource to a California Native American tribe.			X	

Discussion: It does not appear that this project will result in significant impacts to any archaeological or cultural resources. The project site is already improved with multiple buildings. In accordance with SB 18 and AB 52, this project was not referred to the tribes listed with the Native American Heritage Commission (NAHC) as the project is not a General Plan Amendment and no tribes have requested consultation or project referral noticing. While the site is already developed, if any resources are found during future construction, construction activities would halt until a qualified survey takes place and the appropriate authorities are notified.

Mitigation: None.

References: Application information; Stanislaus County General Plan and Support Documentation¹.

XIX. projec	UTILITIES AND SERVICE SYSTEMS Would the t:	Potentially Significant Impact	Less Than Significant With Mitigation Included	Less Than Significant Impact	No Impact
a)	Require or result in the relocation or construction of new or expanded water, wastewater treatment or storm water drainage, electric power, natural gas, or telecommunications facilities, the construction or relocation of which could cause significant environmental effects?			X	
b)	Have sufficient water supplies available to serve the project and reasonably foreseeable future development during normal, dry and multiple dry years?			х	
c)	Result in a determination by the wastewater treatment provider which serves or may serve the project that it has adequate capacity to serve the project's projected demand in addition to the provider's existing commitments?			x	
d)	Generate solid waste in excess of State or local standards, or in excess of the capacity of local infrastructure, or otherwise impair the attainment of solid waste reduction goals?			х	
е)	Comply with federal, state, and local management and reduction statutes and regulations related to solid waste?			х	

Discussion: Limitations on providing services have not been identified. The project proposes to utilize an existing well and existing septic facilities. A referral response from the Turlock Irrigation District (TID) stated the owner/developer must apply for a facility change for any pole or electrical facility relocation (should a relocation be required) and the cost of the relocation would be at the developers' expense. TID also responded stating there is an irrigation pipeline belonging to the District running through the project site and the District should review and approve all plans, and any improvements which impact irrigation facilities shall be subject to District standards and specifications. Any intensity of electrical utilities will be subject to any regulatory requirements during the building permitting phase. A referral response received from the Department of Public Works indicated that a grading, drainage, and erosion/sediment control plan for the project shall be submitted prior to the herd increase, or issuance of any building permit or grading permit. A Storm Water Pollution Prevention Plan (SWPPP) will be required for future construction prior to the approval of any grading. These comments will be applied as conditions of approval. The project was also referred to PG&E and AT&T and no response has been received to date.

No new wells or septic systems are proposed for this expansion; installation of any future wells or septic systems must be reviewed and approved by the Department of Environmental Resources (DER) and must adhere to current Local Agency Management Program (LAMP) standards. LAMP standards include minimum setbacks from wells to prevent negative impacts to groundwater quality. The project was referred to DER, who responded with no comments regarding wastewater. The project was also referred to the Environmental Review Committee who responded with no comment.

Impacts to utilities and services are considered to be less than significant.

Mitigation: None.

References: Referral response from Public Works, dated October 27, 2021; Email response from the Department of Environmental Resources (DER), dated November 12, 2021; Referral response from the Environmental Review Committee (ERC), dated November 10, 2021; Referral response from the Turlock Irrigation District (TID), dated November 16, 2021; Stanislaus County General Plan and Support Documentation¹.

XX. WILDFIRE – If located in or near state responsibility areas or lands classified as very high fire hazard severity zones, would the project:	Potentially Significant Impact	Less Than Significant With Mitigation Included	Less Than Significant Impact	No Impact
a) Substantially impair an adopted emergency response plan or emergency evacuation plan?			X	
b) Due to slope, prevailing winds, and other factors, exacerbate wildfire risks, and thereby expose project occupants to, pollutant concentrations from a wildfire or the uncontrolled spread of a wildfire?			Х	
c) Require the installation of maintenance of associated infrastructure (such as roads, fuel breaks, emergency water sources, power lines or other utilities) that may exacerbate fire risk or that may result in temporary or ongoing impacts to the environment?			х	
d) Expose people or structures to significant risks, including downslope or downstream flooding or landslides, as a result of runoff, post-fire slope instability, or drainage changes?			X	

Discussion: The Stanislaus County Local Hazard Mitigation Plan identifies risks posed by disasters and identifies ways to minimize damage from those disasters. The terrain of the site is relatively flat, and the site has access to a County-maintained road. The site is located in a Local Responsibility Area (LRA) for fire protection and is served by Mountain View Fire Protection District. The project was referred to the District, and no comments have been received to date. California Building and Fire Code establishes minimum standards for the protection of life and property by increasing the ability of a building to resist intrusion of flame and burning embers. The building permit for the 32,480 square-foot animal housing structure will be reviewed by the County's Building Permits Division and Fire Prevention Bureau to ensure all State of California Building and Fire Code requirements are met prior to construction. Wildfire risk and risks associated with postfire land changes are considered to be less-than significant.

Mitigation: None.

References: Application information; California Fire Code Title 24, Part 9; California Building Code Title 24, Part 2, Chapter 7; Stanislaus County Local Hazard Mitigation Plan; Stanislaus County General Plan and Support Documentation¹.

XXI. MANDATORY FINDINGS OF SIGNIFICANCE	Potentially Significant Impact	Less Than Significant With Mitigation Included	Less Than Significant Impact	No Impact

a) Does the project have the potential to substantially degrade the quality of the environment, substantially reduce the habitat of a fish or wildlife species, cause a fish or wildlife population to drop below self-sustaining levels, threaten to eliminate a plant or animal community, substantially reduce the number or restrict the range of a rare or endangered plant or animal or eliminate important examples of the major periods of California history or prehistory?	x
b) Does the project have impacts that are individually limited, but cumulatively considerable? ("Cumulatively considerable" means that the incremental effects of a project are considerable when viewed in connection with the effects of past projects, the effects of other current projects, and the effects of probable future projects.)	x
c) Does the project have environmental effects which will cause substantial adverse effects on human beings, either directly or indirectly?	х

Discussion: The proposed use is considered to be a permitted agricultural use. Discretionary approval is required for the expansion of the dairy to allow for amendments to the operation's Waste Discharge Requirements. The site is surrounded by A-2-40 zoned parcels improved with agricultural uses, including confined animal facilities, irrigated cropland, an orchard, and scattered single-family dwellings in all directions. The Merced County line borders the project site. Development of the surrounding area is subject to the permitted uses and uses allowed when a use permit is obtained as permitted by the A-2 zoning district. Additionally, the majority of the surrounding parcels located within Stanislaus County are restricted by Williamson Act Contracts and are limited to the uses found to be compatible with the Williamson Act. Any uses beyond those uses permitted in the A-2 zoning district would require a General Plan Amendment and rezoning of the property which would be evaluated through additional environmental review which would take into consideration impacts from the loss of farmland and the potential for farmland conversion and cumulative impacts to the surrounding area. Review of this project has not indicated any features which might significantly impact the environmental quality of the site and/or the surrounding area.

Mitigation: None.

References: Application information; Initial Study; Stanislaus County General Plan and Support Documentation¹.

¹Stanislaus County General Plan and Support Documentation adopted in August 23, 2016, as amended. *Housing Element* adopted on April 5, 2016.

DEPARTMENT OF PLANNING AND COMMUNITY DEVELOPMENT

1010 10th Street, Suite 3400, Modesto, CA 95354 Planning Phone: (209) 525-6330 Fax: (209) 525-5911 Building Phone: (209) 525-6557 Fax: (209) 525-7759

Stanislaus County

Planning and Community Development

Mitigation Monitoring and Reporting Program

Adapted from CEQA Guidelines APPENDIX G Environmental Checklist Form, Final Text, January 1, 2020

JUNE 10, 2022

1. Project title and location: Use Permit Application No. PLN2021-0056 – N&C

Silveira Dairy – Hultberg Road

6025 Hultberg Road, east of Christofferson Road, north of the Merced County line, in the Turlock area. (APN: 057-017-006 and 057-017-007).

2. Project Applicant name and address: Natalino Silveira

6025 Hultberg Road Turlock, CA 95380

3. Person Responsible for Implementing

Mitigation Program (Applicant Representative): Manny Sousa, Sousa Engineering

4. Contact person at County: Teresa McDonald, Associate Planner, (209) 525-

6330

MITIGATION MEASURES AND MONITORING PROGRAM:

List all Mitigation Measures by topic as identified in the Mitigated Negative Declaration and complete the form for each measure.

X. HYDROLOGY AND WATER QUALITY

No.1 Mitigation Measure:

The following Best Management Practices shall be implemented as applicable: Positive drainage shall be included in project design and construction to ensure that excessive ponding does not occur. The design shall comply with Title 3. Division 2. Chapter 1. Article 22. Section 646.1 of the Food and Agriculture Code for construction and maintenance of dairy or facility surroundings, corrals, and ramps, as described below. Dirt or unpaved corrals, or unpaved lanes, shall not be located closer than 25 feet from the milking barn or closer than 50 feet from the milk house. Corral drainage must be provided. A paved (concrete or equivalent) ramp or corral shall be provided to allow the animals to enter and leave the milking barn. This paved area shall be curbed (minimum of 6 inches high and 6 inches wide) and sloped to a drain. Cow washing areas shall be paved (concrete or equivalent) and sloped to a drain. The perimeter of the area shall be constructed in a manner that will retain the wash water to a paved drained area. Paved access shall be provided to permanent feed racks, mangers, and water troughs. Water troughs shall be provided with: (1) a drain to carry the water from the corrals; and (2) pavement (concrete or equivalent) which is at least 10 feet wide at the drinking area. The cow standing platform at permanent feed racks shall be paved with concrete or equivalent for at least 10 feet back of the stanchion line. As unpaved areas are cleaned, depressions tend to form, allowing ponding and increased infiltration.

Regular maintenance shall include filling of depressions. Personnel shall be taught the correct use of manure collection machines (wheel loaders or elevating scrapers).

Who Implements the Measure: Developer/Property Owner

When should the measure be implemented: Prior to issuance of a grading or building permit

When should it be completed: Prior to final inspection of a building permit

Who verifies compliance: Stanislaus County Department of Planning and

Community Development

Other Responsible Agencies: None

No.2 Mitigation Measure: The applicant shall comply with requirements of the approved Nutrient

Management Plan (NMP) and Waste Management Plan (WMP) and implement Central Valley Regional Water Quality Control Board (CVRWQCB) requirements included in the individual Waste Discharge Requirements (WDR) for the proposed expansion. The application rates of liquid and/or solid manure identified within the NMP shall not exceed agronomic rates. Compliance shall be verified by the collection of nutrient samples for nitrogen, potassium, phosphorus, and salts prior to and during application periods to confirm agronomic rates within all portions of cropped

areas receiving manure, and to protect water supplies.

Who Implements the Measure: Developer/Property Owner

When should the measure be implemented: Prior to issuance of a grading or building permit

When should it be completed: Ongoing

Who verifies compliance: Stanislaus County Department of Planning and

Community Development

Other Responsible Agencies: Central Valley Regional Water Quality Control

Board

No.3 Mitigation Measure: The applicant shall comply with the permit requirements to protect surface

waters and groundwater from salts in wastewater, in conformance with the Central Valley Regional Water Quality Control Board's (CVRWQCB)

Resolution R5-2018-0034.

Who Implements the Measure: Developer/Property Owner

When should the measure be implemented: Prior to issuance of a grading or building permit

When should it be completed: Ongoing

Who verifies compliance: Stanislaus County Department of Planning and

Community Development

Other Responsible Agencies: Central Valley Regional Water Quality Control

Board; Stanislaus County Department of

Environmental Resources (DER)

No.4 Mitigation Measure: Groundwater monitoring of the on-site domestic and irrigation wells as

required under the General Order and individual Waste Discharge Requirements (WDR) shall be completed by the dairy operator. Potential future groundwater monitoring wells may be sampled as required by the WDR or depending on the success of the regional representative monitoring program. A well monitoring schedule shall be incorporated into the WDR

issued for the facility.

Who Implements the Measure: Developer/Property Owner

When should the measure be implemented: After issuance of the WDR, if required

When should it be completed: Ongoing

Who verifies compliance: Stanislaus County Department of Planning and

Community Development

Other Responsible Agencies: Central Valley Regional Water Quality Control

Board; Stanislaus County Department of

Environmental Resources (DER)

No.5 Mitigation Measure: After project implementation and subsequent groundwater monitoring, if the

dairy shows increased concentration in groundwater of constituents of concern, additional manure exportation, a reduction in herd size, or additional crop acres may be necessary to accommodate the proposed expansion. A new Report of Waste Discharge (ROWD) may be required by the Central Valley Regional Water Quality Control Board (CVRWQCB). The ROWD shall clearly demonstrate that the herd size will not constitute a threat to groundwater quality. If necessary, the CVRWQCB shall revise the

WDR issued to the facility.

Who Implements the Measure: Developer/Property Owner

When should the measure be implemented: In the event groundwater monitoring shows

increased concentration in groundwater of

constituents of concern

When should it be completed:

Ongoing

Who verifies compliance: Stanislaus County Department of Planning and

Community Development

Other Responsible Agencies: Central Valley Regional Water Quality Control

Board; Stanislaus County Department of

Environmental Resources (DER)

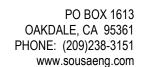
I, the undersigned, do hereby certify that I understand and agree to be responsible for implementing the Mitigation Program for the above listed project.

Signature on File 6/22/2022

Waste Management Plan For N&C Silveira Dairy Stanislaus County, CA

Prepared For: N&C Silveira Dairy 6025 Hultberg Road Turlock, CA 95380







WASTE MANAGEMENT PLAN FOR N&C SILVEIRA DAIRY STANISLAUS COUNTY, CA

TABLE OF CONTENTS

1. NARRATIVE

- a. Introduction
- b. Compliance Criteria
- c. Results and Conclusions

2. EXHIBITS

- a. Sheet 1 Vicinity Map
- b. Sheet 2 Site Map Land Application Areas
- c. Sheet 3 Site Map Production Area
- d. Sheet 4 Production Area Hydrologic Map
- e. Sheet 5 FEMA Panel No. 06099C0800E

3. DESIGN, CONSTRUCTION, OPERATION, AND MAINTENANCE DOCUMENTATION

- a. Waste Management Plan Report / Process Wastewater Calculations
- b. Vector Control Plan

1. NARRATIVE

INTRODUCTION

This Waste Management Plan (WMP) has been prepared at the request of the subject dairy's owner and/or operator in order to comply with Section H.1.b., *Waste Management Plan*, of Order No. R5-2013-0122, *Reissued Waste Discharge Requirements General Order for Existing Milk Cow Dairies*, (Order) adopted by the California Regional Water Quality Control Board (CRWQCB) Central Valley Region. Per the requirements set forth by the aforementioned Order it is the intent of this plan to provide an evaluation of the existing milk cow facility's design, construction, operation, and maintenance for flood protection and waste containment and to determine whether the facility complies with Prohibition A.14, General Specifications B.1 through B.3, Pond Specifications C.1 through C.3, and Production Area Specifications D.1, D.4, and D.5. Should the evaluation provided by this plan determine that the existing facility does not comply with the requirements of the Order, then modifications will be proposed for the facility that will bring it into compliance and those modifications shall be made a part of this plan.

COMPLIANCE CRITERIA

As required by the Order this plan must evaluate the existing facility's compliance with Prohibition A.14, General Specifications B.1 through B.3, Pond Specifications C.1 through C.3, and Production Area Specifications D.1, D.4, and D.5. The criteria set forth by this Prohibition and General Specifications are as follows:

Prohibition A.14: "The direct discharge of wastewater into groundwater via backflow through water supply or irrigation supply wells is prohibited."

The water, irrigation, and wastewater systems of this facility have been examined by a Registered Civil Engineer licensed in the State of California. It has been determined and hereby documented that there are no existing conditions on the project site that would allow for direct discharge of wastewater into groundwater via backflow through water supply or irrigation supply wells. The existing well that supplies the irrigation system has been constructed with an air gap so as to prevent backflow of wastewater into the well.

General Specification B.1: "The existing milk cow dairy shall have facilities that are designed, constructed, operated, and maintained to retain all facility process wastewater generated during the storage period (maximum period of time anticipated between land application of process wastewater), together with all precipitation on and drainage through manured areas, up to and including during a 25-year, 24-hour storm (see item II of Attachment B, which is attached to and made part of this Order)."

Section 3.a. of this plan contains calculations that demonstrate the facility's ability to retain all process wastewater and precipitation generated by the 25-year, 24-hour storm. The tributary areas for storm drain runoff were determined by utilizing field measurements and aerial photography. The existing Wastewater Basins (WW) were field measured.

General Specification B.2: "In the Sacramento and San Joaquin River Basins, ponds and manured areas at existing milk cow dairies in operation on or before 27 November 1984 shall be protected from inundation or washout by overflow from any stream channel during 20-year peak stream flows. Existing milk cow dairies that were in operation on or before 27 November 1984 and that are protected against 100-year peak stream flows must continue to provide such protection. Existing milk cow dairies built or expanded after 27 November 1984 shall be protected against 100-year peak stream flows (Title 27 Section 22562(c))."

The relevant Flood Zone Map published by the Federal Emergency Management Agency (FEMA) is Panel No. 06099C0800E. This map indicates that the existing dairy facility is in Zone X and is thus outside of the 1% annual chance, or 100-year, floodplain.

General Specification B.3: "In the Tulare Lake Basin, existing milk cow dairies that existed as of 25 July 1975 shall be protected from inundation or washout from overflow from any stream channel during 20-year peak stream flows and existing milk cow dairies constructed after 25 July 1975 shall be protected

Waste Management Plan (WMP) General Order No. R5-2013-0122 N&C Silveira Dairy RWQCB Central Valley Region from 100-year peak stream flows. Existing milk cow dairies expanded after 8 December 1984 shall be protected from 100-year peak stream flows."

As the facility is in the San Joaquin River Basin this specification is not applicable.

Pond Specification C.1: "The level of waste in the process wastewater retention ponds shall be kept a minimum of two (2) feet from the top of each aboveground embankment and a minimum of one (1) foot from the ground surface of each belowground pond. Less freeboard may be approved by the Executive Officer when a Civil Engineer who is registered pursuant to California law, or other person as may be permitted under the provisions of the California Business and Professions Code to assume responsible charge of such work, demonstrates that the structural integrity of the pond will be maintained with the proposed freeboard.

2' of freeboard has been assigned to the wastewater retention pond WWS as it has been constructed above grade. 1' of freeboard has been assigned to ponds SSB1 and SSB2 as they have been constructed in ground or below grade.

Pond Specification C.2: "Ponds shall be managed and maintained to prevent breeding of mosquitoes and other vectors. In particular,

- a. Small coves and irregularities shall not be allowed around the perimeter of the water surface;
- b. Weeds shall be minimized through control of water depth, harvesting, or other appropriate method;
- c. Dead algae, vegetation, and debris shall not accumulate on the water surface; and
- d. Management shall be in accordance with the requirements of the Mosquito Abatement District."

An Operations and Maintenance Plan addressing these items has been included in Section 3.a. and is hereby made a part of this plan.

Pond Specification C.3: "Ponds designated to contain the 25-year, 24-hour storm event runoff must have a depth marker that clearly indicates the minimum capacity necessary to contain the runoff and direct precipitation from a 25-year, 24-hour storm event."

A marker meeting this specification will be installed in all the facility's ponds by the compliance date.

Production Area Specification D.1: "All dirt or unpaved corrals shall be graded to promote drainage. Cow washing areas shall be paved (concrete or equivalent) and sloped to a drain. Water troughs, permanent feed racks, and mangers shall have paved access, and water troughs shall have a drain to carry water away from the corrals. (Cal Code Regs., title 3, § 646.1.)."

Dirt or unpaved areas are graded to promote drainage.

Waste Management Plan (WMP) General Order No. R5-2013-0122 N&C Silveira Dairy RWQCB Central Valley Region All cow washing areas are paved with Portland Cement Concrete (PCC) and sloped to a drain which conveys wastewater to the retention ponds.

Water troughs, feed racks, and mangers have access paved with PCC. Water troughs have drains which convey wastewater to the retention ponds.

Production Area Specification D.4: "All roofs, buildings, and non-manured areas located in the production area of the existing milk cow dairy shall be constructed or otherwise designed so that clean rainwater is diverted away from manured areas and waste containment facilities, unless such drainage is fully contained in the wastewater retention ponds. (Title 27, § 22562(b).)."

The production area is designed such that rainwater that is not diverted away from manured areas and waste containment facilities is collected and conveyed to the wastewater retention ponds.

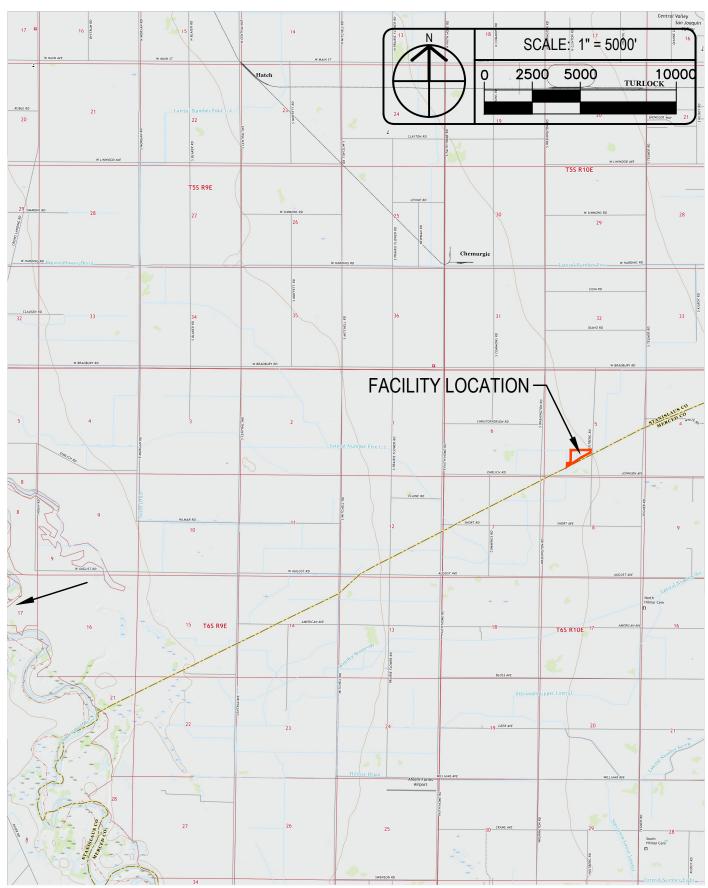
Production Area Specification D.5: "Roof drainage from barns, milk houses, or shelters shall not drain into the corrals unless the corrals are properly graded and drained. (Cal Code Regs., title 3, § 661.)."

Roof drainage is collected by gutters, downspouts, and drains and is conveyed to the wastewater retention ponds, to Turlock Irrigation District Lateral No. 5 ½, or to adjacent fields.

RESULTS AND CONCLUSIONS

After conducting a visual inspection of the site, obtaining herd and facility information from the operator, performing the required measurements of facility improvements, and performing the calculations included in Section 3.a. it has been determined that the design, construction, operation, and waste containment of this facility are in compliance with Prohibition A.14 and General Specifications B.1 through B.3 and B.10 through B.16 of Order No. R5-2013-0122, *Reissued Waste Discharge Requirements General Order for Existing Milk Cow Dairies*.

2. EXHIBITS






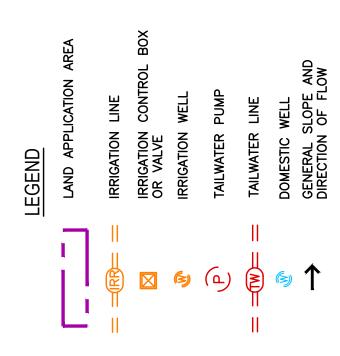
VICINITY MAP N&C SILVEIRA DAIRY

PO BOX 1613 WWW.SOUSAENG.COM G PH: (209)238-3151 OE BAUTJUSIADA - TNBM90JBV30 ENGINEERING INFRASTRUCTURE 7 ASUOS SHEET

 $\mathsf{C} \forall$ STANISLAUS COUNTY, **N&C SILVEIRA DAIRY** SITE MAP LAND APPLICATION AREAS

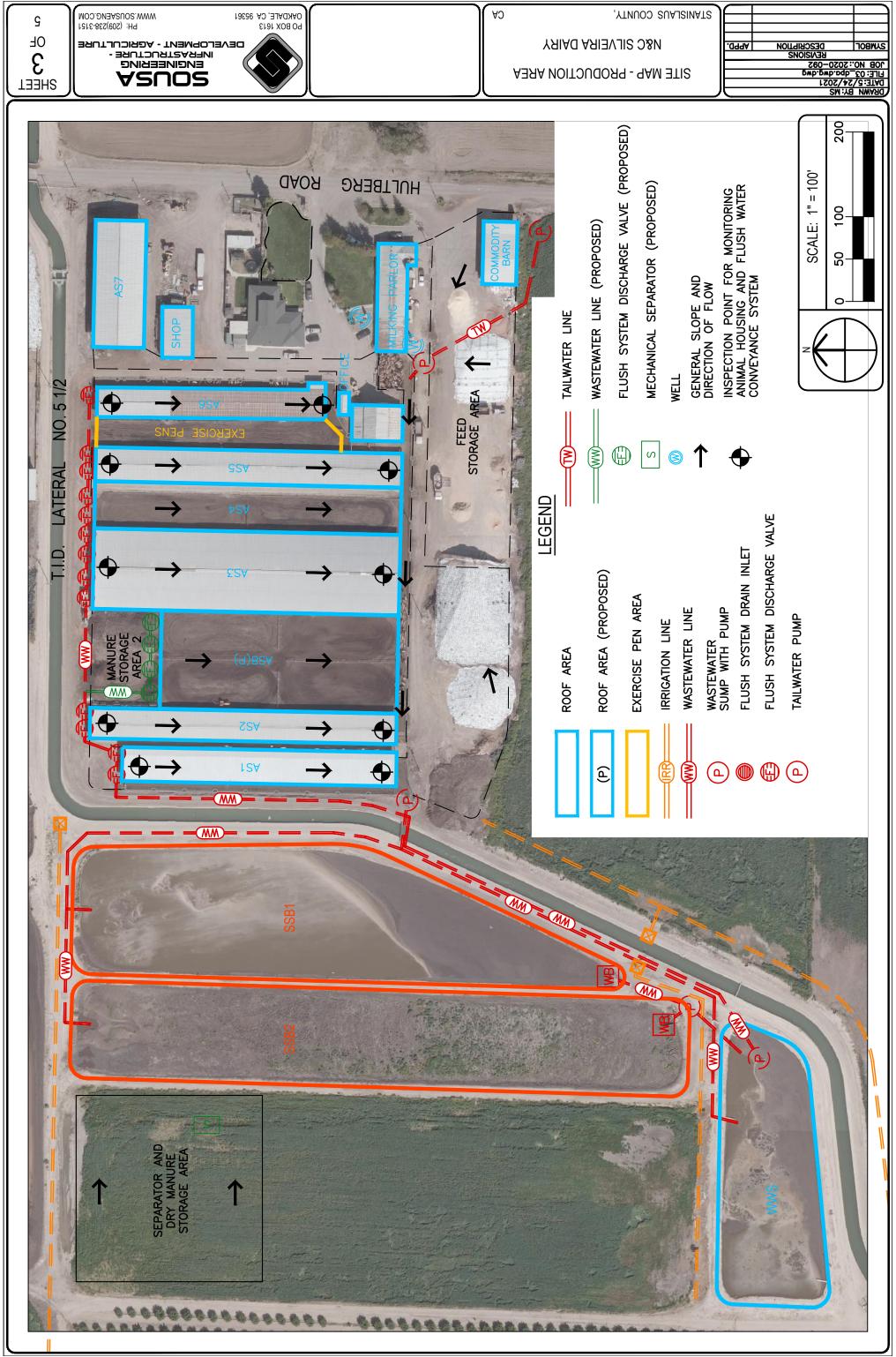


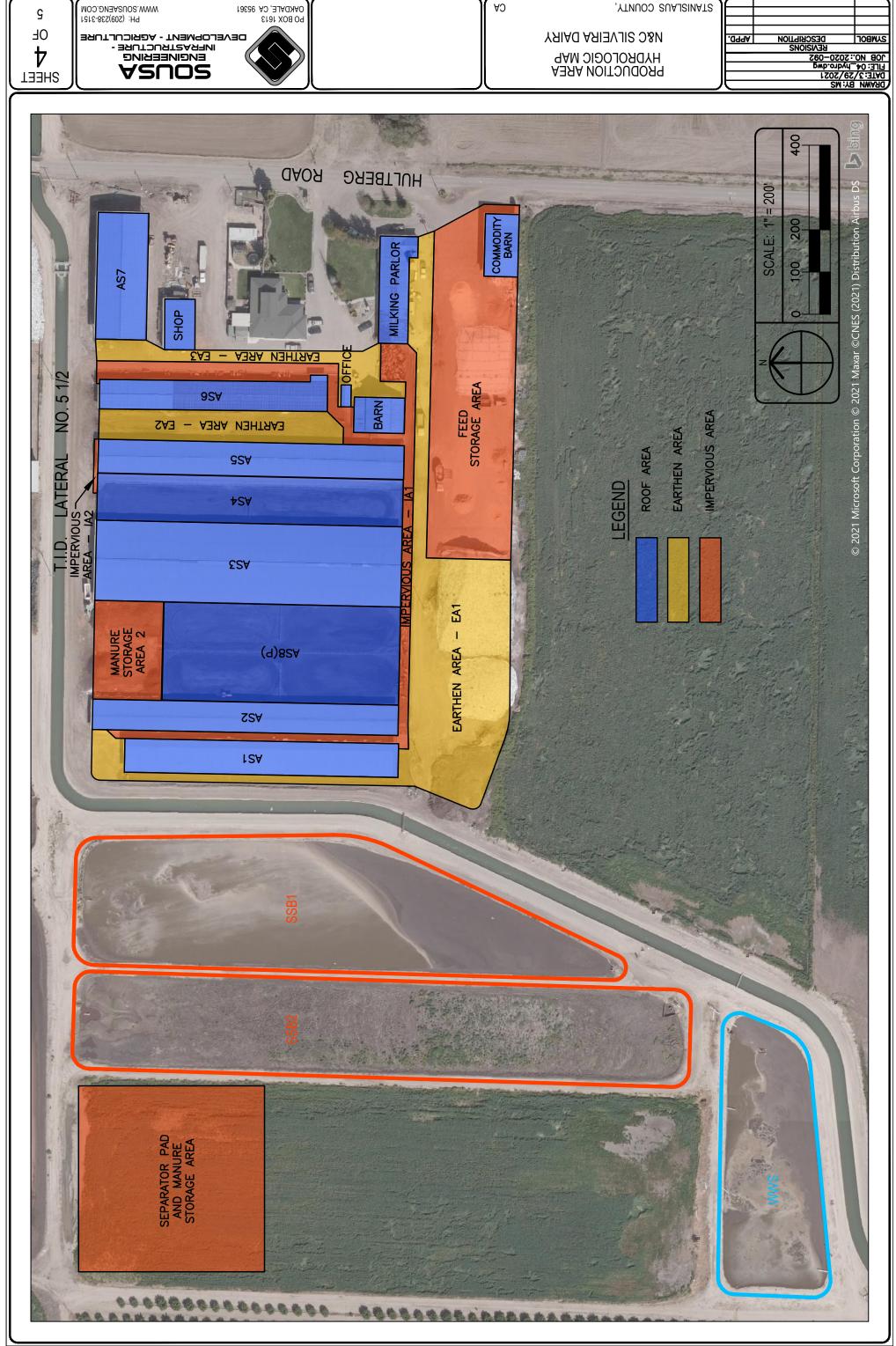
900



	DISCHARGE POINTS	
LAND APP. AREA	LATITUDE	LONGITUDE
FIELD 1	N37° 26' 21.08"	N37° 26' 21.08" W120° 54' 06.86"
FIELD 2	N37° 26' 08.79"	N37° 26' 08.79" W120° 53' 57.68"
FIELD 3	N37° 26' 04.63"	N37° 26' 04.63" W120° 53' 49.47"

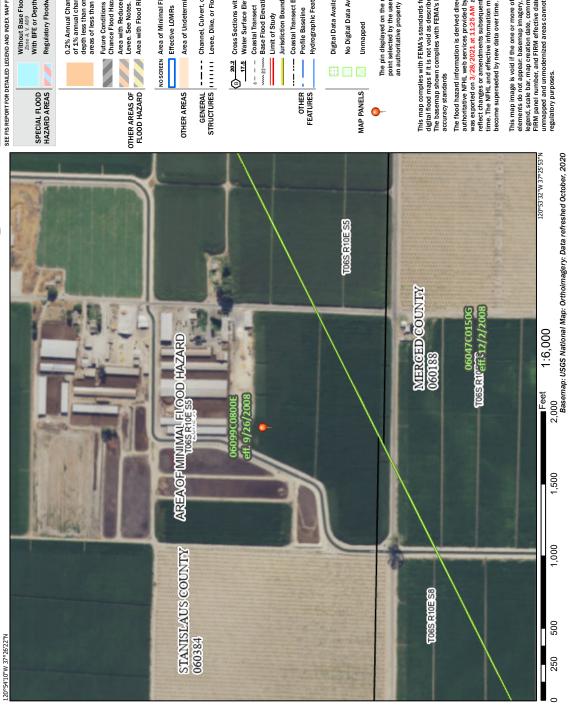












Area of Undetermined Flood Hazard Zone D 0.2% Annual Chance Flood Hazard, Areas of 1% annual chance flood with average depth less than one foot or with drainage areas of less than one square mile Zone X Area with Flood Risk due to Levee Zone D Cross Sections with 1% Annual Chance Water Surface Elevation SEE FIS REPORT FOR DETAILED LEGEND AND INDEX MAP FOR FIRM PANEL LAYOUT Zone A. V. A99
With BFE or Depth Zone AE, AO, AH, VE, AR Area with Reduced Flood Risk due to Levee. See Notes. Zone XNO SCREEN Area of Minimal Flood Hazard Zone X Without Base Flood Elevation (BFE) Channel, Culvert, or Storm Sewer Coastal Transect Base Flood Elevation Line (BFE) Future Conditions 1% Annual Chance Flood Hazard Zone X GENERAL | - - - - Channel, Culvert, or Storm STRUCTURES | 1111111 | Levee, Dike, or Floodwall No Digital Data Available Coastal Transect Baselin **Jurisdiction Boundary** Hydrographic Feature Digital Data Available Regulatory Floodway Effective LOMRs Profile Baseline Limit of Study Unmapped (B) 20.2 17.5 OTHER AREAS OF FLOOD HAZARD SPECIAL FLOOD HAZARD AREAS OTHER FEATURES OTHER AREAS MAP PANELS Legend

The pin displayed on the map is an approximate point selected by the user and does not represent an authoritative property location.

The flood hazard information is derived directly from the authoritative NFIL web services provided by FEMA. This map was exported on 328/2021 at 11.25 AM and does not reflect changes or amendments subsequent to this date and time. The NFIL and effective information may change or This map complies with FEMA's standards for the use of digital flood maps if it is not void as described below. The basemap shown complies with FEMA's basemap accuracy standards

This map image is void if the one or more of the following map between the form of a paper. Basemap image, if flood zone labels, legend, scale bar, map creation date, community identifiers, IFIRM panel number, and FIRM effective date. Map images for unmapped and unmodernized areas cannot be used for regulatory purposes.

3. <u>DESIGN, CONSTRUCTION, OPERATION, AND MAINTENANCE DOCUMENTATION</u>	<u>N</u>

General Order No. R5-2007-0035, Attachment B July 1, 2010 deadline

DAIRY FACILITY INFORMATION

A.	NAME OF DAIR	Y OR BUSIN	IESS OPERATI	NG THE DAIRY:	N&C Silveira E	Dairy		
	Physical addres	s of dairy:						
(6025 Hultberg F	RD		Turlock		Stanisla	us	95380
	Number and Stre	et		City		County		Zip Code
	Street and near	est cross stre	et (if no addres	s):				
,	TRS Data and 0	Coordinates:						
	6S	10E	5	Mt. Diablo	37° 26' 10.0)4" N	120° 53' 43.7	8" W
	Township (T_)	Range (R_)	Section (S_)	Baseline meridian	Latitude (N)		Longitude (W)	
	Date facility was	s originally pla	aced in operation	n: <u>01/01/1970</u>				
	Regional Water	Quality Cont	rol Board Basin	Plan designation:	San Joaquin	River Basin		
	County Assesso	or Parcel Num	nber(s) for dairy	facility:			_	
	0058-0017-0	006-0000	0058-0017-000	7-0000				
В.	OPERATOR NA	ME: Silveira	a, Natalino			Telephone no.:	(209) 678-2728	(209) 678-2693
							Landline	Cellular
	6025 Hultber				Turlock		CA	95380
	Mailing Addres	ss Number and	d Street		City		State	Zip Code
	Operator sho	ould receive F	Regional Board	correspondence (ch	neck): [X] \	res []No		
C.	LEGAL OWNER	R NAME: Sil	veira, Natalino			Telephone no.:	(209) 678-2728 Landline	(209) 678-2693 Cellular
	6025 Hultber	t RD			Turlock		CA	95380
	Mailing Addres	ss Number and	d Street		City		State	Zip Code
	Owner shoul	d receive Re	gional Board co	rrespondence (che	ck): [X] Yes	s []No		
D.	CONTACT NAM	IE: Sousa, I	Manny			Telephone no.:	(209) 238-3151	
	Title: Civil Er	ngineer					Landline	Cellular
	P.O. Box 161	3			Oakdale		CA	95361
	Mailing Addres	ss Number and	d Street		City		State	Zip Code

General Order No. R5-2007-0035, Attachment B July 1, 2010 deadline

HERD AND MILKING EQUIPMENT

A. HERD AND MILKING

The milk cow dairy is currently regulated under individual Waste Discharge Requirements.

Total number of milk and dry cows combined as a baseline value in response to the Report of Waste Discharge (ROWD) request of October, 2005:

1,500 milk and dry cows combined (regulatory review is required for any expansion)

Type of Animal	Present Count	Maximum Count	Daily Flush Hours	Avg Live Weight (lbs)
Milk Cows	1,400	1,400	22	1,000
Dry Cows	100	100	22	1,050
Bred Heifers (15-24 mo.)	80	80	22	725
Heifers (7-14 mo.)	0	0	0	0
Calves (4-6 mo.)	0	0	0	
Calves (0-3 mo.)	0	0	0	

Predominant milk cow breed:	Jersey
Average milk production:	60 pounds per cow per day
Average number of milk cows per string sent to the milkbarn:	175 milk cows per string
Number of milkings per day:	2.0 milkings per day
Number of times milk tank is emptied/filled each day:	
Number of hours spent milking each day:	16.0 hours per day
B. MILKBARN EQUIPMENT AND FLOOR WASH	
Bulk tank wash and sanitizing:	run cycles/wash
Bulk tank wash vat volume:	50 gallons/cycle
Bulk tank wash wastewater:	200.0 gallons/day
Pipeline wash and sanitizing:	run cycles/wash
Pipeline wash vat volume:	50 gallons/cycle
Pipeline wash wastewater:	200.0 gallons/day
Reused / recycled water is the source of parlor floor wash water:	[X] Yes [] No
Milkbarn / parlor floor wash volume:	4,000 gallons/day
Plate coolers type:	Well Water Cooled (Water Reused/Recycled)
Plate coolers volume:	19,534 gallons/day
Vacuum pumps / air compressors / chillers type:	Mechanically/Air Cooled
Vacuum pumps / air compressors / chillers volume:	0 gallons/day
Milkbarn and equipment wastewater volume generated daily:	4,534 gallons/day

N&C Silveira Dairy | 6025 Hultberg RD | Turlock, CA 95380 | Stanislaus County | San Joaquin River Basin

General Order No. R5-2007-0035, Attachment B July 1, 2010 deadline

C. OTHER WATER USES

Reused/recycled water is the source of herd drinking water: [X] Yes [] No

	Milk Cows	Dry Cows	Bred Heifers (15-24 mo.)	Bred Heifers (7-14 mo.)	Calves (4-6 mo.)	Calves (0-3 mo.)
Number of cows drinking from reusable water:	1,400	0	0	0	0	0
	of 1,400	of 100	of 80	of 0	of 0	of 0
Gallons per head per day:	11	0	0	0	0	0

Total reusable water consumed by herd: 15,400 gallons/day

Reused/recycled water is the source of sprinkler pen water: [X] Yes [] No

Number of sprinklers in the holding pen: 1 sprinklers Duration of each sprinkler cycle: 0.1 minutes

Number of sprinkler pen runs/milking: 1 cycles/milking Flow rate for each sprinkler head: 0.1 gallons/minute Total sprinkler pen wastewater volume: 0 gallons/day Total fresh water used in manure flush lane system(s): 0 gallons/day

D. MISCELLANEOUS EQUIPMENT

No miscellaneous equipment entered.

E. MILKBARN AND EQUIPMENT SUMMARY

Number of days in storage period: 120 days

Water available for reuse/recycle: 19,534 gallons/day

Recycled water reused: 19,400 gallons/day

Recycled water leaving system: 15,400 gallons/day

Reusable water balance: 134 gallons/day

Volume of milkbarn and equipment wastewater generated for

544,080 gallons/storage period storage period:

MANURE AND BEDDING SOLIDS

A. IMPORTED AND FACILITY GENERATED BEDDING

Bedding Type	Imported or Generated (tons)	Density (lbs/cu. ft.)	Applied Separation Efficiency (default)	Solids to Pond (cu. ft./period)
Facility generated bedding	170	40.0	50%	4,250
			Total:	4,250

B. SOLIDS SEPARATION PROCESS

Combined manure solids separation efficiency (weight basis): 40 %

Description of all solids separation equipment used in flushed lane manure management systems:

A mechanical manure separator will be constructed on this facility.

N&C Silveira Dairy | 6025 Hultberg RD | Turlock, CA 95380 | Stanislaus County | San Joaquin River Basin

General Order No. R5-2007-0035, Attachment B July 1, 2010 deadline

C. MANURE AND BEDDING SOLIDS SUMMARY

	cubic feet		gallons		
	day	storage period	day	storage period	
Manure generated by the herd (pre-separation):	3,183.29	381,995	23,812.67	2,857,520	
Manure generated by the herd sent to pond(s):	2,536.15	304,338	18,971.69	2,276,603	
Manure generated by the herd sent to dry lot(s):	265.27	31,833	1,984.39	238,127	
Manure solids (herd) removed by separation:	184.86	22,183	1,382.86	165,943	
Liquid component in separated solids not send to pond(s):	197.01	23,641	1,473.72	176,847	
Imported and facility generated bedding sent to pond(s):	35.42	4,250	264.94	31,792	
Total manure and bedding sent to pond(s):	2,571.56	308,588	19,236.63	2,308,396	
Residual manure solids and bedding sent to pond(s) w/factor:	156.35	18,763	1,169.61	140,354	
	cubic feet per year		gallons	per year	
Residual manure solids and bedding sent to pond(s) w/factor:	57,069			426,909	

RAINFALL AND RUNOFF

A. RAINFALL ESTIMATES

Rainfall station nearest the facility:	Turlock	
25 year/24 hour storm event (default NOAA Atlas 2, 1973):	2.50 inc	ches/storage period
25 year/24 hour storm event (user-override):	ind	ches/storage period
Storage period rainfall (default DWR climate data):	8.56 ind	ches/storage period
Storage period rainfall (user-override):	ind	ches/storage period
Flood zone:	Zone X	

B. IMPERVIOUS AREAS

Name	Surface Area (sq. ft.)	Quantity	25yr/24hr Storm Runoff Coefficient	Storage Period Runoff Coefficient	Runoff Destination
Feed Storage Area	38,100	1	0.95	0.50	Drains into pond(s).
Impervious Area 1 - IA1	18,600	1	0.95	0.50	Drains into pond(s).
Impervious Area 2 - IA2	316	1	0.95	0.50	Drains into pond(s).
Manure Storage Area 2	9,490	1	0.95	0.50	Drains into pond(s).
Separator Pad and Manure Drying Area	48,400	1	0.95	0.50	Drains into pond(s).

General Order No. R5-2007-0035, Attachment B July 1, 2010 deadline

Surface area that does not run off into pond(s):	<u>0</u> sq. ft.
Surface area that runs off into pond(s):	114,906 sq. ft.
Total surface area:	114,906 sq. ft.
Runoff from normal storage period rainfall:	306,575 gallons/storage period
Runoff from normal storage period rainfall with 1.5 factor:	459,863 gallons/storage period
25 year/24 hour storm event runoff:	170,121 gallons/storage period
Total surface area runoff:	476,696 gallons/storage period
Total surface area runoff with 1.5 factor:	629,983 gallons/storage period

C. ROOF AREAS

Name	Surface Area (sq. ft.)	Quantity	Runoff Destination
Animal Shelter 1 - AS1	12,960	1	TID Lateral 5 1/2
Animal Shelter 2 - AS2	13,032	1	Wastewater pond
Animal Shelter 3 - AS3	34,390	1	TID Lateral 5 1/2
Animal Shelter 4 - AS4	20,091	1	TID Lateral 5 1/2
Animal Shelter 5 - AS5	14,480	1	Wastewater pond
Animal Shelter 6 - AS6	9,450	1	Wastewater pond
Animal Shelter 7 - AS7	9,000	1	TID Lateral 5 1/2
Animal Shelter 8 - AS8	32,480	1	TID Lateral 5 1/2 or Field 3
Barn	2,520	1	Wastewater pond
Commodity Barn	2,960	1	Adjacent field
Milking Parlor	4,692	1	Wastewater pond
Office	312	1	Wastewater pond
Shop/Commodity Barn	2,160	1	Adjacent yard

Surface area that does not run off into pond(s):	114,041 sq. ft.
Surface area that runs off into pond(s):	44,486 sq. ft.
Total surface area:	158,527 sq. ft.
Runoff from normal storage period rainfall:	237,382 gallons/storage period
Runoff from normal storage period rainfall with 1.5 factor:	356,073 gallons/storage period
25 year/24 hour storm event runoff:	69,329 gallons/storage period
Total surface area runoff:	306,711 gallons/storage period
Total surface area runoff with 1.5 factor:	425,402 gallons/storage period

D. EARTHEN AREAS

Name	Surface Area (sq. ft.)	Quantity	25yr/24 Storm Coefficient	Storage Period Coefficient	Runoff Destination
Earthen Area 1 - EA1	46,150	1	0.35	0.20	Drains into pond(s).

General Order No. R5-2007-0035, Attachment B July 1, 2010 deadline

Earthen Area 2 - EA2	10,550	1	0.35	0.20	Drains into pond(s).
Earthen Area 3 - EA3	8,200	1	0.35	0.20	Drains into pond(s).

Surface area that does not run off into pond(s):	<u>0</u> sq. ft.
Surface area that runs off into pond(s):	64,900 sq. ft.
Total surface area:	64,900 sq. ft.
Runoff from normal storage period rainfall:	69,263 gallons/storage period
Runoff from normal storage period rainfall with 1.5 factor:	103,894 gallons/storage period
25 year/24 hour storm event runoff:	35,400 gallons/storage period
Total surface area runoff:	104,663 gallons/storage period
Total surface area runoff with 1.5 factor:	139,294 gallons/storage period

E. TAILWATER MANAGEMENT

No fields with tailwater entered.

General Order No. R5-2007-0035, Attachment B July 1, 2010 deadline

LIQUID STORAGE

A.	POND	OR	BA	SIN DESCRIPTION:	SSB1
----	------	----	----	------------------	------

Pond is rectangular in shape: [X] Yes [] No

Dimensions				
Earthen Length (EL):	634 ft.	Earthen Depth (ED):	<u>4</u> ft.	
Earthen Width (EW):	128 ft.	Side Slope (S):	1.5 ft. (h:1v)	
Free Board (FB):	<u>1</u> ft.	Dead Storage Loss (DS):	0.0 ft.	
Calculations				
Liquid Length (LL):	631 ft.	Storage Volume Adjusted	220 F00 ou ft	
Liquid Width (LW):	125 ft.	for Dead Storage Loss:	226,500 cu. ft.	
Pond Surface Area:	81,152 sq. ft.	Pond Marker Elevation:	2.6 ft.	
Storage Volume:	226,500 cu. ft.	Evaporation Volume:	421,568 gals/period	
		Adjusted Surface Area:	78,408 sq. ft.	

POND OR BASIN DESCRIPTION: SSB2

Pond is rectangular in shape: [X] Yes [] No

Dimensions				
Earthen Length (EL):	738 ft.	Earthen Depth (ED):	4 ft.	
Earthen Width (EW):	103 ft.	Side Slope (S):	1.5 ft. (h:1v)	
Free Board (FB):	<u>1</u> ft.	Dead Storage Loss (DS):	0.0 ft.	
Calculations				
Liquid Length (LL):	735 ft.	Storage Volume Adjusted	000 000 #	
Liquid Width (LW):	100 ft.	for Dead Storage Loss:	209,308 cu. ft.	
Pond Surface Area:	76,014 sq. ft.	Pond Marker Elevation:	2.6 ft.	
Storage Volume:	209,308 cu. ft.	Evaporation Volume:	392,392 gals/period	
		Adjusted Surface Area:	72,981 sq. ft.	

General Order No. R5-2007-0035, Attachment B July 1, 2010 deadline

POND OR BASIN DESCRIPTION: WWS

Pond is rectangular in shape: [X] Yes [] No

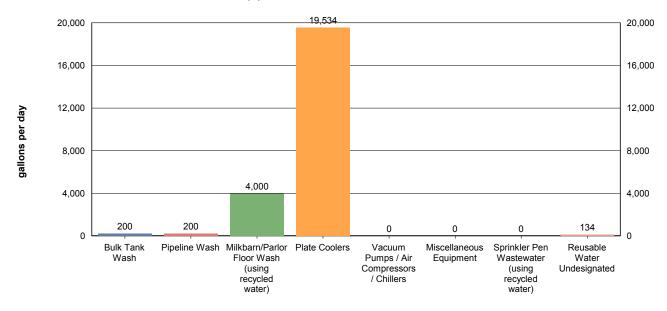
Dimensions				
Earthen Length (EL):	306 ft.	Earthen Depth (ED):	12 ft.	
Earthen Width (EW):	110 ft.	Side Slope (S):	1.5 ft. (h:1v)	
Free Board (FB):	<u>2</u> ft.	Dead Storage Loss (DS):	1.0 ft.	
Calculations				
Liquid Length (LL):	300 ft.	Storage Volume Adjusted	000 004 ou ft	
Liquid Width (LW):	104 ft.	for Dead Storage Loss:	233,901 cu. ft.	
Pond Surface Area:	33,660 sq. ft.	Pond Marker Elevation:	9.6 ft.	
Storage Volume:	254,400 cu. ft.	Evaporation Volume:	166,344 gals/period	
		Adjusted Surface Area:	30,938 sq. ft.	

Potential storage losses (due to dead storage):	20,499.0 cubic feet - or -	153,343.2 gallons
Liquid storage surface area:	183,575	sq. ft.
Rainfall onto retention pond(s):	1,018,267	gallons/storage period
Rainfall runoff into retention pond(s):	613,220	gallons/storage period
Normal rainfall onto retention pond(s) with 1.5 factor:	1,527,401	gallons/storage period
Normal rainfall runoff into retention pond(s) with 1.5 factor	r: 919,830	gallons/storage period
Storage period evaporation (default):	11.50	inches/storage period
Storage period evaporation (user-override):		inches/storage period
Storage period evaporation volume:	980,304	gallons/storage period
Manure and bedding sent to pond(s):	2,308,396	gallons/storage period
Milkbarn water sent to pond(s):	544,080	gallons/storage period
Fresh flush water for storage period:	0	gallons/storage period

General Order No. R5-2007-0035, Attachment B July 1, 2010 deadline

CHARTS

A. MILKBARN WASTEWATER SENT TO POND(S)



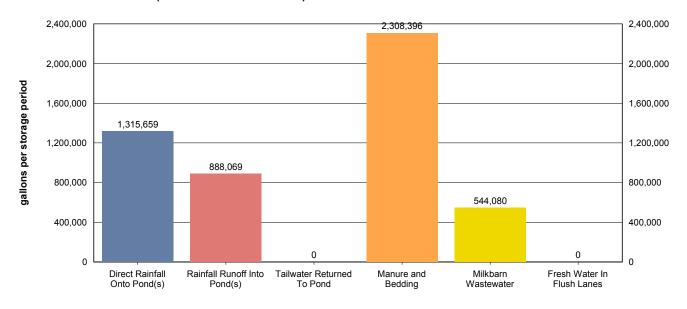
Values shown in chart are approximate values per day.

Total milkbarn wastewater generated daily: 4,534 gallons/day

Total milkbarn wastewater generated per period: 544,080 gallons/storage period

General Order No. R5-2007-0035, Attachment B July 1, 2010 deadline

B. PROCESS WASTEWATER (NORMAL PRECIPITATION)



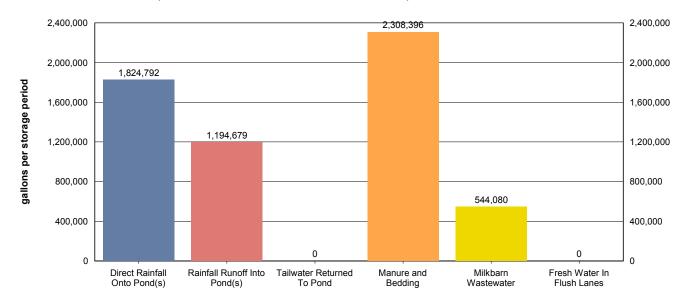
Values shown in chart are approximate values for storage period.

Storage period:	120 days
Total process wastewater generated daily:	42,135 gallons/day
Total process wastewater generated per period:	5,056,203 gallons/storage period
Total process wastewater removed due to evaporation:	980,304 gallons/storage period
Total storage capacity required:	4,075,899 gallons
	544,868 cu. ft.
Existing storage capacity (adjusted for dead storage loss):	5,009,771 gallons
	669,709 cu. ft.

Considering normal precipitation, existing capacity meets estimated storage needs: [X] Yes [] No

General Order No. R5-2007-0035, Attachment B July 1, 2010 deadline

C. PROCESS WASTEWATER (NORMAL PRECIPITATION WITH 1.5 FACTOR)



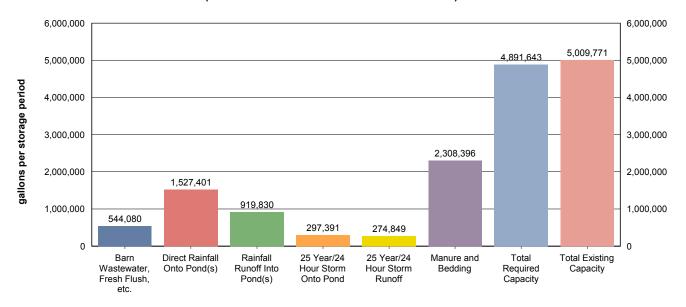
Values shown in chart are approximate values for storage period.

Storage period:	120 days
Total process wastewater generated daily:	48,933 gallons/day
Total process wastewater generated per period:	5,871,947 gallons/storage period
Total process wastewater removed due to evaporation:	980,304 gallons/storage period
Total storage capacity required:	4,891,643 gallons
	653,918 cu. ft.
Existing storage capacity (adjusted for dead storage loss):	5,009,771 gallons
	669,709 cu. ft.

Considering factored precipitation, existing capacity meets estimated storage needs: [X] Yes [] No

General Order No. R5-2007-0035, Attachment B July 1, 2010 deadline

D. STORAGE VOLUME ASSESSMENT (NORMAL PRECIPITATION WITH 1.5 FACTOR)



Values shown in chart are approximate values for storage period.

120 days
544,080 gallons/storage period
2,308,396 gallons/storage period
1,527,401 gallons/storage period
919,830 gallons/storage period
297,391 gallons/storage period
274,849 gallons/storage period
140,354 gallons/storage period
980,304 gallons/storage period
4,891,643 gallons/storage period
5,009,771 gallons/storage period
[X] Yes [] No

General Order No. R5-2007-0035, Attachment B July 1, 2010 deadline

OPERATION AND MAINTENANCE PLAN

The goal of the Operation and Maintenance Plan is to eliminate discharges of waste or storm water to surface waters from the production area and the protection of underlying soils and ground water.

A. POND MAINTENANCE

i. FREEBOARD MONITORING

- 1. Freeboard will be monitored monthly from June 1 through September 1 (dry season) and weekly from October 1 through May 31 (wet season). The results will be recorded on a Dairy Production Area Visual Inspection Form.
- 2. Freeboard will be monitored during and after each significant storm event and the results recorded on a Production Area Significant Storm Event Inspection Form.
- 3. Ponds will be photographed on the first day of each month. Pond photos will be labeled and maintained with the dairy's monitoring records.

ii. PREPARATION FOR MAINTAINING WINTER STORAGE CAPACITY

- 1. The retention pond(s) will begin to be lowered to the minimum operating level on or before a designated date each year.
- 2. The minimum operating level will include the necessary storage volume as identified in Section II.A in Attachment B of the General Order.

iii. OTHER POND MONITORING

- 1. At the time of each monitoring for freeboard, the pond(s) will be inspected for evidence of excessive odors, mosquito breeding, algae, or equipment damage; and issues with berm integrity, including cracking, slumping, erosion, excess vegetation, animal burrows, and seepage. Any issues identified and corrective actions performed will be recorded on a Dairy Production Area Visual Inspection Form Other Pond Monitoring.
- 2. At the time of each monitoring during and after each significant storm event, the ponds will be inspected for evidence of any discharge and issues with berm integrity, including cracking, slumping, erosion, excess vegetation, animal burrows, and seepage. Any issues identified and corrective actions performed will be recorded on a Production Area Significant Storm Event Inspection Form.

iv. SOLIDS REMOVAL PROCEDURES

- 1. The average thickness of the solids accumulated on the bottom of the pond(s) will be measured on the designated interval using the owner, operator, and/or designer specified procedure.
- 2. Once solids/sludge on the bottom of the pond(s) reach the owner, operator, and/or designer specified critical thickness, solids/sludge will be removed so that adequate capacity is maintained.
- 3. When necessary, solids/sludge will be removed using the owner, operator, and/or designer specified methods for protecting any pond liner.

OPERATIONS AND MAINTENANCE PLAN FOR POND: SSB1

Dry season freeboard monitoring will occur on the 1st of each month.

Wet season freeboard monitoring will occur every Monday of each week.

Process wastewater pond contents will be lowered to the minimum operating level (elevation) of 0.0 feet above the pond invert beginning in October of each year.

Sludge accumulation will be measured annually.

The following method will be used to measure solids/sludge accumulation:

Solids will be measured manually after lowering of the liquid pond level.

General Order No. R5-2007-0035, Attachment B July 1, 2010 deadline

When solids/sludge accumulate to a thickness of 3.0 feet, the following method will be used to maintain adequate storage capacity while protecting any pond liner:

Solids will be removed with an excavator.

OPERATIONS AND MAINTENANCE PLAN FOR POND: SSB2

Dry season freeboard monitoring will occur on the 1st of each month.

Wet season freeboard monitoring will occur every Monday of each week.

Process wastewater pond contents will be lowered to the minimum operating level (elevation) of 0.0 feet above the pond invert beginning in October of each year.

Sludge accumulation will be measured annually.

The following method will be used to measure solids/sludge accumulation:

Solids will be measured manually after lowering of the liquid pond level.

When solids/sludge accumulate to a thickness of 3.0 feet, the following method will be used to maintain adequate storage capacity while protecting any pond liner:

Solids will be removed with an excavator.

OPERATIONS AND MAINTENANCE PLAN FOR POND: WWS

Dry season freeboard monitoring will occur on the 1st of each month.

Wet season freeboard monitoring will occur every Monday of each week.

Process wastewater pond contents will be lowered to the minimum operating level (elevation) of 1.0 feet above the pond invert beginning in October of each year.

Sludge accumulation will be measured annually.

The following method will be used to measure solids/sludge accumulation:

Solids will be measured manually after lowering of the liquid pond level.

When solids/sludge accumulate to a thickness of 3.0 feet, the following method will be used to maintain adequate storage capacity while protecting any pond liner:

Solids will be removed with an excavator.

B. RAINFALL COLLECTION SYSTEM MAINTENANCE

- i. Annually, rainfall collection systems will be assessed to ensure:
 - 1. Conveyances are free of debris and operating within designer/manufacturer specifications.
 - 2. Components are properly fastened according to designer/manufacturer specifications.
 - 3. All downspouts and related infrastructure are connected to conveyances that divert water away from manured areas.
 - 4. Water from the rainfall collection system(s) is diverted to an appropriate destination.

Buildings with rooftop rainfall collection systems	Quantity	Surface Area (sq. ft.)
Animal Shelter 1 - AS1	1	12,960
Animal Shelter 2 - AS2	1	13,032
Animal Shelter 3 - AS3	1	34,390
Animal Shelter 4 - AS4	1	20,091

General Order No. R5-2007-0035, Attachment B July 1, 2010 deadline

Animal Shelter 5 - AS5	1	14,480
Animal Shelter 6 - AS6	1	9,450
Animal Shelter 7 - AS7	1	9,000
Animal Shelter 8 - AS8	1	32,480
Milking Parlor	1	4,692
Shop/Commodity Barn	1	2,160
Buildings without rooftop rainfall collection systems	Quantity	Surface Area (sq. ft.)
Barn	1	2,520
Commodity Barn	1	2,960
Office	1	312

Assessment for buildings with rooftop rainfall collection systems will occur on or before:	1st of October
Assessment for other rainfall collections systems will occur on or before:	1st of October

Description of how rainfall collection systems will be assessed:

Gutters, downspouts, inlets, and drainage piping will be inspected for proper operation. Repairs will be made as needed prior to the rain season.

C. CORRAL MAINTENANCE

- i. Monthly from June 1st through September 30th (dry season) and weekly from October 1st through May 31st (wet season), the perimeter of the corrals and pens will be assessed to ensure that runon and runoff controls such as berms are functioning correctly, and that all water that contacts waste is collected and diverted into the wastewater retention pond (s). Any issues identified and corrective actions performed will be recorded on a Dairy Production Area Visual Inspection Form Corrals.
- ii. The corrals will be assessed by the designated date to determine:
 - 1. Whether manure needs to be removed from the corrals based on the owner, operator, and/or designer specified conditions.
 - 2. Whether there are depressions within the corrals that should be filled/groomed to prevent ponding.
- iii. Removal of manure and/or regrading, when necessary, will be completed on or before the designated month/day of each year.

Day of the month dry season assessment will occur:	1st of each month
Day of the week wet season assessment will occur:	Monday
Solid manure removal and regrading assessment will occur on or before:	1st of October
Conditions requiring manure removal and/or regrading:	
Solids will be removed with scrapers and/or loaders. Regrading will to ensure proper drainage.	Il be performed as necessary after solids removal
Solid manure removal and/or regrading will occur on or before:	1st of November

D. FEED STORAGE AREA MAINTENANCE

General Order No. R5-2007-0035, Attachment B July 1, 2010 deadline

- i. During the dry season and prior to the wet season, the perimeter of storage areas will be assessed to ensure all runon and runoff controls such as berms are functioning correctly and runoff and leachate from the areas are collected and diverted into the wastewater pond(s). Any issues identified and corrective actions performed will be recorded on a Dairy Production Area Visual Inspection Form Manure and Feed Storage Areas.
- ii. During the wet season, feed storage area(s) will be assessed to determine if there are depressions within any feed storage area that should be filled or repaired to prevent ponding.
- iii. Any necessary regrading/resurfacing and berm/conveyance maintenance will be completed on an annual basis.

Day of the month dry season assessment will occur:	1st of each month
Day of the week wet season assessment will occur:	Monday
Regrading/resurfacing and berm maintenance assessment will occur on or before:	1st of October
Regrading/resurfacing and berm maintenance completion will occur on or before:	1st of November

E. SOLID MANURE STORAGE AREA MAINTENANCE

- i. During the dry season and prior to the wet season, the perimeter of manure storage areas will be assessed to ensure all runon and runoff controls such as berms are functioning correctly and runoff and leachate from the areas are collected and diverted into the wastewater pond(s). Any issues identified and corrective actions performed will be recorded on a Dairy Production Area Visual Inspection Form Manure and Feed Storage Areas.
- ii. During the wet season, manure storage area(s) will be assessed to determine if there are depressions within any manure storage area that should be filled to prevent ponding.
- iii. Any necessary regrading/resurfacing and berm/conveyance maintenance will be completed on an annual basis.

Day of the month dry season assessment will occur:

Day of the month wet season assessment will occur:

Regrading/resurfacing and berm maintenance assessment will occur on or before:

Regrading/resurfacing and berm maintenance completion will occur on or before:

1st of November

F. ANIMAL HOUSING AND FLUSH WATER CONVEYANCE SYSTEM MAINTENANCE

i. A map will be attached that identifies critical points for monitoring the animal housing and flush water conveyance system to verify that water is being managed as identified in this Waste Management Plan. These points will be maintained at owner, operator, and/or designer specified intervals.

Animal housing area assessment will occur on or before:

Animal housing drainage system maintenance will occur on or before:

1st of October

1st of October

Animal housing area drainage system assessment and maintenance methods:

Animal housing drainage systems will be inspected for proper operation. Repairs will be made as soon as possible after identification of damaged facilities.

G. MORTALITY MANAGEMENT

i. Dead animals will be stored, removed, and disposed of properly.

Rendering company or landfill name: Sisk Tallow

Rendering company or landfill telephone number: (209) 667-1451

General Order No. R5-2007-0035, Attachment B July 1, 2010 deadline

H. ANIMALS AND SURFACE WATER MANAGEMENT

i. A system will be in place, monitored, and maintained to prevent animals from entering any surface waters when a stream or other surface water crosses or adjoins the corral(s).
Does a stream or any other surface water cross or adjoin the corrals? [] Yes [X] No
i. MONITORING SALT IN ANIMAL RATIONS
ii. The combined quantity of minerals as salt in animal drinking water and feed rations will be reviewed by a qualified nutritionist on a routine basis to verify that minerals are limited to the amount required to maintain animal health and optimum production. As feed rations change, mineral content may change.

Assessment interval: Annually

J. CHEMICAL MANAGEMENT

i. Chemicals and other contaminants handled at the facility will not be disposed of in any manure or process wastewater, storm water storage or treatment system unless specifically designed to treat such chemicals and other contaminants.

	Destination (Head	Disposal C	Collection					
Chemical Name	Quantity	Units	Frequency	Usage Area	Destination (Used Chemical / Container)	Name	Phone	Frequency
Iodine / Teat Dip	250	gallons	year	Milking Parlor	Picked up by distributor			
Acid	75	gallons	year	Milking Parlor	Picked up by distributor			
CIP Detergent	150	gallons	year	Milking Parlor	Picked up by distributor			

General Order No. R5-2007-0035, Attachment B July 1, 2010 deadline

REQUIRED ATTACHMENTS

The following list, based upon user selections and data entries, describes the minimum required attachments that must be submitted with the Waste Management Plan for the reporting schedule of 'July 1, 2010'.

A. SITE MAP(S)

В.

waste handling and storage system.

Provide a site map (or maps) of appropriate scale to show property boundaries and the location of the features of the production area including the following in sufficient detail: structures used for animal housing, milk parlor, and other buildings; corrals and ponds; solids separation facilities (settling basins or mechanical separators); other areas where animal wastes are deposited or stored; feed storage areas; drainage flow directions and nearby surface waters; all water supply wells (domestic, irrigation, and barn wells) and groundwater monitoring wells.

stored; feed storage areas; drainage flow directions and nearby surface waters; all water supply wells (domestic, irrigation, and barn wells) and groundwater monitoring wells.
Production area map reference number: Exhibit Sheet 3
Provide a site map (or maps) of appropriate scale to show property boundaries and the location of the features of all land application areas (land under the Discharger's control, whether it is owned, rented, or leased, to which manure or process wastewater from the production area is or may be applied for nutrient recycling) including the following in sufficient detail: a field identification system (Assessor's Parcel Number; field by name or number; total acreage of each field; crops grown; indication if each field is owned, leased, or used pursuant to a formal agreement); indication of what type of waste is applied (solid manure only, wastewater only, or both solid manure and wastewater); drainage flow direction in each field, nearby surface waters, and storm water discharge points; tailwater and storm water drainage controls; subsurface (tile) drainage systems (including discharge points and lateral extent); irrigation supply wells and groundwater monitoring wells; sampling locations for discharges of storm water and tailwater to surface water from the field.
Application area map reference number: Exhibit Sheet 2
Provide a site map (or maps) of appropriate scale to show property boundaries and the location of all cropland (land that is part of the dairy but not used for dairy waste application) including the following in sufficient detail: Assessor's Parcel Number, tota acreage, crops grown, and information on who owns or leases the field. The Waste Management Plan shall indicate if such cropland is covered under the Conditional Waiver of Waste Discharge Requirements for Discharges from Irrigated Lands (Order No. R5-2006-0053 for Coalition Group or Order No. R5-2006-0054 for Individual Discharger, or updates thereto).
Non-application area map reference number: n/a
Provide a site map (or maps) of appropriate scale to show property boundaries and the location of all off-property domestic wells within 600 feet of the production area or land application area(s) associated with the dairy and the location of all municipal supply wells within 1,500 feet of the production area or land application area(s) associated with the dairy.
Well area map reference number: Exhibit Sheets 2 & 3
Provide a site map (or maps) of appropriate scale to show property boundaries and a vicinity map, north arrow and the date the map was prepared. The map shall be drawn on a published base map (e.g., a topographic map or aerial photo) using an appropriate scale that shows sufficient details of all facilities.
Vicinity map reference number: Exhibit Sheet 1
PROCESS WASTEWATER MAP(S)
Provide a site map (or maps) of appropriate scale to show property boundaries and the location of the features of the production area including the following in sufficient detail: process wastewater conveyance structures, discharge points, and discharge /mixing points with irrigation water supplies; pumping facilities and flow meter locations; upstream diversion structures, drainage ditches and canals, culverts, drainage controls (berms/levees, etc.), and drainage easements; and any additional components of the

Production infrastructure system area map reference number: Exhibit Sheet 3

General Order No. R5-2007-0035, Attachment B July 1, 2010 deadline

Provide a site map (or maps) of appropriate scale to show property boundaries and the location of the features of all land application areas (land under the Discharger's control, whether it is owned, rented, or leased, to which manure or process wastewater from the production area is or may be applied for nutrient recycling) including the following in sufficient detail: process wastewater conveyance structures, discharge points and discharge mixing points with irrigation water supplies; pumping facilities; flow meter locations; drainage ditches and canals, culverts, drainage controls (berms, levees, etc.), and drainage easements.

	Land application infrastructure system area map reference number: Exhibit Sheet 2
C.	EXCESS PRECIPITATION CONTINGENCY REPORT
	There were no attachment references entered or required for this attachment section.
D.	OPERATION AND MAINTENANCE PLAN
	Attach a map that identifies critical points for monitoring the system to verify that water is being managed as identified in this Waste Management Plan (see Attachment B, Pg B-7 V.F, V.G, and V.H for additional requirements).
	Animal housing assessment map reference number: Exhibit Sheet 3
E.	FLOOD PROTECTION / INUNDATION REPORT
	Provide a published flood zone map that shows the facility is outside the relevant flood zones.
	Flood zone map and/or document reference number: Exhibit Sheet 5
F.	BACKFLOW PROTECTION
	Attach documentation from a trained professional (i.e. a person certified by the American Backflow Prevention Association, an inspector from a state or local governmental agency who has experience and/or training in backflow prevention, or a consultant with such experience and/or training), as specified in Required Reports and Notices H.1 of Waste Discharge Requirements General Order No. R5-2007-0035, that there are no cross-connections that would allow the backflow of wastewater into a water supply well, irrigation well, or surface water as identified on the Site Map.
	Backflow documentation reference number: WMP Section 1.b.

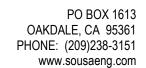
Waste Management Plan Report General Order No. R5-2007-0035, Attachment B July 1, 2010 deadline

	CERTIFICATION			
A. DAIRY FACILITY INFORMATION				
Name of dairy or business operating the dairy: N&	C Silveira Dairy			
Physical address of dairy:	•			
6025 Hultberg RD	Turlock	Stanisl	laus 95380	
Number and Street	City	County	Zip Code	
Street and nearest cross street (if no address):				
B. DOCUMENTATION OF QUALIFICATIONS AND PL	_	ed to storage capac	citv facilitv and design specifical	tions in
accordance with Item II, Attachment B of the Was No. R5-2007-0035 and certify that this plan was p who is registered pursuant to California law or oth and Professions Code to assume responsible char	te Discharge Requiren repared by, or under t ner person as may be	nents General Orde he responsible chai	er for Existing Milk Cow Dairies rge of, and certified by a civil ei	- Order ngineer
Storage capacity is:		[
Insufficient			102770	
Retrofitting Plan/Schedule/Design Criteria Attachment B, II.B. 1-5 and Attachment B,	attached in accordance	e with	PROFESSIONAL R. SOLLETE	
Sufficient			RE GISS	
Certification 1 - Certified in accordance wit contingency plan)	h Attachment B, II. A.	1-8. (no	No. 653/9 EXP. 09-30-21	
Certification 2 - Certified in accordance wit contingency plan attached)	h Attachment B, II. A.	1-8, II. C. (with	OF CALIFORNIA	
		l	CIVIL ENGINEER'S WET STAMP	
	6/2/20	21		
SIGNATURE OF CIVIL ENGINEER	DATE			
Manny Sousa				
PRINT OR TYPE NAME				
D.O. Poy 1613: Oakdala CA 05361				
P.O. Box 1613; Oakdale, CA 95361 MAILING ADDRESS				
(209) 238-3151 PHONE NUMBER				

General Order No. R5-2007-0035, Attachment B July 1, 2010 deadline

C. OWNER AND/OR OPERATOR CERTIFICATION

all allacriments and that, based on my inquiry of those individua	nd am familiar with the information submitted in this document and als immediately responsible for obtaining the information, I believe aware that there are significant penalties for submitting false
Hall	
SIGNATURE OF OWNER	SIGNATURE OF OPERATOR
Natalino Silveira	
PRINT OR TYPE NAME	PRINT OR TYPE NAME
DATE	DATE





VECTOR CONTROL PLAN FOR N&C SILVEIRA DAIRY STANISLAUS COUNTY, CA

TABLE OF CONTENTS

- 1. INTRODUCTION
- 2. BEST MANAGEMENT PRACTICES
 - a. Land Application Areas
 - b. Dairy Production Area (DPA)
- 3. CONTACT INFORMATION

1. INTRODUCTION

Vector control is an important aspect of disease prevention and public health. Without proper management, agricultural production facilities can create or enhance opportunities for vectors to develop and proliferate. Certain land management practices can reduce vector populations thereby reducing long–term vector treatment costs, reducing the amount of pesticides used in vector control operations, helping to protect public health, and contributing to an integrated pest management (IPM) approach to vector control.

Integrated Pest Management is an approach that focuses on site—specific, scientifically sound decisions to manage pest populations by matching a wide variety of techniques with the conditions found on site. These techniques are commonly grouped into four categories:

- 1. Source reduction or physical control—environmental manipulation that results in a reduction of vector development sites.
- 2. Biological Control—use of biological agents to limit vector populations
- 3. Chemical Control—larvicides (materials that kill immature larval vectors and mosquitoes) and adulticides (materials that kill adult vectors and mosquitoes)
- 4. Cultural Control—change the behavior of people so that their actions prevent the development of vectors or the transmission of vector–borne disease.

Through the adoption of these policies and procedures, this Plan will provide an outline to effectively control vectors by physical, cultural, and biological means.

The Vector Reduction Best Management Practices (BMPs) referred to in this document are the recommended land management practices that can provide a reduction in vector populations by various means including: reducing or eliminating breeding areas, increasing the efficacy of biological controls, increasing the efficacy of chemical controls, and improving access for control operations.

While it is generally accepted that vector production from all sources may be reduced through the widespread implementation of vector Reduction BMPs, these policies specifically target the most severe vector problems with the greatest likelihood of responding through the use of BMPs.

2. BEST MANAGEMENT PRACTICES (BMPs)

a. Land Application Areas: for Land Application Areas, the following are areas of concern and recommended BMPs for vector control:

Common Vector Development Areas

- Vegetated ditches
- Seepage or flooding of fallow fields
- Irrigation tail water return sumps
- Blocked ditches or culverts
- Leaky water control structures
- Irrigated pastures
- Low areas caused by improper grading
- Broken or leaky irrigation pipes or valves

Special Concerns

Agricultural practices vary among growers, locations, and conventional or organic production methods. Pesticide regulations can affect the ability to use chemical control. The Best Management Practices below are offered as tools to balance the economic and agronomic requirements of the growers and land owners with the need for effective vector control.

General Vector Reduction Principles

- Prevent or eliminate unnecessary standing water that stands for more than 72 –96 hours during mosquito season which can start as early as March and extend through October depending on weather.
- 2. Maintain access for Abatement District staff to monitor and treat mosquito breeding sources.
- 3. Minimize emergent vegetation and surface debris on the water.
- 4. Contact the County Department of Environmental Health or Mosquito Abatement District for technical guidance or assistance in implementing vector reduction BMPs.

Vector Reduction BMPs for Land Application Areas

Ditches and Drains

- DD-1 Construct or improve ditches with at least 2:1 slopes and a minimum 4-foot bottom. Consider a 3:1 slope or greater to discourage burrowing animal damage, potential seepage problems, and prevent unwanted vegetation growth. Other designs may be approved by the MVCD based on special circumstances.
- **DD-2** Keep ditches clean and well–maintained. Periodically remove accumulated sediment and vegetation. Maintain ditch grade to prevent areas of standing water.

DD-3 Design irrigation systems to use water efficiently and drain completely to avoid standing water.

Irrigated Pastures

- **IP-1** Grade field to achieve efficient use of irrigation water. Use NRCS guidelines for irrigated pastures. Initial laser leveling and periodic maintenance to repair damaged areas are needed to maintain efficient water flow.
- **IP-2** Irrigate only as frequently as is needed to maintain proper soil moisture. Check soil moisture regularly until you know how your pasture behaves
- **IP-3** Do not over fertilize. Excess fertilizers can leach into irrigation tail water, making mosquito production more likely in ditches or further downstream
- **IP-4** Apply only enough water to wet the soil to the depth of rooting.
- IP-5 Drain excess water from the pasture within 24 hours following each irrigation. This prevents scalding and reduces the number of weeds in the pasture. good check slopes are needed to achieve drainage. A drainage ditch may be used to remove water from the lower end of the field.
- IP-6 Inspect fields for drainage and broken checks to see whether re–leveling or reconstruction of levees is needed. Small low areas that hold water can be filled and replanted by hand. Broken checks create cross–leakage that provide habitat for vectors.
- IP-7 Keep animals off the pasture while the soil is soft. An ideal mosquito habitat is created in irrigated pastures when water collects in hoof prints of livestock that were run on wet fields or left in the field during irrigation. Keeping animals off wet fields until soils stiffen also protects the roots of the forage crop and prevents soil compaction that interferes with plant growth.
- IP-8 Break up pastures into smaller fields so that the animals can be rotated from one field to another. This allows fields to dry between irrigations and provides a sufficient growth period between grazings. It also prevents hoof damage (pugging), increases production from irrigated pastures, and helps improve water penetration into the soil by promoting a better root system.
- **b. Dairy Production Area (DPA):** for the Dairy Production Area, the following are areas of concern and recommended BMPs for vector control:

Common Vector Development Areas

- Wastewater lagoons
- Animal washing areas

- Drain ditches
- Sumps/ponds
- Watering troughs

Special Concerns

Dairy and associated agricultural practices vary; however, these practices need to consider mosquito and vector control issues. The Best Management Practices for Vector Reduction below offer options to balance the requirements of the dairy operators with the need for effective vector control.

General Vector Control Principles

- 1. Prevent or eliminate unnecessary standing water that remains for more than 72 –96 hours during mosquito season which can start as early as March and extend through October depending on weather.
- 2. Maintain access for Abatement District staff to monitor and treat mosquito breeding sources.
- 3. Minimize emergent vegetation and surface debris on the water.
- 4. Contact the County Department of Environmental Health or Mosquito Abatement District for technical guidance or assistance in implementing vector reduction BMPs.

Vector Reduction BMPs for Dairy Production Area

- DA-1 All holding ponds should be surrounded by lanes of adequate width to allow safe passage of vector control equipment. This includes keeping the lanes clear of any materials or equipment (e.g. trees, calf pens, hay stacks, silage, tires, equipment, etc.).
- DA-2 If fencing is used around the holding ponds, it should be placed on the outside of the lanes with gates provided for vehicle access.
- DA-3 It is recommended that all interior banks of the holding ponds should have a grade of at least 2:1.
- DA-4 An effective solids separation system should be utilized such as a mechanical separator or two or more solids separator ponds. If ponds are used, they should not exceed sixty feet in surface width.
- DA-5 Drainage lines should not by–pass the separator ponds whenever possible, except those that provide for normal corral run–off and do not contain solids. All drain inlets must be sufficiently graded to prevent solids accumulation.
- DA-6 Floating debris should be minimized in all ponds; mechanical agitators may be used to break up crusts.

- DA-7 Vegetation should be controlled regularly to prevent emergent vegetation and barriers to access. This includes access lanes, interior pond embankments and any weed growth that might become established within the pond surface.
- DA-8 Dairy wastewater discharged for irrigation purposes should be managed so that it does not stand for more than three days.
- DA-9 All structures and water management practices should meet current California Regional Water Quality Control Board requirements.
- DA-10 Tire sidewalls or other objects that will not hold water should be used to hold down tarps (e.g. on silage piles). Whole tires or other water–holding objects should be replaced.

3. CONTACT INFORMATION

 Stanislaus County Department of Environmental Health 3800 Cornucopia Way, Suite C Modesto, CA 95358 Phone: (209)525-6700

 Turlock Mosquito Abatement District 4412 N. Washington Road Turlock, CA 95380 Phone: (209) 634-1234

General Order No. R5-2007-0035, Attachment C July 1, 2009 deadline

DAIRY FACILITY INFORMATION

A. NAME OF DAIRY OR BUSINESS OPERATIN	IG THE DAIRY: N & C Silvein	a Dairy		
Physical address of dairy:				
6025 Hultberg RD	Turlock	Stanisla	ius	95380
Number and Street	City	County		Zip Code
Street and nearest cross street (if no address	3):			
Date facility was originally placed in operation	n: 01/01/1970			
Regional Water Quality Control Board Basin	Plan designation: San Joaqui	n River Basin		
County Assessor Parcel Number(s) for dairy	facility:			
0057-0170-0006-0000				
B. OPERATOR NAME: Silveira, Natalino		Telephone no.:	(209) 668-2728	(209) 678-2693
		_	Landline	Cellular
6025 Hultberg RD	Turlock		CA	95380
Mailing Address Number and Street	City		State	Zip Code
Operator should receive Regional Board o	correspondence (check): [X]	Yes [] No		
C. LEGAL OWNER NAME: Silveira, Natalino		Telephone no.:	(209) 668-2728	(209) 678-2693
			Landline	Cellular
6025 Hultberg RD	Turlock		CA	95380
Mailing Address Number and Street	City		State	Zip Code
Owner should receive Regional Board cor	respondence (check): [X] Ye	es []No		
D. CONTACT NAME: Machado, Patrick		Telephone no.:		(209) 678-6720
Title: CCA # 385124		_	Landline	Cellular
7112 Metcalf WAY	Hughson		CA	95326
Mailing Address Number and Street	City		State	Zip Code
CONTACT NAME: Kashefi, Kion		Telephone no.:		(209) 988-1724
Title: Dairy Specialist/CCA		_	Landline	Cellular
624 E Service RD	Modesto		CA	95358
Mailing Address Number and Street	City		State	Zip Code

General Order No. R5-2007-0035, Attachment C July 1, 2009 deadline

AVAILABLE NUTRIENTS

A. HERD INFORMATION

The milk cow dairy is currently regulated under individual Waste Discharge Requirements.

Total number of milk and dry cows combined as a baseline value in response to the Report of Waste Discharge (ROWD) request of October, 2005:

1,500 milk and dry cows combined (regulatory review is required for any expansion)

	Milk Cows	Dry Cows	Bred Heifers (15-24 mo.)	Heifers (7-14 mo. to breeding)	Calves (4-6 mo.)	Calves (0-3 mo.)
Present count	1,400	100	80	0	0	0
Maximum count	1,400	100	80	0	0	0
Avg live weight (lbs)	1,000	1,050	725	0		
Daily hours on flush	22	22	22	0	0	0

Predominant milk cow breed: <u>Jersey</u>

Average milk production: 60 pounds per cow per day

B. IRRIGATION SOURCES

Irrigation Source Name	Туре	Nitrogen (mg/L)	Phosphorus (mg/L)	Potassium (mg/L)	Discharge Rate
Canal Water	Surface water (canal, river)	0.01	0.00	0.00	15 <i>cf</i> s

C. NUTRIENT IMPORTS

No nutrient imports entered.

D. NUTRIENT EXPORTS

Nutrient Type/Name	Quantity	Moisture	Nitrogen	Phosphorus (as P2O5)	Potassium (as K2O)
Wastwater	15,000,000.00 <i>gal</i>	0.0%	0.050%	0.070%	0.060%
Solid Manure	8,000.00 ton	47.0%	2.600%	0.580%	2.250%

Total nitrogen exported: 283,067.50 *lbs*Total phosphorus exported: 59,784.44 *lbs*Total potassium exported: 220,701.15 *lbs*

General Order No. R5-2007-0035, Attachment C July 1, 2009 deadline

E. STORAGE PERIOD

Storage period is the maximum period of time anticipated between land application of process wastewater (from storage ponds/lagoons) to croplands. A qualified agronomist and civil engineer should collaborate and collectively consider predominant soil types, soil infiltration rates, maximum depth, available water, field capacity, permanent wilting point, allowable depletion, crop water use, evapotranspiration, precipitation, irrigation system capacity, water delivery constraints, crop nutrient requirements, soil nutrient adsorbtion/desorption, rooting depth, nutrient accumulation/availability for current and future crop needs, facility wide process wastewater storage capacity and other factors as deemed necessary across all croplands where process wastewater is applied in selecting a storage period. In many cases conflicts will arise between crop water demands, crop nutrient demands and insufficient process wastewater storage capacity. Process wastewater may not be the best choice as a source of either water and/or nutrients to meet crop demands throughout the year. Groundwater and surface water vulnerability has been considered.

The storage period selected in this Nutrient Management Plan is consistent with the storage period selected in the Waste Management Plan.

Storage period: 120 days

General Order No. R5-2007-0035, Attachment C July 1, 2009 deadline

APPLICATION AREA

A. ASSESSOR PARCEL NUMBER: 0057-0170-0006-0000

Legal owner of parcel: Owned by Dairy

ASSESSOR PARCEL NUMBER: 0057-0170-0007-0000

Legal owner of parcel: Owned by Dairy

ASSESSOR PARCEL NUMBER: 0057-0170-0010-0000

Legal owner of parcel: Owned by Dairy

General Order No. R5-2007-0035, Attachment C July 1, 2009 deadline

TELD NAME: 1			
Cropable acres: 40			
Predominant soil type: Loamy sand			
Do irrigation system head-to-head flow conditions exist on the	field? [] \	es [X] No	
Can fresh water for irrigation purposes be delived to the field	year round? [X] \	es []No	
Can process wastewater be delivered to the field at agronomi	c rates and times? [X] Y	es []No	
Tailwater management method: Bermed			
Crops grown and rotation:			
Crop Type	Plant Date	Harvest Date	Acres Planted
Oats, silage-soft dough	Early November Late		40
Corn, silage	Early May	Late August	40
Sudangrass, silage	Early September	Middle October	40
FIELD NAME: 2		·	'
Cropable acres: 4			
Predominant soil type: Loamy sand			
, , , , , , , , , , , , , , , , , , ,	e field?	res [X] No	
Do irrigation system head-to-head flow conditions exist on the			
Do irrigation system head-to-head flow conditions exist on the Can fresh water for irrigation purposes be delived to the field			
Can fresh water for irrigation purposes be delived to the field	year round? [X] Y	es []No	
Can fresh water for irrigation purposes be delived to the field y Can process wastewater be delivered to the field at agronomi	year round? [X] Y	es []No	
Can fresh water for irrigation purposes be delived to the field	year round? [X] Y	es []No	
Can fresh water for irrigation purposes be delived to the field of Can process wastewater be delivered to the field at agronomic Tailwater management method: Bermed Crops grown and rotation:	year round? [X] Y	es []No	Acres Planted
Can fresh water for irrigation purposes be delived to the field of Can process wastewater be delivered to the field at agronomic Tailwater management method: Bermed Crops grown and rotation: Crop Type	year round? [X] You crates and times? [X] You Plant Date	/es [] No /es [] No Harvest Date	
Can fresh water for irrigation purposes be delived to the field of Can process wastewater be delivered to the field at agronomic Tailwater management method: Bermed Crops grown and rotation: Crop Type Oats, silage-soft dough	year round? [X] You crates and times? [X] You Plant Date Early November	/es [] No /es [] No Harvest Date Late April	Acres Planted 4
Can fresh water for irrigation purposes be delived to the field of Can process wastewater be delivered to the field at agronomic Tailwater management method: Bermed Crops grown and rotation: Crop Type Oats, silage-soft dough Corn, silage	year round? [X] You crates and times? [X] You have been been been been been been been be	/es [] No /es [] No Harvest Date	4
Can fresh water for irrigation purposes be delived to the field of Can process wastewater be delivered to the field at agronomic Tailwater management method: Bermed Crops grown and rotation: Crop Type Oats, silage-soft dough Corn, silage Sudangrass, silage	year round? [X] You crates and times? [X] You Plant Date Early November	Yes [] No Yes [] No Harvest Date Late April Late August	4
Can fresh water for irrigation purposes be delived to the field of Can process wastewater be delivered to the field at agronomic Tailwater management method: Bermed Crops grown and rotation: Crop Type Oats, silage-soft dough Corn, silage Sudangrass, silage FIELD NAME: 3	year round? [X] You crates and times? [X] You have been been been been been been been be	Yes [] No Yes [] No Harvest Date Late April Late August	4
Can fresh water for irrigation purposes be delived to the field of Can process wastewater be delivered to the field at agronomic Tailwater management method: Bermed Crops grown and rotation: Crop Type Oats, silage-soft dough Corn, silage Sudangrass, silage FIELD NAME: 3 Cropable acres:	year round? [X] You crates and times? [X] You have been been been been been been been be	Yes [] No Yes [] No Harvest Date Late April Late August	4
Can fresh water for irrigation purposes be delived to the field of Can process wastewater be delivered to the field at agronomic Tailwater management method: Bermed Crops grown and rotation: Crop Type Oats, silage-soft dough Corn, silage Sudangrass, silage FIELD NAME: 3 Cropable acres:	year round? [X] You crates and times? [X] You have been been been been been been been be	Yes [] No Yes [] No Harvest Date Late April Late August Middle October	4
Can fresh water for irrigation purposes be delived to the field of Can process wastewater be delivered to the field at agronomic Tailwater management method: Bermed Crops grown and rotation: Crop Type Oats, silage-soft dough Corn, silage Sudangrass, silage FIELD NAME: 3 Cropable acres:	year round? [X] You crates and times? [X] You have been been been been been been been be	Yes [] No Yes [] No Harvest Date Late April Late August Middle October	4
Can fresh water for irrigation purposes be delived to the field of Can process wastewater be delivered to the field at agronomic Tailwater management method: Bermed Crops grown and rotation: Crop Type Oats, silage-soft dough Corn, silage Sudangrass, silage FIELD NAME: 3 Cropable acres:	plant Date Early November Early May Early September	Yes [] No Yes [] No Harvest Date Late April Late August Middle October Yes [X] No	4
Can fresh water for irrigation purposes be delived to the field of Can process wastewater be delivered to the field at agronomic Tailwater management method: Bermed Crops grown and rotation: Crop Type Oats, silage-soft dough Corn, silage Sudangrass, silage FIELD NAME: 3 Cropable acres:	Plant Date Early November Early May Early September	/es [] No /es [] No Harvest Date Late April Late August Middle October /es [X] No /es [] No	4
Can fresh water for irrigation purposes be delived to the field of Can process wastewater be delivered to the field at agronomic Tailwater management method: Bermed Crops grown and rotation: Crop Type Oats, silage-soft dough Corn, silage Sudangrass, silage FIELD NAME: 3 Cropable acres: 20 Predominant soil type: Loamy sand Do irrigation system head-to-head flow conditions exist on the Can fresh water for irrigation purposes be delived to the field of the conditions are simple to the field of the field of the conditions are simple to the field of the condition of the field of the condition of the field of the condition of the field of the field of the condition of the field of	Plant Date Early November Early May Early September	/es [] No /es [] No Harvest Date Late April Late August Middle October /es [X] No /es [] No	4
Can fresh water for irrigation purposes be delived to the field of Can process wastewater be delivered to the field at agronomic Tailwater management method: Bermed Crops grown and rotation: Crop Type Oats, silage-soft dough Corn, silage Sudangrass, silage Sudangrass, silage FIELD NAME: 3 Cropable acres:	Plant Date Early November Early May Early September	/es [] No /es [] No Harvest Date Late April Late August Middle October /es [X] No /es [] No	4
Can fresh water for irrigation purposes be delived to the field of Can process wastewater be delivered to the field at agronomic Tailwater management method: Bermed Crops grown and rotation: Crop Type Oats, silage-soft dough Corn, silage Sudangrass, silage FIELD NAME: 3 Cropable acres:	Plant Date Early November Early May Early September	/es [] No /es [] No Harvest Date Late April Late August Middle October /es [X] No /es [] No	4
Can fresh water for irrigation purposes be delived to the field of Can process wastewater be delivered to the field at agronomic Tailwater management method: Bermed Crops grown and rotation: Crop Type Oats, silage-soft dough Corn, silage Sudangrass, silage FIELD NAME: 3 Cropable acres:	Plant Date Early November Early May Early September Field? Early November Early May Early September	/es [] No /es [] No Harvest Date Late April Late August Middle October /es [] No /es [] No /es [] No	4 4

General Order No. R5-2007-0035, Attachment C July 1, 2009 deadline

Sudangrass, silage Early September Middle October

C. LAND APPLICATION AREA FIELDS AND PARCELS

Field name	Cropable acres	Total harvests	Parcel number
1	40	3	0057-0170-00100000
2	4	3	0057-0170-00070000
3	20	3	0057-0170-00060000
Land application area totals	64	9	

General Order No. R5-2007-0035, Attachment C July 1, 2009 deadline

NUTRIENT BUDGET

A. NUTRIENT BUDGET FOR CROP: 1 / Oats, silage-soft dough

Activity / Event		# o Event		N (lbs/acre % avai			Total N (lbs/acre)
Existing soil nutrient content Nutrient source: Soil Application method: Lab results			1	0.9 50%	-	.	0.0
Pre-irrigation prior to planting (with fertilizer) Nutrient source: Retention pond (lagoon) Application method: Pipeline	r fertilizer)		1	125. 35%	1	-	125.0
Irrigation Source	N (lbs	s/acre)	Р	(lbs/acre)	K (lbs/acre)	Runtime (hrs)	
Canal Water		0.0		0.0	0.0	10.0	
In season irrigation (with fertilizer) Nutrient source: Retention pond (lagoon) Application method: Pipeline	(lagoon)		1	50. 35%	1	-	50.0
Irrigation Source	N (lbs	/acre)	Р	(lbs/acre)	K (lbs/acre)	Runtime (hrs)	
Canal Water		0.0		0.0	0.0	10.0	
In season irrigation (with fertilizer) Nutrient source: Retention pond (lagoon) Application method: Pipeline			1	50. 35%	-		50.0
Irrigation Source	N (lbs	s/acre)	Р	(lbs/acre)	K (lbs/acre)	Runtime (hrs)	
Canal Water		0.0		0.0	0.0 0.0	10.0	

	Total N (lbs/acre)	Total P (lbs/acre)	Total K (lbs/acre)
Irrigation sources	0.0	0.0	0.0
Existing soil nutrient content	0.0	0.1	0.0
Plowdown credit	0.0	0.0	0.0
Commercial fertilizer	0.0	0.0	0.0
Dry manure	0.0	0.0	0.0
Liquid manure	225.0	36.0	495.0
Other	0.0	0.0	0.0
Atmospheric deposition	4.7		
Nutrients applied	229.7	36.1	495.0
Potential crop nutrient removal	193.2	30.8	240.8
Nutrient balance	36.5	5.3	254.2
Applied to removal ratio	1.19	1.17	2.06

Fresh water applied:	0.93 feet	Total harvests:	1

Nutrient Management Plan ReportGeneral Order No. R5-2007-0035, Attachment C July 1, 2009 deadline

NUTRIENT BUDGET FOR CROP: 1 / Corn, silage

Activity / Event		# of Events	(, ,		Total N (lbs/acre)
Existing soil nutrient content Nutrient source: Soil Application method: Lab results		•	0. 50%	1	.	0.0
Pre-irrigation prior to planting (with fertilizer) Nutrient source: Retention pond (lagoon) Application method: Pipeline		•	1 110. 35%	-		110.0
Irrigation Source	N (lbs	s/acre)	P (lbs/acre)	K (lbs/acre)	Runtime (hrs)	
Canal Water		0.0	0.0	0.0	10.0	
		0.0	0.0	0.0		
In season irrigation (no fertilizer)	1		0.	0.	0.0	0.0
Nutrient source: Water only Application method: Surface			0%	6 09	% 0%	
Irrigation Source	N (lbs	s/acre)	P (lbs/acre)	K (lbs/acre)	Runtime (hrs)	
Canal Water		0.0	0.0	0.0	10.0	
		0.0	0.0	0.0		
In season irrigation (with fertilizer) Nutrient source: Retention pond (lagoon) Application method: Pipeline		2	55. 35%	1		220.0
Irrigation Source	N (lbs	s/acre)	P (lbs/acre)	K (lbs/acre)	Runtime (hrs)	
Canal Water		0.0	0.0	0.0	10.0	
		0.0	0.0	0.0		

	Total N (lbs/acre)	Total P (lbs/acre)	Total K (lbs/acre)
Irrigation sources	0.1	0.0	0.0
Existing soil nutrient content	0.0	0.1	0.0
Plowdown credit	0.0	0.0	0.0
Commercial fertilizer	0.0	0.0	0.0
Dry manure	0.0	0.0	0.0
Liquid manure	330.0	49.0	660.0
Other	0.0	0.0	0.0
Atmospheric deposition	4.7		
Nutrients applied	334.7	49.1	660.0
Potential crop nutrient removal	256.0	41.6	275.2
Nutrient balance	78.7	7.5	384.8
Applied to removal ratio	1.31	1.18	2.40

Fresh water applied:	2.48 feet	Total harvests:	1
_	<u> </u>		

General Order No. R5-2007-0035, Attachment C July 1, 2009 deadline

NUTRIENT BUDGET FOR CROP: 1 / Sudangrass, silage

Activity / Event	E	# of events	N (lbs/acre % avail	, ,	, , ,	Total N (lbs/acre)
Existing soil nutrient content Nutrient source: Soil Application method: Lab results		1	0.0 50%	-		0.0
In season irrigation (with fertilizer) Nutrient source: Retention pond (lagoon) Application method: Pipeline		1	120.0 35%			120.0
Irrigation Source	N (lbs/ad	cre)	P (lbs/acre)	K (lbs/acre)	Runtime (hrs)	
Canal Water		0.0	0.0	0.0	7.0	
		0.0	0.0	0.0		

	Total N (lbs/acre)	Total P (lbs/acre)	Total K (lbs/acre)
Irrigation sources	0.0	0.0	0.0
Existing soil nutrient content	0.0	0.1	0.0
Plowdown credit	0.0	0.0	0.0
Commercial fertilizer	0.0	0.0	0.0
Dry manure	0.0	0.0	0.0
Liquid manure	120.0	20.0	240.0
Other	0.0	0.0	0.0
Atmospheric deposition	4.7		
Nutrients applied	124.7	20.1	240.0
Potential crop nutrient removal	110.0	17.0	120.0
Nutrient balance	14.7	3.1	120.0
Applied to removal ratio	1.13	1.18	2.00

Fresh water applied: 0.22 feet Total harvests: 1

NUTRIENT BUDGET FOR CROP: 2 / Oats, silage-soft dough

Activity / Event		# of Events	,	, ,	, , ,	Total N (lbs/acre)
Existing soil nutrient content Nutrient source: Soil Application method: Lab results		1	0. 50%	·		0.0
Pre-irrigation prior to planting (with fertilizer) Nutrient source: Retention pond (lagoon) Application method: Pipeline		1	125. 35%			125.0
Irrigation Source	N (lbs/	acre)	P (lbs/acre)	K (lbs/acre)	Runtime (hrs)	
Canal Water		0.0	0.0	0.0	1.0	
		0.0	0.0	0.0		

General Order No. R5-2007-0035, Attachment C July 1, 2009 deadline

NUTRIENT BUDGET FOR CROP (CONTINUED): 2 / Oats, silage-soft dough

Activity / Event	# o Event	\	, ,	, , ,	Total N (lbs/acre)
In season irrigation (with fertilizer) Nutrient source: Retention pond (lagoon) Application method: Pipeline		1 50.0 35%	-	-	50.0
Irrigation Source	N (lbs/acre)	P (lbs/acre)	K (lbs/acre)	Runtime (hrs)	
Canal Water	0.0	0.0	0.0	1.0	
	0.0	0.0	0.0		
In season irrigation (with fertilizer) Nutrient source: Retention pond (lagoon) Application method: Pipeline		1 50.0 35%	-	-	50.0
Irrigation Source	N (lbs/acre)	P (lbs/acre)	K (lbs/acre)	Runtime (hrs)	
Canal Water	0.0	0.0	0.0	1.0	
	0.0	0.0	0.0		

	Total N (lbs/acre)	Total P (lbs/acre)	Total K (lbs/acre)
Irrigation sources	0.0	0.0	0.0
Existing soil nutrient content	0.0	0.1	0.0
Plowdown credit	0.0	0.0	0.0
Commercial fertilizer	0.0	0.0	0.0
Dry manure	0.0	0.0	0.0
Liquid manure	225.0	36.0	495.0
Other	0.0	0.0	0.0
Atmospheric deposition	4.7		
Nutrients applied	229.7	36.1	495.0
Potential crop nutrient removal	193.2	30.8	240.8
Nutrient balance	36.5	5.3	254.2
Applied to removal ratio	1.19	1.17	2.06

Fresh water applied: 0.93 feet Total harvests: 1

NUTRIENT BUDGET FOR CROP: 2 / Corn, silage

Activity / Event	# of Events	N (lbs/acre) % avail.	P (lbs/acre) % avail.	K (lbs/acre) % avail.	Total N (lbs/acre)
Existing soil nutrient content Nutrient source: Soil	1	0.0 50%	0.1 50%	0.0 50%	0.0
Application method: Lab results					

General Order No. R5-2007-0035, Attachment C July 1, 2009 deadline

NUTRIENT BUDGET FOR CROP (CONTINUED): 2 / Corn, silage

Activity / Event	# c Even		/	, , ,	Total N (lbs/acre)
Pre-irrigation prior to planting (with fertilizer) Nutrient source: Retention pond (lagoon) Application method: Pipeline		1 110. 359	-		110.0
Irrigation Source	N (lbs/acre)	P (lbs/acre)	K (lbs/acre)	Runtime (hrs)	
Canal Water	0.0 0.0	0.0 0.0	0.0 0.0	1.0	
In season irrigation (no fertilizer) Nutrient source: Water only Application method: Surface		3 0.	-		0.0
Irrigation Source	N (lbs/acre)	P (lbs/acre)	K (lbs/acre)	Runtime (hrs)	
Canal Water	0.0	0.0	0.0	1.0	
In season irrigation (with fertilizer) Nutrient source: Retention pond (lagoon) Application method: Pipeline		4 55. 35%	-		220.0
Irrigation Source	N (lbs/acre)	P (lbs/acre)	K (lbs/acre)	Runtime (hrs)	
Canal Water	0.0	0.0	0.0	1.0	
	0.0	0.0	0.0		

	Total N (lbs/acre)	Total P (lbs/acre)	Total K (lbs/acre)
Irrigation sources	0.1	0.0	0.0
Existing soil nutrient content	0.0	0.1	0.0
Plowdown credit	0.0	0.0	0.0
Commercial fertilizer	0.0	0.0	0.0
Dry manure	0.0	0.0	0.0
Liquid manure	330.0	49.0	660.0
Other	0.0	0.0	0.0
Atmospheric deposition	4.7		
Nutrients applied	334.7	49.1	660.0
Potential crop nutrient removal	256.0	41.6	275.2
Nutrient balance	78.7	7.5	384.8
Applied to removal ratio	1.31	1.18	2.40

Fresh water applied:	2.48 feet	Total harvests:	•

NUTRIENT BUDGET FOR CROP: 2 / Sudangrass, silage

	# of	N (lbs/acre)	P (lbs/acre)	K (lbs/acre)	Total N
Activity / Event	Events	% avail.	% avail.	% avail.	(lbs/acre)

General Order No. R5-2007-0035, Attachment C July 1, 2009 deadline

NUTRIENT BUDGET FOR CROP (CONTINUED): 2 / Sudangrass, silage

Activity / Event		# of Events	,	, ,	, , ,	Total N (lbs/acre)
Existing soil nutrient content Nutrient source: Soil Application method: Lab results		1	0. 50%	·		0.0
In season irrigation (with fertilizer) Nutrient source: Retention pond (lagoon) Application method: Pipeline		1	120. 35%			120.0
Irrigation Source	N (lbs/	/acre)	P (lbs/acre)	K (lbs/acre)	Runtime (hrs)	
Canal Water		0.0	0.0	0.0	0.7	
		0.0	0.0	0.0		

	Total N (lbs/acre)	Total P (lbs/acre)	Total K (lbs/acre)
Irrigation sources	0.0	0.0	0.0
Existing soil nutrient content	0.0	0.1	0.0
Plowdown credit	0.0	0.0	0.0
Commercial fertilizer	0.0	0.0	0.0
Dry manure	0.0	0.0	0.0
Liquid manure	120.0	20.0	240.0
Other	0.0	0.0	0.0
Atmospheric deposition	4.7		
Nutrients applied	124.7	20.1	240.0
Potential crop nutrient removal	110.0	17.0	120.0
Nutrient balance	14.7	3.1	120.0
Applied to removal ratio	1.13	1.18	2.00

Fresh water applied: 0.22 feet Total harvests: 1

NUTRIENT BUDGET FOR CROP: 3 / Oats, silage-soft dough

Activity / Event		# of Events		, ,	, , ,	Total N (lbs/acre)
Existing soil nutrient content Nutrient source: Soil Application method: Lab results		•	0. 50%	-		0.0
Pre-irrigation prior to planting (with fertilizer) Nutrient source: Retention pond (lagoon) Application method: Pipeline		•	125. 35%			125.0
Irrigation Source	N (lbs	/acre)	P (lbs/acre)	K (lbs/acre)	Runtime (hrs)	
Canal Water		0.0	0.0	0.0	5.0	
		0.0	0.0	0.0		

General Order No. R5-2007-0035, Attachment C July 1, 2009 deadline

NUTRIENT BUDGET FOR CROP (CONTINUED): 3 / Oats, silage-soft dough

Activity / Event	# c Even	,	, , ,	, , ,	Total N (lbs/acre)
In season irrigation (with fertilizer) Nutrient source: Retention pond (lagoon) Application method: Pipeline		1 50. 35%	-		50.0
Irrigation Source	N (lbs/acre)	P (lbs/acre)	K (lbs/acre)	Runtime (hrs)	
Canal Water	0.0	0.0	0.0	5.0	
	0.0	0.0	0.0		
In season irrigation (with fertilizer) Nutrient source: Retention pond (lagoon) Application method: Pipeline		1 50. 35%	-		50.0
Irrigation Source	N (lbs/acre)	P (lbs/acre)	K (lbs/acre)	Runtime (hrs)	
Canal Water	0.0	0.0	0.0	5.0	
	0.0	0.0	0.0	_	

	Total N (lbs/acre)	Total P (lbs/acre)	Total K (lbs/acre)
Irrigation sources	0.0	0.0	0.0
Existing soil nutrient content	0.0	0.1	0.0
Plowdown credit	0.0	0.0	0.0
Commercial fertilizer	0.0	0.0	0.0
Dry manure	0.0	0.0	0.0
Liquid manure	225.0	36.0	495.0
Other	0.0	0.0	0.0
Atmospheric deposition	4.7		
Nutrients applied	229.7	36.1	495.0
Potential crop nutrient removal	193.2	30.8	240.8
Nutrient balance	36.5	5.3	254.2
Applied to removal ratio	1.19	1.17	2.06

Fresh water applied: 0.93 feet Total harvests: 1

NUTRIENT BUDGET FOR CROP: 3 / Corn, silage

Activity / Event	# of Events	N (lbs/acre) % avail.	P (lbs/acre) % avail.	K (lbs/acre) % avail.	Total N (lbs/acre)
Existing soil nutrient content Nutrient source: Soil Application method: Lab results	1	0.0 50%	0.1 50%	0.0 50%	0.0

General Order No. R5-2007-0035, Attachment C July 1, 2009 deadline

NUTRIENT BUDGET FOR CROP (CONTINUED): 3 / Corn, silage

Activity / Event		# of Events	`			Total N (lbs/acre)
Pre-irrigation prior to planting (with fertilizer) Nutrient source: Retention pond (lagoon) Application method: Pipeline			1 110. 35°	-	-	110.0
Irrigation Source	N (lbs	/acre)	P (lbs/acre)	K (lbs/acre)	Runtime (hrs)	
Canal Water		0.0	0.0 0.0	0.0 0.0	5.0	
In season irrigation (no fertilizer) Nutrient source: Water only Application method: Surface		,	0.09	-	-	0.0
Irrigation Source	N (lbs	/acre)	P (lbs/acre)	K (lbs/acre)	Runtime (hrs)	
Canal Water		0.0	0.0	0.0	5.0	
In season irrigation (with fertilizer) Nutrient source: Retention pond (lagoon) Application method: Pipeline		4	4 55. 359	-		220.0
Irrigation Source	N (lbs	/acre)	P (lbs/acre)	K (lbs/acre)	Runtime (hrs)	
Canal Water		0.0	0.0	0.0	5.0	

	Total N (lbs/acre)	Total P (lbs/acre)	Total K (lbs/acre)
Irrigation sources	0.1	0.0	0.0
Existing soil nutrient content	0.0	0.1	0.0
Plowdown credit	0.0	0.0	0.0
Commercial fertilizer	0.0	0.0	0.0
Dry manure	0.0	0.0	0.0
Liquid manure	330.0	34.6	452.4
Other	0.0	0.0	0.0
Atmospheric deposition	4.7		
Nutrients applied	334.7	34.7	452.4
Potential crop nutrient removal	256.0	41.6	275.2
Nutrient balance	78.7	-6.9	177.2
Applied to removal ratio	1.31	0.83	1.64

Fresh water applied: 2.48 feet Total harvests: 1

NUTRIENT BUDGET FOR CROP: 3 / Sudangrass, silage

	# of	N (lbs/acre)	P (lbs/acre)	K (lbs/acre)	Total N
Activity / Event	Events	% avail.	% avail.	% avail.	(lbs/acre)

General Order No. R5-2007-0035, Attachment C July 1, 2009 deadline

NUTRIENT BUDGET FOR CROP (CONTINUED): 3 / Sudangrass, silage

Activity / Event	# of Events	(/	\ \ .	, , ,	Total N (lbs/acre)
Existing soil nutrient content Nutrient source: Soil Application method: Lab results	-	1 0.0 50%	1		0.0
In season irrigation (with fertilizer) Nutrient source: Retention pond (lagoon) Application method: Pipeline	•	1 120.0 35%			120.0
Irrigation Source	N (lbs/acre)	P (lbs/acre)	K (lbs/acre)	Runtime (hrs)	
Canal Water	0.0	0.0	0.0	4.0	
	0.0	0.0	0.0		

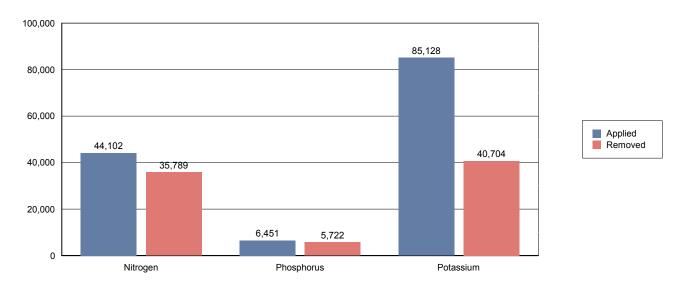
	Total N (lbs/acre)	Total P (lbs/acre)	Total K (lbs/acre)
Irrigation sources	0.0	0.0	0.0
Existing soil nutrient content	0.0	0.1	0.0
Plowdown credit	0.0	0.0	0.0
Commercial fertilizer	0.0	0.0	0.0
Dry manure	0.0	0.0	0.0
Liquid manure	120.0	20.0	240.0
Other	0.0	0.0	0.0
Atmospheric deposition	4.7		
Nutrients applied	124.7	20.1	240.0
Potential crop nutrient removal	110.0	17.0	120.0
Nutrient balance	14.7	3.1	120.0
Applied to removal ratio	1.13	1.18	2.00

Fresh water applied:	0.25 feet	Total harvests:	1
----------------------	-----------	-----------------	---

General Order No. R5-2007-0035, Attachment C July 1, 2009 deadline

NUTRIENT APPLICATIONS, POTENTIAL REMOVAL, AND BALANCE

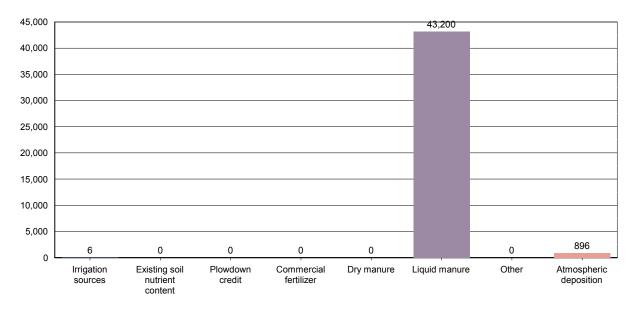
A. POUNDS OF NUTRIENT APPLIED VS. CROP REMOVAL POTENTIAL



	Total N (lbs)	Total P (lbs)	Total K (lbs)
Irrigation sources	6.3	0.0	0.0
Existing soil nutrient content	0.0	19.2	0.0
Plowdown credit	0.0	0.0	0.0
Commercial fertilizer	0.0	0.0	0.0
Dry manure	0.0	0.0	0.0
Liquid manure	43,200.0	6,432.0	85,128.0
Other	0.0	0.0	0.0
Atmospheric deposition	896.0		
Nutrients applied to all crops	44,102.3	6,451.2	85,128.0
Potential crop nutrient removal	35,788.8	5,721.6	40,704.0
Nutrient balance	8,313.5	729.6	44,424.0
Applied to removal ratio	1.23	1.13	2.09

General Order No. R5-2007-0035, Attachment C July 1, 2009 deadline

B. POUNDS OF NITROGEN APPLIED BY NUTRIENT SOURCE



	Total N (lbs)	Total P (lbs)	Total K (lbs)
Irrigation sources	6.3	0.0	0.0
Existing soil nutrient content	0.0	19.2	0.0
Plowdown credit	0.0	0.0	0.0
Commercial fertilizer	0.0	0.0	0.0
Dry manure	0.0	0.0	0.0
Liquid manure	43,200.0	6,432.0	85,128.0
Other	0.0	0.0	0.0
Atmospheric deposition	896.0		
Nutrients applied to all crops	44,102.3	6,451.2	85,128.0
Potential crop nutrient removal	35,788.8	5,721.6	40,704.0
Nutrient balance	8,313.5	729.6	44,424.0
Applied to removal ratio	1.23	1.13	2.09

General Order No. R5-2007-0035, Attachment C July 1, 2009 deadline

NUTRIENT BALANCE

A. WHOLE FARM BALANCE

	Total N (lbs)	Total P (lbs)	Total K (lbs)
Nutrients in storage from herd*			
Daily gross	1,298.3	217.1	709.4
Annual gross	473,891.7	79,232.7	258,914.9
Net to pond storage after ammonia losses (30% loss applied)	304,080.5	72,630.0	237,338.7
Net to drylot storage after ammonia losses (30% loss applied)	27,643.7	6,602.7	21,576.2
Net in storage (30% loss applied)	331,724.2	79,232.7	258,914.9
Irrigation sources	6.3	0.0	0.0
Atmospheric deposition	896.0		
Imports	0.0	0.0	0.0
Exports	283,067.5	59,784.4	220,701.2
Potential crop nutrient removal	35,788.8	5,721.6	40,704.0
Nutrient balance	13,770.2	13,726.7	-2,490.2
Nutrient balance ratio	1.38	3.40	0.94

^{*} Potassium excretion from milk cows and dry cows only.

General Order No. R5-2007-0035, Attachment C July 1, 2009 deadline

SAMPLING AND ANALYSIS PLAN

A. MANURE SAMPLING AND ANALYSIS PLAN

			Minimum data col	lection requirements
Frequency	Sampling Methods	Source	Field Analytes	Lab Analytes
Each application to each land application area	For each applied manure source, a composite sample per the "Approved Sampling Procedures for Nutrient and Groundwater Monitoring at Existing Milk Cow Dairies" will be collected. For each applied manure source, a scaled weight by truckload will be recorded.	Corral solids Settling basin solids	Date applied and total weight (tons) applied	Percent moisture
Each offsite export of manure	For each manure source exported, a composite sample "Approved Sampling Procedures for Nutrient and Groundwater Monitoring at Existing Milk Cow Dairies" will be collected. For each manure source exported, a scaled weight by truckload will be recorded.	Corral solids Settling basin solids	Date exported and total weight (tons) exported	Percent moisture

General Order No. R5-2007-0035, Attachment C July 1, 2009 deadline

A. MANURE SAMPLING AND ANALYSIS PLAN (CONTINUED)

			Minimum data collection requirements		
Frequency	Sampling Methods	Source	Field Analytes	Lab Analytes	
Annually	Annual estimation for total manure dry weight applied to each field will be quantified using the following: Dry weight applied from a source to a crop per application event = weight applied * (1 - (percent moisture / 100)) Dry weight applied to crop per application event = sum of dry weights applied from each source Dry weight applied to a crop = sum of dry weights applied during each application Dry weight applied to a field = sum of dry weights applied to each crop Annual estimation for total manure dry weight exported will be quantified using the following: Dry weight exported from a source per event = weight exported * (1 - (percent moisture / 100)) Dry weight exported per event = sum of dry weights exported from each source Dry weight exported to any offsite destination = sum of dry weights exported per event	Corral solids Settling basin solids	Total dry weight (tons) manure applied annually to each land application area, and total dry weight (tons) manure exported offsite annually	None required	

General Order No. R5-2007-0035, Attachment C July 1, 2009 deadline

A. MANURE SAMPLING AND ANALYSIS PLAN (CONTINUED)

			Minimum dat	a collection requirements
Frequency	Sampling Methods	Source	Field Analytes	Lab Analytes
Twice per year	For each manure source, a composite sample per the "Approved Sampling Procedures for Nutrient and Groundwater Monitoring at Existing Milk Cow Dairies" will be collected.	Corral solids Settling basin solids Freestall scrapings	None required	Total nitrogen, total phosphorus, total potassium, and percent moisture
Once every two years (biennially)	For each manure source, a composite sample per the "Approved Sampling Procedures for Nutrient and Groundwater Monitoring at Existing Milk Cow Dairies" will be collected.	List individual manure sources, e.g.: Corral solids Settling basin solids Freestall scrapings	None required	General minerals, including: calcium, magnesium, sodium, sulfate, chloride Fixed solids (ash)

B. PROCESS WASTEWATER SAMPLING AND ANALYSIS PLAN

Frequency	Sampling Methods		Minimum data collection requirements	
		Source	Field Analytes	Lab Analytes
Each application	For each pond, a composite or grab sample per the "Approved Sampling Procedures for Nutrient and Groundwater Monitoring at Existing Milk Cow Dairies" will be collected.	Wastewater storage	Date applied and volume (gallons or acre-inches) applied	None required
Anually	A composite or grab sample prior to blending with irrigation water per the "Approved Sampling Procedures for Nutrient and Groundwater Monitoring at Existing Milk Cow Dairies" will be collected.	Wastewater Storage	None required	pH, total dissolved solids, electrical conductivity, nitrate-nitrogen, ammonion-nitrogen, total Kjeldahl nitrogen, total phosphorus, and total potassium

General Order No. R5-2007-0035, Attachment C July 1, 2009 deadline

B. PROCESS WASTEWATER SAMPLING AND ANALYSIS PLAN (CONTINUED)

	Sampling Methods	Source	Minimum data collection requirements	
Frequency			Field Analytes	Lab Analytes
Once every two years (biennially)	For each pond, a composite or grab sample per the "Approved Sampling Procedures for Nutrient and Groundwater Monitoring at Existing Milk Cow Dairies" will be collected.	Wastewater Storage	None required	General minerals, including: calcium, magnesium, sodium, bicarbonate, carbonate, sulfate, and chloride
Quarterly during one application event	For field measurement: For each pond, a composite or grab sample per the "Approved Sampling Procedures for Nutrient and Groundwater Monitoring at Existing Milk Cow Dairies" will be collected. For laboratory analyses: For each pond, a composite or grab sample per the "Approved Sampling Procedures for Nutrient and Groundwater Monitoring at Existing Milk Cow Dairies" will be collected.	Wastewater Storage	Date applied and electrical conductivity	Nitrate-nitrogen (only when pond is aerated), un-ionized ammonia-nitrogen, total Kjeldahl nitrogen, total phosphorus, total potassium, and total dissolved solids

C. SOIL SAMPLING AND ANALYSIS PLAN

			Minimum data	collection requirements
Frequency	Sampling Methods	Source	Field Analytes	Lab Analytes

General Order No. R5-2007-0035, Attachment C July 1, 2009 deadline

C. SOIL SAMPLING AND ANALYSIS PLAN (CONTINUED)

			Minimum data collection requirements	
Frequency	Sampling Methods	Source	Field Analytes	Lab Analytes
Once every five years for each land application area (may be distributed over a 5-year period by sampling 20% of the land application areas annually)	For each field, a composite sample per the "Approved Sampling Procedures for Nutrient and Groundwater Monitoring at Existing Milk Cow Dairies" will be collected.	See LAA Table	None required	Soluble phosphorus
Fall pre-plant for each crop	For each field, a composite sample per the "Approved Sampling Procedures for Nutrient and Groundwater Monitoring at Existing Milk Cow Dairies" will be collected.	See LAA Table	None required	0 to 1 foot: Electrical conductivity, nitrate-nitrogen, soluble phosphorus, potassium, and organic matter 1 to 2 feet: Nitrate-nitrogen
Spring pre-plant for each crop	For each field, a composite sample per the "Approved Sampling Procedures for Nutrient and Groundwater Monitoring at Existing Milk Cow Dairies" will be collected.	See LAA Table	None required	0 to 1 foot: Nitrate-nitrogen and organic matter 1 to 2 foot: Nitrate-nitrogen

D. PLANT TISSUE SAMPLING AND ANALYSIS PLAN

			Minimum data collection requirements	
Frequency	Sampling Methods	Source	Field Analytes	Lab Analytes
Each crop harvest from each land application area	For each field and crop, a composite sample per the "Approved Sampling Procedures for Nutrient and Groundwater Monitoring at Existing Milk Cow Dairies" will be collected. For each field and crop, a scaled weight by truckload will be recorded.	See LAA Table	Date harvested and total weight (tons) of harvested material removed from each land application area	Percent wet weight of harvested plant removed Laboratory analyses for total nitrogen, total phosphorus, total potassium (expressed on a dry weight basis), fixed solids (ash), and percent moisture

General Order No. R5-2007-0035, Attachment C July 1, 2009 deadline

D. PLANT TISSUE SAMPLING AND ANALYSIS PLAN (CONTINUED)

			Minimum data collection requirements	
Frequency	Sampling Methods	Source	Field Analytes	Lab Analytes
Mid-season, as necessary to assess need for additional nitrogen fertilizer during the growing season (only required if Discharger wants to add fertilizer in excess of 1.4 times the nitrogen expected to be removed by the harvested portion of the crop)	For each field and crop, a composite sample per the "Approved Sampling Procedures for Nutrient and Groundwater Monitoring at Existing Milk Cow Dairies" will be collected.	See LAA Table	None required	Total nitrogen, expressed on a dry weight basis

E. IRRIGATION WATER SAMPLING AND ANALYSIS PLAN

	Sampling Methods		Minimum data collection requirements	
Frequency		Source	Field Analytes	Lab Analytes
Each fresh water irrigation event for each land application area	Canal - flow rate multiplied by runtime	Canal	Date applied and volume (gallons or acre-inches) applied	None required
One irrigation event during each irrigation season during actual irrigation events – for each irrigation water source (well and canal)	For each irrigation source, a grab sample per the "Approved Sampling Procedures for Nutrient and Groundwater Monitoring at Existing Milk Cow Dairies" will be collected. In lieu of sampling the irrigation water, the Discharger may provide equivalent data from the local irrigation district.	Canal	None required	Electrical conductivity, total dissolved solids, and total nitrogen

NUTRIENT MANAGEMENT PLAN REVIEW

A. NUTRIENT MANAGEMENT PLAN REVIEW

Person who created the NMP: Machado, Patrick See above for contact information.

Date the NMP was drafted: 04/28/2021

Person who approved the final NMP: Machado, Patrick

See above for contact information.

Date of NMP implementation: 04/28/2021

General Order No. R5-2007-0035, Attachment C July 1, 2009 deadline

ATTACHED MAP AND DOCUMENTATION REFERENCES

The following list, based upon user selections and data entries, describes the minimum required attachments that must be submitted with the Nutrient Management Plan for the reporting schedule of 'July 1, 2009'.

A. PRELIMINARY DAIRY FACILITY ASSESSMENT

The NMP will include the initial Preliminary Dairy Facility Assessment (Attachment A) and the annual updates as required by Monitoring and Reporting Program No. R5-2007-0035. Copies of these assessments shall be maintained for 10 years.

B. LAND AREA MAP(S)

Identify each land application area (under the Discharger's control, whether it is owned, rented, or leased, to which manure or process wastewater from the production area is or may be applied for nutrient recycling) on a single published base map

- 1. A field identification system (Assessor's Parcel Number; land application area; crops grown); indication if each land application is owned, rented, or leased by the Discharger; indication of what type of waste is applied (solid manure only, wastewater only, or both solid manure and wastewater); drainage flow direction in each field, nearby surface waters, and storm water discharge points; tailwater and storm water drainage controls; subsurface (tile) drainage systems (including discharge points and lateral extent); irrigation supply wells and groundwater monitoring wells; sampling locations for discharges of storm water and tailwater to surface water from the field.
- 2. Process wastewater conveyance structures, discharge points and discharge mixing points with irrigation water supplies; pumping facilities; flow meter locations; drainage ditches and canals, culverts, draining controls (berms, levees, etc.), and drainage easements.

-	
,	harger and within five miles of the dairy where neither process wastewater nor manure single published base map at an appropriate scale by the following:

- 1. Assessor's Parcel Number.
- 2. Total acreage.
- 3. Information on who owns or leases the field

Application area map reference number: Figure 3

Non-application area map reference number:	None

Setbacks, Buffers, and Other Alternatives to Protect Surface Water (see Technical Standard VII):

- 1. Identify all potential surface waters or conduits to surface water that are within 100 feet of any land application area.
- 2. For each land application area that is within 100 feet of a surface water or a conduit to surface water, identify the setback, vegetated buffer, or other alternative practice that will be implemented to protect surface water (Technical Standard VII).

Setbacks and buffers map reference number:	Figure 3

C. PROCESS WASTEWATER WRITTEN AGREEMENTS

Provide copies of written agreements with third parties that receive process wastewater for their own use from the Discharger's dairy (Technical Standards V.A.1 and V.A.3).

Nutrient Management Plan ReportGeneral Order No. R5-2007-0035, Attachment C July 1, 2009 deadline

SAMPLING AND ANALYSIS PLAN CERTIFICATION

A. DAIRY FACILITY INFORMATION			
Name of dairy or business operating the dai	ry: N & C Silveira Dairy		
Physical address of dairy:	·		
6025 Hultberg RD	Turlock	Stanislaus	95380
Physical Address Number and Street	City	County	Zip Code
Street and nearest cross street (if no address	ss):		
B. DOCUMENTATION OF QUALIFICATIONS A	AND PLAN DEVELOPMENT		
I certify that I meet the requirements as a c C of Waste Discharge Requirements Gener			
CCA # 385124			
TITLE/QUALIFICATIONS OF CERTIFIED NUTR	IENT MANAGEMENT SPECIAL	IST	5/25/2021
Naw Two			
SIGNATURE OF TRAINED PROFESSIONAL			DATE
Patrick Machado			
PRINT OR TYPE NAME			
7112 Metcalf WAY; Hughson, CA 95326			
MAILING ADDRESS			
(209) 678-6720			
PHONE NUMBER			
C. OWNER AND/OR OPERATOR CERTIFICAT	TION		
I certify under penalty of law that I have pe all attachments and that, based on my inqu that the information is true, accurate, ar information, including the possibility of fine a	iiry of those individuals imme nd complete. I am aware	diately responsible for obtaining	g the information, I believe
- Hand			
SIGNATURE OF OWNER OF FACILITY	SIGNA	TURE OF OPERATOR OF FACILI	TY
Natalino Silveira			
PRINT OR TYPE NAME	PRINT	OR TYPE NAME	
5/25/2021			
DATE	DATE		

Nutrient Management Plan ReportGeneral Order No. R5-2007-0035, Attachment C July 1, 2009 deadline

NUTRIENT BUDGET CERTIFICATION

A. DAIRY FACILITY INFORMATION			
Name of dairy or business operating the dair	y: N & C Silveira Dairy		
Physical address of dairy:			
6025 Hultberg RD	Turlock	Stanislaus	95380
Number and Street	City	County	Zip Code
Street and nearest cross street (if no address	3):		
B. DOCUMENTATION OF QUALIFICATIONS A	ND PLAN DEVELOPMENT		
I certify that I meet the requirements as a ce C of Waste Discharge Requirements Genera			
CCA # 385124			
TITLE/QUALIFICATIONS OF CERTIFIED NUTRI	ENT MANAGEMENT SPECIAL	ST	
THE TWILL			5/25/2021
SIGNATURE OF TRAINED PROFESSIONAL			DATE
Patrick Machado			
PRINT OR TYPE NAME			
7112 Metcalf WAY; Hughson, CA 95326 MAILING ADDRESS			
WAILING ADDRESS			
(209) 678-6720			
PHONE NUMBER			
C. OWNER AND/OR OPERATOR CERTIFICATI	ON		
I certify under penalty of law that I have persall attachments and that, based on my inquithat the information is true, accurate, and information, including the possibility of fine and	ry of those individuals imme d complete. I am aware i	diately responsible for obtaining	g the information, I believe
SIGNATURE OF OWNER OF FACILITY	SIGNA	TURE OF OPERATOR OF FACILIT	Υ
Natalino Silveira			
PRINT OR TYPE NAME	PRINT	OR TYPE NAME	
5/25/2021			
DATE	DATE		

General Order No. R5-2007-0035, Attachment C July 1, 2009 deadline

STATEMENTS OF COMPLETION

Waste Discharge Requirements General Order No. R5-2007-0035 for Existing Milk Cow Dairies (General Order) requires owners and operators of existing milk cow dairies (Dischargers) to develop and implement a Nutrient Management Plan for their land application areas (land under control of the Discharger, whether it is owned, rented, or leased, to which manure or process wastewater from the production area is or may be applied for nutrient cycling). The Discharger is required to maintain the NMP at the dairy, make the NMP available to Central Valley Water Board staff during their inspections, and submit the NMP to the Executive Officer upon request.

The General Order requires the Discharger to submit two Statements of Completion during development of the NMP. The Discharger may use this form to comply with the General Order requirement to submit one or both of these Statements of Completion. Parts A and E must be completed for each Statement of Completion. Parts B, C and D are to be completed for the Statements of Completion due by 1 July 2008, 31 December 2008 and 1 July 2009, respectively. Both the owner and the operator of the dairy must sign this form in Part E below.

A. DAIRY FACILITY INFORMATION

Name of dairy or business operating the dairy: $ \underline{\rm N} \& $	C Silveira Dairy			
6025 Hultberg RD	Turlock	Stanisla	us	95380
Number and Street	City	County		Zip Code
Street and nearest cross street (if no address):				
Operator name:		Telephone no.:		
			Landline	Cellular
Mailing Address Number and Street	City		State	Zip Code
Legal owner name: Silveira, Natalino		Telephone no.:	(209) 668-2728	(209) 678-2693
			Landline	Cellular
6025 Hultberg RD	Turlock		CA	95380
Mailing Address Number and Street	City		State	Zip Code

Nutrient Management Plan Report General Order No. R5-2007-0035, Attachment C July 1, 2009 deadline **B. STATEMENT OF COMPLETION DUE 1 JULY 2008** I have completed the following items of the Nutrient Management Plan (check the boxes of completed sections), which are due 1 July 2008: Item I.A.1 Land Application Information Identification of land used for manure application and needed information on a facility map. Information list for information provided on map above. Item I.C Land Application Information Copies of written third-party process wastewater agreements. Item I.D Land Application Information Identification of fields under control of the discharger within five miles of the dairy where neither process wastewater nor manure is applied. Item II Sampling and Analysis Plan Item IV Setbacks, Buffers, and Other Alternatives to Protect Surface Water Identification of all potential surface waters or conduits to surface waters within 100 feet of land application areas and appropriate protection. Identification of monitoring records that will be maintained as required in the production and land application areas. Has Item II (Sampling and Analysis Plan) of the Nutrient Management Plan been certified by a Certified Nutrient Management Specialist as required in the General Order? X Yes □ No

C. STATEMENT OF COMPLETION DUE 31 DECEMBER 2008

I have completed the following items of the Nutrient Management Plan (check the boxes of completed sections), which are due 31 December 2008:

Evaluation of the effectiveness of management practices used to control the discharge of waste constituents from land application areas by assessing the water quality monitoring results of discharges of manure, process wastewater, tailwater, subsurface (tile) drainage, or storm water from the land application areas.

D. STATEMENT OF COMPLETION DUE 1 JULY 2009

I have completed the following items of the Nutrient Management Plan (check the boxes of completed sections), which are due 1 July 2009:

Item I.A.2 Land Application Area Information

Identification of process wastewater conveyance, mixing and drainage information for each land application area on a facility map.

X Item III Nutrient Budget

Established planned rates of nutrient applications by crop based on nutrient monitoring results for each land application area.

Has Item III (Nutrient Budget) of the Nutrient Management Plan been certified by a Certified Nutrient Management Specialist as required in the General Order?

X	Yes	l No
N	I Yes	חואו ו

N & C Silveira Dairy | 6025 Hultberg RD | Turlock, CA 95380 | Stanislaus County | San Joaquin River Basin

General Order No. R5-2007-0035, Attachment C July 1, 2009 deadline

E. CERTIFICATION STATEMENT

I certify under penalty of law that I have completed the items of the Nutrient Management Plan that are checked in Parts B, C and/or D above for the dairy identified in Part A above and that the appropriate certified nutrient management specialist has certified the items requiring such certification as noted in part B and/or D above and that I have personally examined and am familiar with the information submitted in Parts A, B, C and D of this document and all attachments and that, based on my inquiry of those individuals immediately responsible for obtaining the information, I believe that the information is true, accurate, and complete. I am aware that there are significant penalties for submitting false information, including the possibility of fine and imprisonment.

_/ bus		
SIGNATURE OF OWNER OF FACILITY	SIGNATURE OF OPERATOR OF FACILITY	
Natalino Silveira		
PRINT OR TYPE NAME	PRINT OR TYPE NAME	
5/25/2021		
DATE	DATE	

Health Risk Assessment and Ambient Air Quality Analysis N&C Silveira Dairy Facility

6025 Hultberg Road Turlock, CA 95380 Stanislaus County

Prepared By:

Matt Daniel - Senior Consultant

TRINITY CONSULTANTS

4900 California Avenue, Suite 420A Bakersfield, CA 93309 661-282-2200

February 2022

Project 210505.0200



TABLE OF CONTENTS

1. EXECUTIVE SUMMARY	1-1
2. INTRODUCTION 2.1. Project Description	2-1 2-2
3. AMBIENT AIR QUALITY ANALYSIS	3-1
4. RISK ASSESSMENT METHODOLOGY 4.1. Hazard Identification	4-1 4-1
4.2. Exposure Assessment	4-3
4.2.1. Source Emissions and Characterization	4-4
4.2.3. HARP Post-Processing4.3. Risk Characterization	4-5
5. CONCLUSIONS	5-1
6. REFERENCES	6-2
APPENDIX A: EMISSION ESTIMATION WORKSHEETS	A-1
APPENDIX B: AERMOD AND HARP2 ELECTRONIC FILES	B-1

L IC	$\Gamma \cap$				ID		
LIS ⁻	ΙU	ь і	ы	lt)	IJK	т:	5

Figure 2-1. Location Map.....2-1

LIST OF TABLES

Table 2-1. Herd Configuration – Existing and Proposed	2-2
Table 3-1. Average Daily Criteria Pollutant Emissions	3-1
Table 4-1. Sources of Potential Emissions	4-1
Table 4-2. Chemicals of Potential Concern	4-2
Table 4-3. Risk Predicted By HARP	4-6
Table 4-4. Risk by Pollutant – Maximum Cancer Risk at Receptor #11	4-7
Table 4-5. Risk by Pollutant – Maximum Acute Noncancer Risk at Receptor #122	4-8
Table 4-6. Risk by Pollutant – Maximum Chronic Noncancer Risk at Receptor #16	4-9

This document contains the health risk assessment (HRA) and ambient air quality analysis (AAQA) performed on behalf of Sousa Engineering for the N&C Silveira Dairy facility operation in Stanislaus County, California. As part of the development requirements for the project, an assessment is required of the potential risk to the population attributable to emissions of hazardous air pollutants from the proposed dairy expansion and an ambient air quality analysis of the criteria pollutants compared to the California and national ambient air quality standards.

Emissions of hazardous air pollutants attributable to proposed construction activities, animal movement, manure management and on-site mobile sources were calculated using generally accepted emission factors and the California Emissions Estimator Model version 2020.4.0 (CalEEMod). Ambient air concentrations were predicted with dispersion modeling to arrive at a conservative estimate of increased individual carcinogenic risk that might occur as a result of continuous exposure over a 70-year lifetime. Similarly, concentrations of compounds with non-cancer adverse health effects were used to calculate hazard indices (HIs), which are the ratio of expected exposure to acceptable exposure.

The San Joaquin Valley Air Pollution Control District (SJVAPCD) has set the level of significance for carcinogenic risk to twenty in one million (20×10^{-6}), which is understood as the possibility of causing twenty additional cancer cases in a population of one million people. The level of significance for acute and chronic non-cancer risk is a hazard index of 1.0. The maximum predicted cancer risk among the modeled receptors is 7.71 in one million, which is below the significance level of twenty in one million. The maximum predicted acute and chronic non-cancer hazard indices among the modeled receptors are 0.336 and 0.085, respectively, which is below the significance level for chronic and acute significance level.

In accordance with the SJVAPCD's *Guide for Assessing and Mitigating Air Quality Impacts* (SJVAPCD 2015a) and polices (SJVAPCD 2015b; SJVAPCD 2015c) the potential health risk attributable to the proposed project is determined to be less than significant.

Emissions of criteria pollutants attributable to proposed construction activities animal movement, manure management and on-site mobile sources were calculated using generally accepted emission factors. The SJVAPCD has developed screening levels for requiring an AAQA. The SJVAPCD recommends that an AAQA be performed for all criteria pollutants when emissions of any criteria pollutant resulting from project construction or operational activities exceed the 100 pounds per day screening level, after compliance with Rule 9510 requirements and implementation of all enforceable mitigation measures. The proposed project's construction and operational activities will not exceed 100 pounds per day of any criteria pollutant that has an ambient air quality standard. Therefore, an AAQA is not required, and the proposed Project is considered less than significant for ambient air quality impacts.

This Health Risk Assessment (HRA) is provided as a service of Trinity Consultants, performed on behalf of Sousa Engineering for the N&C Silveira Dairy facility operation in Stanislaus County, California (**Figure 2-1**). As part of the development requirements for the property, an HRA and AAQA are required.



Figure 2-1. Location Map

2.1. PROJECT DESCRIPTION

The existing dairy is located at 6025 Hultberg Road in Turlock, California, which is in the County of Stanislaus. The facility will not be located within 1,000 feet of a K-12 school.

The proposed structure construction would occur within one phase. Construction would include the construction of a new animal housing structure totaling 32,480 square feet. Construction was estimated to take approximately six months, beginning within four years of issuance of a Conditional Use Permit (CUP).

After modification, the dairy will house approximately 1,580 head of cattle. The existing and proposed herd configuration is provided in Table 2-1. The dairy will continue to operate 24 hours per day and 365 days per year.

Table 2-1. Herd Configuration - Existing and Proposed

Cow Type	Current	Proposed	Increment
Milk Cows	990	1,400	410
Dry Cows	70	100	30
Bred Heifers 15-24 mos.	50	80	30
Heifers 7-14 mos.	0	0	0
Heifers 4-6 mos.	0	0	0
Calves 0-3 mos.	0	0	0
Bulls	0	0	0
TOTAL	1,110	1,580	470

As stated in the GAMAQI (2015, p 96-97), SJVAPCD has developed screening levels for requiring an Ambient Air Quality Analysis (AAQA). The SJVAPCD recommends that an AAQA be performed for all criteria pollutants when emissions of any criteria pollutant resulting from project construction or operational activities exceed the 100 pounds per day screening level, after compliance with Rule 9510 requirements and implementation of all enforceable mitigation measures.

As shown below in **Table 3-1**, average daily emissions for construction and operational activities associated with this Project would not exceed 100 pounds per day for any criteria pollutant that has an ambient air quality standard. *Therefore, an AAQA is not required for this Project.*

Table 3-1. Average Daily Criteria Pollutant Emissions

Emissions Source		Pollu	tant (lbs/c	lay)	
	NOX	CO	SOX	PM ₁₀	PM _{2.5}
Construction Emissions					
Year 2023	5.55	5.46	0.01	0.53	0.35
Operational Emissions					
Cow Housing	-	-	-	-1.11	-0.13
Mobile Sources	0.07	0.66	0.001	0.004	0.004
Total Average Daily Operational Emissions	0.07	0.66	0.002	-1.106	-0.126
SJVAPCD AAQA Screening Threshold	100	100	100	100	100
Is Threshold Exceeded?	No	No	No	No	No

This section describes the methodology used to predict the potential health risk to the population attributable to emissions of hazardous air pollutants from the proposed expansion of the dairy operation.

4.1. HAZARD IDENTIFICATION

The basis for evaluating potential health risk is the identification of sources of hazardous air pollutants (HAPs). The proposed dairy expansion will include sources with the potential to emit HAPs.

Construction equipment sources include diesel-fueled dozers, loaders, backhoes, excavators, graders, cranes, forklifts, generator sets, concrete/industrial saws, and welders. CalEEMod default equipment listing for general heavy industrial usages were utilized. Default horsepower, daily operating hours, and load factors were also used. Operational mobile sources include a diesel-fueled solids manure removal trucks, feed loading tractor, a bedding delivery tractor, and a feed delivery tractor. Other diesel-fueled sources that will not have an increase in usage as a result of the Project are manure scraping tractor manure scraping tractor, milk tankers, and commodity delivery trucks. There will also be emissions from the housing barns, milk barn, lagoons, solid manure storage and land application areas associated with increased herd size. HRA emission sources are listed in **Table 4-1**.

Source ID Description SMTI Solid Manure Truck Idling **SMTT** Solid Manure Truck Travel FLT Feed Loading Tractor **FBDT** Feed and Bedding Delivery Tractor LB1-2 **Loafing Barns** FSB1-6 Free Stall Barns MILK1 Milk Parlor LAGOON1-3 Lagoons Solid Manure Storage SMS LLA1-2 **Liquid Land Application** SLA1-2 Solids Land Application

Table 4-1. Sources of Potential Emissions

Table 4-2 lists the toxic substances emitted from each of these activities and also presents the classification of these species as to their potential for producing carcinogenic and non-cancer acute or chronic health impacts, if any.

Construction Activities

CONST1

Table 4-2. Chemicals of Potential Concern

CAC	Dollatout	Commo	Company	Non-	Cancer
CAS	Pollutant	Source	Cancer	Acute	Chronic
9901	Diesel Exhaust, Particulate Matter	Tractors, Diesel Trucks	X		X
9960	Sulfates	Animal Movement		X	X
50000	Formaldehyde	Animal Movement	X	X	X
56235	Carbon tetrachloride	Animal Movement, Lagoons	X	X	X
67630	Isopropyl Alcohol	Animal Movement		X	Х
67663	Chloroform	Animal Movement, Lagoons	X	X	Х
71432	Benzene	Animal Movement, Lagoons	X	X	X
71556	1,1,1-trichloroethane	Lagoons		X	X
74873	Methyl Chloride	Animal Movement	Х	X	X
75003	Ethyl Chloride	Animal Movement			X
75070	Acetaldehyde	Animal Movement	X		X
75150	Carbon disulfide	Animal Movement		X	X
75252	Tribromomethane *	Lagoons			
75694	Trichloromonofluoromethane *				
76131	1,1,2-Trichloro-1,2,2- trifluoroethane				X
78933		Lagoons		v	X
	Methyl Ethyl Ketone (MEK)	Animal Movement, Lagoons Animal Movement	X	X	Λ
79005	1,1,2-Trichloroethane		1		V
79016 79345	Trichloroethylene	Animal Movement, Lagoons Animal Movement	X		X
91203	1,1,2,2-Tetrachloroethane	Animal Movement Animal Movement	X		X
95501	Naphthalene 1,2-Dichlorobenzene *		Λ		Λ
95636		Animal Movement, Lagoons			
	1,2,4-Trichlorobenzene *	Lagoons Animal Movement	v		v
96128	1,2-Dibromo-3-chloropropane		X		X
96184 98828	1,2,3-Trichloropropane * Cumene *	Animal Movement			
100414		Animal Movement Animal Movement			V
100414	Ethylbenzene			X	X
100425	Styrene Rongyl chloride	Animal Movement, Lagoons	X		
100447 106467	Benzyl chloride	Animal Movement		X	X
	1,4-Dichlorobenzene	Animal Movement, Lagoons	X		
106934	1,2-Dibromoethane (EDB)	Animal Movement	X		X
106990	1,3-Butadiene	Lagoons Animal Movement			X
107062	1,2-Dichloroethane (EDC)		X		
107131	Acrylonitrile Vinyl acetate	Animal Movement Animal Movement, Lagoons	X		X
108054	Vinyl acetate				Λ
108101	Methyl Isobutyl Ketone *	Animal Movement, Lagoons		v	v
108883	Toluene	Animal Movement, Lagoons		X	X
108907	Chlorobenzene	Animal Movement			X
110543	Hexane Cooleh avana *	Animal Movement			X
110827	Cyclohexane *	Animal Movement, Lagoons			***
115071	Propylene	Lagoons			X

CAC	D. H. c.			Non-	Cancer
CAS	Pollutant	Source	Cancer	Acute	Chronic
120821	1,2,4-Trichlorobenzene *	Animal Movement			
123728	Butyraldehyde *	Animal Movement			
123911	1,4 Dioxane	Animal Movement	X	X	X
127184	Tetrachloroethene	Animal Movement	X	X	X
541731	1,3-Dichlorobenzene *	Animal Movement, Lagoons			
764410	t-1,4-Dichloro-2-butene *	Animal Movement			
1330207	Xylene Isomers	Animal Movement, Lagoons		X	X
4170303	Crotonaldehyde *	Animal Movement			
7429905	Aluminum *	Animal Movement			
7439921	Lead	Animal Movement	X		
7439965	Manganese	Animal Movement			X
7439976	Mercury	Animal Movement		X	X
7440020	Nickel	Animal Movement	X	X	X
7440360	Antimony *	Animal Movement			
7440382	Arsenic	Animal Movement	X	X	X
7440393	Barium *	Animal Movement			
7440439	Cadmium	Animal Movement	X		X
7440473	Chromium *	Animal Movement			
7440508	Copper	Animal Movement		X	X
7440622	Vanadium	Animal Movement	X		
7440666	Zinc	Animal Movement			X
7664417	Ammonia	Animal Movement, Lagoons		X	X
/00441/	Ammonia	Wastewater Application		Λ	Λ
7723140	Phosphorus *	Animal Movement			
7726956	Bromine	Animal Movement			X
7782492	Selenium	Animal Movement			X
7782505	Chlorine	Animal Movement		X	X
18540299	Hexavalent Chromium	Animal Movement	X	X	X

^{*}Health risk assessment values have not yet been assigned for this chemical.

4.2. EXPOSURE ASSESSMENT

4.2.1. Source Emissions and Characterization

Peak one-hour emission rates and annual-averaged emission rates were calculated for all pollutants for each modeled source. Emissions attribute to animal movement and manure management were estimated by the SJVAPCD using PM_{10} emission factors and HAPs speciation spreadsheets. The project applicant provided cattle numbers. Emissions for tractors were calculated using the EPA's *Nonroad Compression-Ignition Engines - Exhaust Emission Standards* for the appropriate engine horsepower (HP) and year and load factors for the appropriate engine horsepower from California Emissions Estimator Model (CalEEMod) Appendix D, Tables 3.3 and 3.4. Diesel truck running and idling emissions are based on EMFAC2021 emission factors specific to Stanislaus County for vehicle category "T7 Single Other Class 8." Diesel trucks were assumed to have 15 minutes of idling per visit. The lagoon's H_2S emissions calculations are based on the surface area of the lagoon. As there

will be no increase in the surface area of the existing lagoons, there will be no increase in H_2S emission associated with the proposed expansion.

The actual total construction activities were estimated to be six months. Therefore, a six-month exposure HRA was conducted and added to the operational HRA results. Construction emissions will be restricted to occur between the hours of 7am and 5pm.

The calculation worksheets and CalEEMod output files for the emissions are provided in **Appendix A**. Hourly and annual emissions for each source are also provided in the HARP output files, electronic copies of which are provided in **Appendix B**.

4.2.2. Dispersion Modeling

A version of EPA's AMS/EPA Regulatory Model - AERMOD (recompiled for the Lakes ISC-AERMOD View interface) was used to predict the dispersion of emissions from the dairy expansion. The construction activities, animal housing areas, milk barn, lagoons, solid manure storage and land application areas were modeled as area sources. Unit emission rates for the area sources of 1 g/sec divided by the area of the source were input into AERMOD. The travel route for the feed delivery tractor, bedding delivery tractor, and manure removal trucks were modeled as line sources, which represents a series of volume sources, with a unit emission rate of 1 g/sec. The feed loading tractor and manure removal truck idling were modeled as point sources, with a unit emission rate of 1 g/sec. Modeled sources are identified in **Table 4-1**.

All of the AERMOD regulatory default parameters were employed. Rural dispersion parameters were used because the facility and surrounding land are considered "rural" under the Auer land use classification method. The AERMOD files are provided in electronic format in **Appendix B**.

4.2.2.1. Meteorological Data

The SJVAPCD provided meteorological data for Modesto, California to be used for projects within Stanislaus County. SJVAPCD-approved, AERMET processed meteorological datasets for calendar years 2013 through 2017¹ was input into AERMOD. This was the most recent available dataset available at the time the modeling runs were conducted.

4.2.2.2. Receptors

Existing land uses in the area where the proposed dairy expansion will be located are predominantly agriculture. There are scattered rural residences in the general area of the project; most of which are associated with local agricultural operations. A total of 257 off-site receptors of residences and workers were assessed during the preparation of this HRA. Coordinates for the point of maximum impact (PMI) receptors are provided in **Table 4-3**.

4.2.3. HARP Post-Processing

The files generated in AERMOD were uploaded to the Air Dispersion Modeling and Risk Assessment Tool (ADMRT) program in the Hotspots Analysis and Reporting Program Version 2 (HARP 2) (CARB 2015). ADMRT post-processing was used to assess the potential for excess cancer risk and chronic and acute non-cancer effects using the most recent health effects data from the California EPA Office of Environmental Health Hazard Assessment (OEHHA). ADMRT site parameters were set for mandatory minimum exposure pathways for

¹ Provided via website, San Joaquin Valley Air Pollution Control District (SJVAPCD), ftp://12.219.204.27/public/Modeling/Meteorological Data/AERMET v16216/Modesto 23258/

carcinogenic risk. The deposition rate was set to 0.02 m/s. Risk reports were generated for carcinogenic risk, non-carcinogenic chronic risk and non-carcinogenic acute risk. Site parameters are included in the HARP output files.

4.3. RISK CHARACTERIZATION

For permitting and CEQA purposes, SJVAPCD has set the level of significance for carcinogenic risk at 20 in one million, which is understood as the possibility of causing twenty additional cancer cases in a population of one million people (SJVAPCD 2015b). The level of significance for chronic and acute non-cancer risk is a hazard index of one (SJVAPCD 2015c).

HARP 2 post-processing was used to assess the potential for the following: excess cancer risk, acute non-cancer effects, and chronic non-cancer effects. Total cancer risk was predicted for inhalation and non-inhalation pathways at each receptor. The hazard index is computed by endpoint as the sum of the hazard indices for all relevant pollutants, the highest of which is designated as the total hazard index.

The carcinogenic risk predicted at the potentially impacted receptors does not exceed the significance level of twenty in one million (20×10^{-6}). The health hazard index (HI) for chronic and acute non-cancer risk is below the significance level of 1.0 at all modeled receptors. The excess cancer risk, acute non-cancer HI, and chronic non-cancer HI for the maximum modeled receptor are provided in **Table 4-3**. The HARP2 output files for cancer, acute, and chronic risks are provided in electronic format on **Appendix B**.

As shown below in **Table 4-3**, the maximum predicted cancer risk is 7.71E-06. Cancer risks are primarily attributable to emissions of naphthalene and DPM through the inhalation pathway. Carcinogenic risks are tabulated by pollutant in **Table 4-4**.

The maximum predicted acute non-cancer hazard index is 0.336. Acute risks are primarily attributable to emissions of ammonia, which affects the respiratory system and eyes. Acute risks are tabulated by pollutant in **Table 4-5**.

The maximum predicted chronic non-cancer hazard index is 0.085. Chronic risks, tabulated by pollutant in **Table 4-6**, are primarily attributable to emissions of ammonia which affect the respiratory system.

Table 4-3. Risk Predicted By HARP

	Maximum Lifetime Excess Cancer Risk	Maximum Non-Cancer Chronic Hazard Index	Maximum Non-Cancer Acute Hazard Index
Construction	5.06E-07	1.15E-03	0.00E+00
Operational	7.20E-06	8.38E-02	3.36E-01
Total	7.71E-06	8.50E-02	3.36E-01
Receptor #, Name	1, Off-Site Residence	2, Off-Site Residence	230, Off-site Worker
UTM Easting (m)	686190.70	686261.88	686027.42
UTM Northing (m)	4145036.43	4145351.24	4145588.51

Table 4-4. Risk by Pollutant - Maximum Cancer Risk at Receptor #1

CHEM	INHAL	SOIL	DERM	MOTHER	WATER	FISH	CROP	BEEF	DAIRY	PIG	СНІСК	EGG	TOTAL
DieselExhPM	7.68E-07	0.00E+00	0.00E+00	0.00E+00	0.00E+00	0.00E+00	0.00E+00	0.00E+00	0.00E+00	0.00E+00	0.00E+00	0.00E+00	7.68E-07
Arsenic	4.47E-09	2.42E-08	1.03E-09	0.00E+00	0.00E+00	0.00E+00	0.00E+00	0.00E+00	0.00E+00	0.00E+00	0.00E+00	0.00E+00	2.97E-08
Cr(VI)	8.32E-09	3.52E-10	5.01E-12	0.00E+00	0.00E+00	0.00E+00	0.00E+00	0.00E+00	0.00E+00	0.00E+00	0.00E+00	0.00E+00	8.67E-09
Lead	3.42E-11	2.99E-10	6.38E-12	3.28E-12	0.00E+00	0.00E+00	0.00E+00	0.00E+00	0.00E+00	0.00E+00	0.00E+00	0.00E+00	3.43E-10
Nickel	1.48E-10	0.00E+00	0.00E+00	0.00E+00	0.00E+00	0.00E+00	0.00E+00	0.00E+00	0.00E+00	0.00E+00	0.00E+00	0.00E+00	1.48E-10
TetraClEthane	7.90E-07	7.90E-07 0.00E+00	0.00E+00	0.00E+00	0.00E+00	0.00E+00	0.00E+00	0.00E+00	0.00E+00	0.00E+00	0.00E+00	0.00E+00	7.90E-07
1,1,2TriClEthan	6.14E-08	6.14E-08 0.00E+00	0.00E+00	0.00E+00	0.00E+00	0.00E+00	0.00E+00	0.00E+00	0.00E+00	0.00E+00	0.00E+00	0.00E+00	6.14E-08
DBCP	2.53E-07	0.00E+00	0.00E+00	0.00E+00	0.00E+00	0.00E+00	0.00E+00	0.00E+00	0.00E+00	0.00E+00	0.00E+00	0.00E+00	2.53E-07
1,4-Dioxane	1.05E-07	0.00E+00	0.00E+00	0.00E+00	0.00E+00	0.00E+00	0.00E+00	0.00E+00	0.00E+00	0.00E+00	0.00E+00	0.00E+00	1.05E-07
p-DiClBenzene	2.53E-07	0.00E+00	0.00E+00	0.00E+00	0.00E+00	0.00E+00	0.00E+00	0.00E+00	0.00E+00	0.00E+00	0.00E+00	0.00E+00	2.53E-07
Acetaldehyde	3.56E-08	3.56E-08 0.00E+00	0.00E+00	0.00E+00	0.00E+00	0.00E+00	0.00E+00	0.00E+00	0.00E+00	0.00E+00	0.00E+00	0.00E+00	3.56E-08
Acrylonitrile	1.02E-06	1.02E-06 0.00E+00	0.00E+00	0.00E+00	0.00E+00	0.00E+00	0.00E+00	0.00E+00	0.00E+00	0.00E+00	0.00E+00	0.00E+00	1.02E-06
Benzene	5.64E-08	5.64E-08 0.00E+00	0.00E+00	0.00E+00	0.00E+00	0.00E+00	0.00E+00	0.00E+00	0.00E+00	0.00E+00	0.00E+00	0.00E+00	5.64E-08
Benzyl Chloride	6.46E-07	0.00E+00	0.00E+00	0.00E+00	0.00E+00	0.00E+00	0.00E+00	0.00E+00	0.00E+00	0.00E+00	0.00E+00	0.00E+00	6.46E-07
CC14	6.45E-09	0.00E+00	0.00E+00	0.00E+00	0.00E+00	0.00E+00	0.00E+00	0.00E+00	0.00E+00	0.00E+00	0.00E+00	0.00E+00	6.45E-09
Chloroform	1.82E-09	0.00E+00	0.00E+00	0.00E+00	0.00E+00	0.00E+00	0.00E+00	0.00E+00	0.00E+00	0.00E+00	0.00E+00	0.00E+00	1.82E-09
Ethyl Benzene	1.22E-08	0.00E+00	0.00E+00	0.00E+00	0.00E+00	0.00E+00	0.00E+00	0.00E+00	0.00E+00	0.00E+00	0.00E+00	0.00E+00	1.22E-08
EDB	4.69E-07	4.69E-07 0.00E+00	0.00E+00	0.00E+00	0.00E+00	0.00E+00	0.00E+00	0.00E+00 0.00E+00	0.00E+00	0.00E+00	0.00E+00	0.00E+00	4.69E-07
EDC	3.67E-08	3.67E-08 0.00E+00	0.00E+00	0.00E+00	0.00E+00	0.00E+00	0.00E+00	0.00E+00	0.00E+00	0.00E+00	0.00E+00	0.00E+00	3.67E-08
Formaldehyde	2.57E-08	0.00E+00	0.00E+00	0.00E+00	0.00E+00	0.00E+00	0.00E+00	0.00E+00	0.00E+00	0.00E+00	0.00E+00	0.00E+00	2.57E-08
Naphthalene	2.69E-06	0.00E+00	0.00E+00	0.00E+00	0.00E+00	0.00E+00	0.00E+00	0.00E+00	0.00E+00	0.00E+00	0.00E+00	0.00E+00	2.69E-06
Perc	4.32E-07	0.00E+00	0.00E+00	0.00E+00	0.00E+00	0.00E+00	0.00E+00	0.00E+00	0.00E+00	0.00E+00	0.00E+00	0.00E+00	4.32E-07
TCE	9.00E-09	0.00E+00	0.00E+00	0.00E+00	0.00E+00	0.00E+00	0.00E+00	0.00E+00	0.00E+00	0.00E+00	0.00E+00	0.00E+00	9.00E-09
SUM	7.68E-06 2.48E-08	2.48E-08	1.04E-09	3.28E-12	0.00E+00	0.00E+00	0.00E+00 0.00E+00 0.00E+00	0.00E+00	0.00E+00	0.00E+00	0.00E+00	0.00E+00	7.71E-06

Table 4-5. Risk by Pollutant - Maximum Acute Noncancer Risk at Receptor #230

СНЕМ	CV	CNS	IMMUN	KIDNEY	ATIS	REPRO /DEVEL	RESP	NIMS	EYE	BONE /TEETH	ENDO	BLOOD	ODOR	GENERAL	MAX
Arsenic	3.58E-04	3.58E-04	0.00E+00	0.00E+00	0.00E+00	3.58E-04	0.00E+00	0.00E+00	0.00E+00	0.00E+00	0.00E+00	0.00E+00	0.00E+00	0.00E+00	3.58E-04
Copper	0.00E+00	0.00E+00	0.00E+00	0.00E+00	0.00E+00	0.00E+00	5.90E-06	0.00E+00	0.00E+00	0.00E+00	0.00E+00	0.00E+00	0.00E+00	0.00E+00	5.90E-06
Mercury	0.00E+00	2.98E-05	0.00E+00	0.00E+00	0.00E+00	2.98E-05	0.00E+00	0.00E+00	0.00E+00	0.00E+00	0.00E+00	0.00E+00	0.00E+00	0.00E+00	2.98E-05
Nickel	0.00E+00	0.00E+00	1.56E-04	0.00E+00	0.00E+00	0.00E+00	0.00E+00	0.00E+00	0.00E+00	0.00E+00	0.00E+00	0.00E+00	0.00E+00	0.00E+00	1.56E-04
SULFATES	0.00E+00	0.00E+00	0.00E+00	0.00E+00	0.00E+00	0.00E+00	2.71E-04	0.00E+00	0.00E+00	0.00E+00	0.00E+00	0.00E+00	0.00E+00	0.00E+00	2.71E-04
Vanadium	0.00E+00	0.00E+00	0.00E+00	0.00E+00	0.00E+00	0.00E+00	4.47E-06	0.00E+00	4.47E-06	0.00E+00	0.00E+00	0.00E+00	0.00E+00	0.00E+00	4.47E-06
NH3	0.00E+00	0.00E+00	0.00E+00	0.00E+00	0.00E+00	0.00E+00	3.28E-01	0.00E+00	3.28E-01	0.00E+00	0.00E+00	0.00E+00	0.00E+00	0.00E+00	3.28E-01
1,4-Dioxane	0.00E+00	0.00E+00	0.00E+00	0.00E+00	0.00E+00	0.00E+00	1.94E-04	0.00E+00	1.94E-04	0.00E+00	0.00E+00	0.00E+00	0.00E+00	0.00E+00	1.94E-04
Acetaldehyde	0.00E+00	0.00E+00	0.00E+00	0.00E+00	0.00E+00	0.00E+00	1.21E-03	0.00E+00	1.21E-03	0.00E+00	0.00E+00	0.00E+00	0.00E+00	0.00E+00	1.21E-03
Benzene	0.00E+00	0.00E+00	3.25E-03	0.00E+00	0.00E+00	3.25E-03	0.00E+00	0.00E+00	0.00E+00	0.00E+00	0.00E+00	3.25E-03	0.00E+00	0.00E+00	3.25E-03
Benzyl Chloride	0.00E+00	0.00E+00	0.00E+00	0.00E+00	0.00E+00	0.00E+00	2.21E-03	0.00E+00	2.21E-03	0.00E+00	0.00E+00	0.00E+00	0.00E+00	0.00E+00	2.21E-03
CS2	0.00E+00	1.54E-04	0.00E+00	0.00E+00	0.00E+00	1.54E-04	0.00E+00	0.00E+00	0.00E+00	0.00E+00	0.00E+00	0.00E+00	0.00E+00	0.00E+00	1.54E-04
CC14	0.00E+00	4.12E-06	0.00E+00	0.00E+00	4.12E-06	4.12E-06	0.00E+00	0.00E+00	0.00E+00	0.00E+00	0.00E+00	0.00E+00	0.00E+00	0.00E+00	4.12E-06
Chloroform	0.00E+00	1.16E-04	0.00E+00	0.00E+00	0.00E+00	1.16E-04	1.16E-04	0.00E+00	0.00E+00	0.00E+00	0.00E+00	0.00E+00	0.00E+00	0.00E+00	1.16E-04
Formaldehyde	0.00E+00	0.00E+00	0.00E+00	0.00E+00	0.00E+00	0.00E+00	0.00E+00	0.00E+00	3.29E-03	0.00E+00	0.00E+00	0.00E+00	0.00E+00	0.00E+00	3.29E-03
Isopropyl Alcoh	0.00E+00	0.00E+00	0.00E+00	0.00E+00	0.00E+00	0.00E+00	1.04E-04	0.00E+00	1.04E-04	0.00E+00	0.00E+00	0.00E+00	0.00E+00	0.00E+00	1.04E-04
MEK	0.00E+00	0.00E+00	0.00E+00	0.00E+00	0.00E+00	0.00E+00	1.66E-04	0.00E+00	1.66E-04	0.00E+00	0.00E+00	0.00E+00	0.00E+00	0.00E+00	1.66E-04
Perc	0.00E+00	1.42E-04	0.00E+00	0.00E+00	0.00E+00	0.00E+00	1.42E-04	0.00E+00	1.42E-04	0.00E+00	0.00E+00	0.00E+00	0.00E+00	0.00E+00	1.42E-04
Styrene	0.00E+00	0.00E+00	0.00E+00	0.00E+00	0.00E+00	1.45E-05	1.45E-05	0.00E+00	1.45E-05	0.00E+00	0.00E+00	0.00E+00	0.00E+00	0.00E+00	1.45E-05
Toluene	0.00E+00	6.79E-05	0.00E+00	0.00E+00	0.00E+00	0.00E+00	6.79E-05	0.00E+00	6.79E-05	0.00E+00	0.00E+00	0.00E+00	0.00E+00	0.00E+00	6.79E-05
Xylenes	0.00E+00	2.43E-05	0.00E+00	0.00E+00	0.00E+00	0.00E+00	2.43E-05	0.00E+00	2.43E-05	0.00E+00	0.00E+00	0.00E+00	0.00E+00	0.00E+00	2.43E-05
SUM	3.58E-04	8.96E-04	3.41E-03	0.00E+00	4.12E-06	3.93E-03	3.33E-01	0.00E+00	3.36E-01	0.00E+00	0.00E+00	3.25E-03	0.00E+00	0.00E+00	3.36E-01

Table 4-6. Risk by Pollutant - Maximum Chronic Noncancer Risk at Receptor #2

د	CNS	IMMUN	KIDNEY	GILV	DEVEL	RESP	SKIN	EYE	TRETH	ENDO	BLOOD	ODOR	GENERAL	MAX
0.00E+00		0.00E+00 0.00E+00 0.00E+00	0.00E+00	0.00E+00	0.00E+00	1.22E-03	0.00E+00	0.00E+00	0.00E+00	0.00E+00	0.00E+00	0.00E+00	0.00E+00	1.22E-03
4.45E-03		4.45E-03 0.00E+00 0.00E+00	0.00E+00	0.00E+00	4.45E-03	4.45E-03	4.45E-03	0.00E+00	0.00E+00 0.00E+00	0.00E+00	0.00E+00	0.00E+00	0.00E+00	4.45E-03
0.00E+00	0.00E+00	0.00E+00 0.00E+00 0.00E+00	0.00E+00	0.00E+00	0.00E+00	3.31E-07	0.00E+00	0.00E+00	0.00E+00	0.00E+00	3.10E-08	0.00E+00	0.00E+00	3.31E-07
0.00E+00	7.98E-04	0.00E+00 0.00E+00	0.00E+00	0.00E+00	0.00E+00	0.00E+00	0.00E+00	0.00E+00	0.00E+00	0.00E+00	0.00E+00	0.00E+00	0.00E+00	7.98E-04
0.00E+00	3.56E-05	0.00E+00	3.56E-05	0.00E+00	3.56E-05	0.00E+00	0.00E+00	0.00E+00	0.00E+00	0.00E+00	0.00E+00	0.00E+00	0.00E+00	3.56E-05
0.00E+00	0.00E+00	0.00E+00	0.00E+00	0.00E+00	5.64E-07	4.73E-05	0.00E+00	0.00E+00	0.00E+00	0.00E+00	4.73E-05	0.00E+00	0.00E+00	4.73E-05
1.85E-07	1.85E-07	0.00E+00	0.00E+00	1.85E-07	0.00E+00	0.00E+00	0.00E+00	0.00E+00	0.00E+00	0.00E+00	0.00E+00	0.00E+00	0.00E+00	1.85E-07
0.00E+00	0.00E+00	0.00E+00 0.00E+00 0.00E+00	0.00E+00	0.00E+00	0.00E+00	7.64E-02	0.00E+00	0.00E+00	0.00E+00	0.00E+00	0.00E+00	0.00E+00	0.00E+00	7.64E-02
1.88E-06	0.00E+00	1.88E-06 0.00E+00 0.00E+00 1.88E-06	1.88E-06	1.88E-06	0.00E+00	0.00E+00	0.00E+00	0.00E+00	0.00E+00 0.00E+00 0.00E+00	0.00E+00	0.00E+00	0.00E+00	0.00E+00	1.88E-06
0.00E+00		7.73E-06 0.00E+00 7.73E-06	7.73E-06	7.73E-06	0.00E+00	7.73E-06	0.00E+00	0.00E+00	0.00E+00 0.00E+00 0.00E+00	0.00E+00	0.00E+00	0.00E+00	0.00E+00	7.73E-06
0.00E+00		0.00E+00 0.00E+00 0.00E+00	0.00E+00	0.00E+00	0.00E+00	5.01E-05	0.00E+00	0.00E+00	0.00E+00 0.00E+00 0.00E+00	0.00E+00	0.00E+00	0.00E+00	0.00E+00	5.01E-05
0.00E+00	0.00E+00	0.00E+00 0.00E+00 0.00E+00	0.00E+00	0.00E+00	0.00E+00	2.52E-04	0.00E+00	0.00E+00	0.00E+00	0.00E+00	0.00E+00	0.00E+00	0.00E+00	2.52E-04
0.00E+00	0.00E+00	0.00E+00	0.00E+00	0.00E+00	0.00E+00	0.00E+00	0.00E+00	0.00E+00	0.00E+00	0.00E+00	3.35E-04	0.00E+00	0.00E+00	3.35E-04
0.00E+00	1.19E-05	0.00E+00	0.00E+00	0.00E+00	1.19E-05	0.00E+00	0.00E+00	0.00E+00	0.00E+00	0.00E+00	0.00E+00	0.00E+00	0.00E+00	1.19E-05
0.00E+00	3.35E-06	0.00E+00	0.00E+00	3.35E-06	3.35E-06	0.00E+00	0.00E+00	0.00E+00	0.00E+00	0.00E+00	0.00E+00	0.00E+00	0.00E+00	3.35E-06
0.00E+00	0.00E+00	0.00E+00 0.00E+00 0.00E+00 1.89E-06	1.89E-06	1.89E-06	1.89E-06	0.00E+00	0.00E+00	0.00E+00	0.00E+00 0.00E+00 0.00E+00	0.00E+00	0.00E+00	0.00E+00	0.00E+00	1.89E-06
0.00E+00	0.00E+00	0.00E+00 0.00E+00 0.00E+00 9.98E-07	9.98E-07	9.98E-07	9.98E-07	0.00E+00	0.00E+00	0.00E+00	0.00E+00 0.00E+00 0.00E+00	0.00E+00	0.00E+00	0.00E+00	0.00E+00	9.98E-07
0.00E+00	0.00E+00	0.00E+00 0.00E+00 0.00E+00 0.00E+00	0.00E+00	3.31E-08	3.31E-08	0.00E+00	0.00E+00	0.00E+00	0.00E+00 0.00E+00 0.00E+00	0.00E+00	0.00E+00	0.00E+00	0.00E+00	3.31E-08
0.00E+00		0.00E+00 0.00E+00	8.79E-07	8.79E-07	8.79E-07	0.00E+00	0.00E+00	0.00E+00	0.00E+00	8.79E-07	0.00E+00	0.00E+00	0.00E+00	8.79E-07
0.00E+00	0.00E+00	0.00E+00 0.00E+00	0.00E+00	0.00E+00	2.61E-03	0.00E+00	0.00E+00	0.00E+00	0.00E+00	0.00E+00	0.00E+00	0.00E+00	0.00E+00	2.61E-03
0.00E+00	0.00E+00	0.00E+00	0.00E+00	1.32E-06	0.00E+00	0.00E+00	0.00E+00	0.00E+00	0.00E+00	0.00E+00	0.00E+00	0.00E+00	0.00E+00	1.32E-06
0.00E+00	0.00E+00	0.00E+00	0.00E+00	0.00E+00	0.00E+00	1.88E-04	0.00E+00	0.00E+00	0.00E+00	0.00E+00	0.00E+00	0.00E+00	0.00E+00	1.88E-04
0.00E+00		3.24E-07 0.00E+00 0.00E+00	0.00E+00	0.00E+00	0.00E+00	0.00E+00	0.00E+00	0.00E+00	0.00E+00 0.00E+00	0.00E+00	0.00E+00	0.00E+00	0.00E+00	3.24E-07
0.00E+00	0.00E+00	0.00E+00 0.00E+00 0.00E+00 6.32E-07	6.32E-07	0.00E+00	6.32E-07	0.00E+00	0.00E+00	0.00E+00	0.00E+00 0.00E+00 0.00E+00	0.00E+00	0.00E+00	0.00E+00	0.00E+00	6.32E-07
0.00E+00	0.00E+00	0.00E+00 0.00E+00 0.00E+00 0.00E+00	0.00E+00	0.00E+00	0.00E+00	2.30E-03	0.00E+00	0.00E+00	0.00E+00 0.00E+00 0.00E+00	0.00E+00	0.00E+00	0.00E+00	0.00E+00	2.30E-03
0.00E+00		0.00E+00 0.00E+00	5.25E-04	5.25E-04	0.00E+00	0.00E+00	0.00E+00	0.00E+00	0.00E+00 0.00E+00 0.00E+00	0.00E+00	0.00E+00	0.00E+00	0.00E+00	5.25E-04
0.00E+00	2.65E-06	2.65E-06 0.00E+00 0.00E+00	0.00E+00	0.00E+00	0.00E+00	0.00E+00	0.00E+00	0.00E+00	0.00E+00	0.00E+00	0.00E+00	0.00E+00	0.00E+00	2.65E-06
0.00E+00	0.00E+00	0.00E+00	0.00E+00	0.00E+00	0.00E+00	0.00E+00	0.00E+00	8.69E-06	0.00E+00	0.00E+00	0.00E+00	0.00E+00	0.00E+00	8.69E-06
0.00E+00	0.00E+00	0.00E+00	0.00E+00	0.00E+00	0.00E+00	2.25E-05	0.00E+00	0.00E+00	0.00E+00	0.00E+00	0.00E+00	0.00E+00	0.00E+00	2.25E-05
0.00E+00	8.46E-06	0.00E+00	0.00E+00	0.00E+00	0.00E+00	8.46E-06	0.00E+00	8.46E-06	0.00E+00	0.00E+00	0.00E+00	0.00E+00	0.00E+00	8.46E-06
0.00E+00		1.80E-06 0.00E+00 0.00E+00	0.00E+00	0.00E+00	0.00E+00	0.00E+00	0.00E+00	1.80E-06	0.00E+00 0.00E+00	0.00E+00	0.00E+00	0.00E+00	0.00E+00	1.80E-06
1	1		1	1	1	-	1	1 4 4 4 4 4 4 4 4 4 4 4 4 4 4 4 4 4 4 4						

In accordance with the *Guide for Assessing and Mitigating Air Quality Impacts* (SJVAPCD 2015a) and San Joaquin Valley Air Pollution Control District policies (SJVAPCD 2015b; SJVAPCD 2016c), the unmitigated potential health risk attributable to the N&C Silveira Dairy facility for chronic and acute non-carcinogenic and carcinogenic risk is determined to be less than significant based on the following conclusion:

- Potential chronic carcinogenic risk from the facility expansion is *below* the significance level of twenty in one million at each of the modeled receptors.
- The hazard index for the potential chronic non-cancer risk from the facility expansion is *below* the significance level of 1.0 at each of the modeled receptors.
- The hazard index for the potential acute non-cancer risk from the facility expansion is *below* the significance level of 1.0 at each of the modeled receptors.

Additionally, the ambient air quality impact is determined to be less than significant based on the following conclusions:

> The average daily emissions for construction and operational activities associated with this Project would not exceed 100 pounds per day for any criteria pollutant that has an ambient air quality standard.

- Auer, Jr., A.H., 1978. Correlation of Land Use and Cover with Meteorological Anomalies. Journal of Applied Meteorology, 17(5): 636-643, 1978.
- California Air Pollution Control Officers Association (CAPCOA). 2017. California Emissions Estimator Model tm (CalEEMod), version 2016.3.2, released October 2017. Available online at: http://caleemod.com/
- California Environmental Protection Agency Air Resources Board (CARB). 2003. *HARP User Guide*. Released December 2003.
- ----- 2015. *Air Dispersion Modeling and Risk Tool*. Version 15197. July 16, 2015. Downloaded from http://www.arb.ca.gov/toxics/harp/harp.htm
- California Environmental Quality Act, *Appendix G Environmental Checklist Form, Final Text.* October 26, 1998.
- OEHHA. 2015. Air Toxics Hot Spots Program Risk Assessment Guidelines, Appendix H, Accessed January 7, 2016. http://www.oehha.ca.gov/air/hot_spots/2015/2015GMAppendicesG_J.pdf
- San Joaquin Valley Air Pollution Control District (SJVAPCD). 2000. Environmental Review Guidelines Procedures for Implementing the California Environmental Quality Act. August 2000.
- ----- 2007. Guidance for Air Dispersion Modeling (Working Draft). January 2007.
- ----- 2012. Dairy H₂S AERMOD Hourly Emission File Generator, Version 1.0. September 2012.
- -----. 2015a. Guide for Assessing and Mitigating Air Quality Impacts. March 19, 2015.
- ----- 2015b. APR -1906 Framework for Performing Health Risk Assessments. June 30, 2015.
- ------ 2015c. APR -1905 Risk Management Policy for Permitting New and Modified Sources. May 28, 2015.
- SCAQMD. 2006. Final Methodology to Calculate Particulate Matter (PM) 2.5 and PM2.5 Significance Thresholds. October 2006. http://www.aqmd.gov/docs/default-source/ceqa/handbook/localized-significance-thresholds/particulate-matter-(pm)-2.5-significance-thresholds-and-calculation-methodology/final_pm2_5methodology.pdf?sfvrsn=2">http://www.aqmd.gov/docs/default-source/ceqa/handbook/localized-significance-thresholds/particulate-matter-(pm)-2.5-significance-thresholds-and-calculation-methodology/final_pm2_5methodology.pdf?sfvrsn=2
- Villalvazo, Leland. 2015. Supervising Atmospheric Modeler, SJVAPCD. Email to Kathy Parker at Insight Environmental Consultants, August 3, 2015.



Pre-Project Facility Information

1.	Does this facility house Holstein or Jersey cows? Most facilities house Holstein cows unless explicitly stated on the PT	Jersey O or application.
2.	Does the facility have an anaerobic treatment lagoon?	no
3.	Does the facility land apply liquid manure? Answering "yes" assumes worst case.	yes

Does the facility land apply solid manure?
 Answering "yes" assumes worst case.

5. Is <u>any</u> scraped manure sent to a lagoon/storage pond? no Answering "yes" assumes worst case.

		Pre-Project Hero	l Size				
Herd	Flushed Freestalls	Scraped Freestalls	Flushed Corrals	Scraped Corrals	Total # of Animals		
Milk Cows	990				990		
Dry Cows		70			70		
Support Stock (Heifers, Calves, and Bulls)		50			50		
Large Heifers					0		
Medium Heifers					0		
Small Heifers					0		
Bulls					0		-
		Calf Huto	ches		Calf C	orrals	
	Aboveground Flushed	Aboveground Scraped	On-Ground Flushed	On-Ground Scraped	Flushed	Scraped	Total # of Calves
Calves							0

Total Herd S	ummary
Total Milk Cows	990
Total Mature Cows	1,060
Support Stock (Heifers, Calves, and Bulls)	50
Total Calves	0
Total Dairy Head	1,110

	Pre-Project Silage I	nformation	
Feed Type	Max # Open Piles	Max Height (ft)	Max Width (ft)
Corn			
Alfalfa			
Wheat			

Post-Project Facility Information

1.	Does this facility house Holstein or Jersey cows?	Holstein	
	Most facilities house Holstein cows unless explicitly stated on the PT	TO or application.	

Does the facility have an <u>anaerobic</u> treatment lagoon?

Does the facility land apply liquid manure?

Answering "yes" assumes worst case.

Does the facility land apply solid manure?
 Answering "yes" assumes worst case.

Is <u>any</u> scraped manure sent to a lagoon/storage pond?

Answering "yes" assumes worst case.

6. Does this project result in an increase or relocation of uncovered surface area for any lagoon/storage pond?

		Post-Project Her	d Size			
Herd	Flushed Freestalls	Scraped Freestalls	Flushed Corrals	Scraped Corrals	Total # of Animals	
Milk Cows	1,400				1,400	
Dry Cows		100			100	
Support Stock (Heifers, Calves, and Bulls)		80			80	
Large Heifers					0	
Medium Heifers					0	
Small Heifers					0	
Bulls					0	
		Calf Huto	ches		Calf C	
	Abovoground Eluchod	Abovoground Scranod	On Ground Flushed	On Ground Scraped	Eluchod	

Total Herd S	ummary
Total Milk Cows	1,400
Total Mature Cows	1,500
Support Stock (Heifers, Calves, and Bulls)	80
Total Calves	0
Total Dairy Head	1.580

	Post-Project Silage	Information	
Feed Type	Max # Open Piles	Max Height (ft)	Max Width (ft)
Corn			
Alfalfa			
Wheat			

Control Measure	PM10 Control Efficiency
Shaded corrals (milk and dry cows)	16.7%
Shaded corrals (heifers and bulls)	8.3%
Downwind shelterbelts	12.5%
Upwind shelterbelts	10%
Freestall with no exercise pens and non-manure based bedding	%06
Freestall with no exercise pens and manure based bedding	%08
Fibrous layer in dusty areas (i.e. hay, etc.)	10%
Bi-weekly corral/exercise pen scraping and/or manure removal using a pull type manure harvesting equipment in morning hours when moisture in air except during	75%
periods of rainy weather	0/01
Sprinkling of open corrals/exercise pens	12.5%
Feeding young stock (heifers and calves) near dusk	10%

Pre-Project PM10 Mitigation Measures

ш						Pre-1	Project PM1	Pre-Project PM10 Mitigation Measures	Aeasures					
li .	Housing Name(s) or #(s)	Type of Housing	Type of cow		Maximum Design Capacity of <u>Each</u> Structure	# of Combined Housing Structures in row	Shaded	Downwind Shelter belts	Upwind Shelterbelts	Upwind No exercise pens, No exercise pens, Shelterbelts non-manure bedding manure bedding	No exercise pens, manure bedding	Fibrous layer	Bi-weekly scraping Sprinkling Corrals/Pens Corrals/Pens	Feed Young Stock Near Dusk
1	Free Stall 1	freestall	milk cows	138	138	1		0			Σ			
2	Free Stall 2	freestall	milk cows	158	158	1								
3	Free Stall 3	freestall	milk cows	358	358	1								
4	Free Stall 4	freestall	milk cows	158	158	1					>			
5	Free Stall 5	freestall	milk cows	178	178	1				_	2			
9	Loafing Barn 1	saudi style barn	support stock	20	20	1								
7	Loafing Barn 2	saudi style barn	dry cows	70	70	1					2			
H		Pre-Pro	Pre-Project Total # of Cows	1,110										
ı														

and Emission Factors	Upwind No exercise pens, No exercise pens, Fibrous layer Corrals/Pens Sprinkling Feed Young Stock Controlled EF Corrals/Pens (b/hd-yr)	80% 0.27	1.37	1.37	80% 0.27	80% 0.27	1.37	80% 0.27	
Pre-Project PM10 Control Efficiencies and Emission Factors	Downwind Shelterbelts								
Pre-Proje	Uncontrolled EF Shaded (Ib/hd-yr)	1.370	1.370	1.370	1.370	1.370	1.370	1.370	
	Total # of cows in Maximum Design Each Housing Capacity of Each Structure(s) Structure	138	158	358	158	178	20	70	
		138	158	358	158	178	k 50	70	
	Type of cow	milk cows	milk cows	milk cows	milk cows	milk cows	support stock	dry cows	
	Type of Housing	freestall	freestall	freestall	freestall	freestall	saudi style barn	saudi style barn	
	Housing Name(s) or #(s)	. Free Stall 1	2 Free Stall 2	Free Stall 3	Free Stall 4	5 Free Stall 5	6 Loafing Barn 1	7 Loafing Barn 2	

لـــــا						Post	-Project PM.	Post-Project PM10 Mitigation Measures	Measures						
	Housing Name(s) or #(s)	Type of Housing	Type of cow	Total # of cows in Each Housing Structure(s)	Total # of cows in Maximum Design # of Combined Each Housing Capacity of Each Housing Structure(s) Structure Structures in row	# of Combined Housing Structures in row	Shaded	Downwind Shelter belts	Upwind Shelterbelts	No exercise pens, no exercise pens, non-manure bedding manure bedding	No exercise pens, manure bedding	Fibrous layer	Bi-weekly scraping Corrals/Pens	Sprinkling Corrals/Pens	Feed Young Stock Near Dusk
1	Free Stall 1	freestall	milk cows	160	160						>				
2	Free Stall 2	freestall	milk cows	180	180						>				
3	Free Stall 3	freestall	milk cows	380	380						^				
4	Free Stall 4	freestall	milk cows	180	180						>				-
2	Free Stall 5	freestall	milk cows	200	200						^				-
9	Loafing Barn 1	saudi style barn	support stock	80	80										
7	Loafing Barn 2	saudi style barn	dry cows	100	100						~				
Н					Post-Project	PM10 Mitigatio	n Measures	for New Housi	ing Units at an	Post-Project PM10 Mitigation Measures for New Housing Units at an Expanding Dairy					
<u> </u>	Housing Name(s) or #(s)	Type of Housing	Type of cow	Total # of cows in Each Housing Structure(s)	Maximum Design Capacity of <u>Each</u> Structure	# of Combined Housing Structures in row	Shaded Corrals	Downwind Shelterbelts	Upwind Shelterbelts	No exercise pens, no exercise pens, non-manure bedding manure bedding	No exercise pens, manure bedding	Fibrous layer	Bi-weekly scraping Corrals/ Pens	Sprinkling Corrals/Pens	Feed Young Stock Near Dusk
1	Free Stall 6	freestall	milk cows	300	300						>		_		0
H		Post-Proj	Post-Project Total # of Cows	1,580	d ahT)	(The post-project total includes	Indes		dairy cows aln	dairy cows already on-site and		new cows from the expansion.	he expansion.)		

_		_	_		_			_	_		_
	Controlled EF (lb/hd-yr)	0.27	0.27	0.27	0.27	0.27	1.37	0.27		Controlled EF (lb/hd-yr)	0.27
	Feed Young Stock Controlled EF Near Dusk (lb/hd-yr)									Feed Young Stock Controlled EF Near Dusk (lb/hd-yr)	
	Sprinkling Corrals/Pens									Sprinkling Corrals/Pens	
	Bi-weekly scraping Corrals/Pens									Fibrous layer Corrals/ Pens	
	Fibrous layer									Fibrous layer	
S	No exercise pens, No exercise pens, on-manure bedding	%08	%08	%08	%08	%08		%08	ons Units		%08
Post-Project PM10 Control Efficiencies and Emission Factors	No exercise pens, non-manure bedding								M10 Control Efficiencies and Emission Factors for New Housing Emissions Units	No exercise pens, no exercise pens, non-manure bedding manure bedding	
Efficiencies an	Upwind Shelterbelts								Factors for Ne	Upwind Shelterbelts	
: PM10 Control	Downwind Shelter belts								s and Emission	Downwind Shelterbelts	
Post-Project	Shaded Corrals								ol Efficiencie	Shaded Corrals	
	Uncontrolled EF (lb/hd-yr)	1.370	1.370	1.370	1.370	1.370	1.370	1.370	ect PM10 Contro	Uncontrolled EF (lb/hd-yr)	1.370
	Total # of cows in Maximum Design Each Housing Capacity of Each Structure(s) Structure	160	180	380	180	200	80	100	Post-Project P	Total # of cows in Maximum Design Each Housing Capacity of <u>Each</u> Structure(s)	300
	Total # of cows in Each Housing Structure(s)	160	180	380	180	200	80	100		Total # of cows in Each Housing Structure(s)	300
	Type of cow	milk cows	support stock	dry cows		Type of cow	milk cows				
	Type of Housing	freestall	freestall	freestall	freestall	freestall	saudi style barn	saudi style barn		Type of Housing	freestall
	Housing Name(s) or #(s)	Free Stall 1	Free Stall 2	Free Stall 3	Free Stall 4	Free Stall 5	Loafing Barn 1	Loafing Barn 2		Housing Name(s) or #(s)	Free Stall 6
		1	2	3	4	2	9	7			1

Pre-Project Potential to Emit - Cow Housing

				P	re-Project Pote	ential to Emit - C	ow Housing					
	Housing Name(s) or #(s)	Type of Cow	# of Cows	Controlled VOC EF (lb/hd-yr)	Controlled NH3 EF (lb/hd-yr)	Controlled PM10 EF (lb/hd-yr)	VOC (lb/day)	VOC (lb/yr)	NH3 (lb/day)	NH3 (lb/yr)	PM10 (lb/day)	PM10 (lb/yr)
1	Free Stall 1	milk cows	138	10.08	27.25	0.27	3.8	1,391	10.3	3,761	0.1	38
2	Free Stall 2	milk cows	158	10.08	27.25	1.37	4.4	1,593	11.8	4,306	0.6	216
3	Free Stall 3	milk cows	358	10.08	27.25	1.37	9.9	3,609	26.7	9,756	1.3	490
4	Free Stall 4	milk cows	158	10.08	27.25	0.27	4.4	1,593	11.8	4,306	0.1	43
5	Free Stall 5	milk cows	178	10.08	27.25	0.27	4.9	1,794	13.3	4,851	0.1	49
6	Loafing Barn 1	support stock	50	4.35	7.16	1.37	0.6	218	1.0	358	0.2	69
7	Loafing Barn 2	dry cows	70	5.59	13.80	0.27	1.1	391	2.6	966	0.1	19
8												
9												
10												
11												
12												
13												
14												
15												
	Pre-Project Tota	al # of Cows	1,110				29.1	10,589	77.5	28,304	2.5	924

^{*}Multiple emissions units (freestalls, corrals, calf hutch areas, etc.) are combined in these rows.

		Pre	-Project Totals	1		
Total # of Cows	VOC (lb/day)	VOC (lb/yr)	NH3 (lb/day)	NH3 (lb/yr)	PM10 (lb/day)	PM10 (lb/yr)
1,110	29.1	10,589	77.5	28,304	2.5	924

Calculations:

 $\label{eq:local_policy} Annual PE 1 for each pollutant (lb/yr) = Controlled EF (lb/hd-yr) x \# of cows (hd) \\ Daily PE1 for each pollutant (lb/day) = [Controlled EF (lb/hd-yr) x \# of cows (hd)] <math>\div$ 365 (day/yr) + 365 (day/yr) + 367 (day/yr) + 367 (day/yr) + 368 (day/yr) + 369 (day/yr

Post-Project Potential to Emit - Cow Housing

				Po	ost-Project Pot	ential to Emit - C	ow Housing					
	Housing Name(s) or #(s)	Type of Cow	# of Cows	Controlled VOC EF (lb/hd-yr)	Controlled NH3 EF (lb/hd-yr)	Controlled PM10 EF (lb/hd-yr)	VOC (lb/day)	VOC (lb/yr)	NH3 (lb/day)	NH3 (lb/yr)	PM10 (lb/day)	PM10 (lb/yr)
1	Free Stall 1	milk cows	160	9.86	38.38	0.27	4.3	1,578	16.8	6,140	0.1	44
2	Free Stall 2	milk cows	180	9.86	38.38	0.27	4.9	1,775	18.9	6,908	0.1	49
3	Free Stall 3	milk cows	380	9.86	38.38	0.27	10.3	3,747	40.0	14,583	0.3	104
4	Free Stall 4	milk cows	180	9.86	38.38	0.27	4.9	1,775	18.9	6,908	0.1	49
5	Free Stall 5	milk cows	200	9.86	38.38	0.27	5.4	1,972	21.0	7,675	0.2	55
6	Loafing Barn 1	support stock	80	4.27	10.08	1.37	0.9	342	2.2	806	0.3	110
7	Loafing Barn 2	dry cows	100	5.57	19.44	0.27	1.5	557	5.3	1,944	0.1	27
8												
9												
	Post-Project # of Cows	(non-expansion)	1,280				32.2	11,746	123.1	44,964	1.2	438

*Multiple emissions units (freestalls, corrals, calf hutch areas, etc.) are combined in these rows.

			Post-Pro	ject Potential t	o Emit - Cow H	lousing: New Ho	using Units	at an Expand	ling Dairy			
	Housing Name(s) or #(s)	Type of Cow	# of Cows	Controlled VOC EF (lb/hd-yr)	Controlled NH3 EF (lb/hd-yr)	Controlled PM10 EF (lb/hd-yr)	VOC (lb/day)	VOC (lb/yr)	NH3 (lb/day)	NH3 (lb/yr)	PM10 (lb/day)	PM10 (lb/yr)
1	Free Stall 6	milk cows	300	9.86	38.38	0.27	8.1	2,958	31.5	11,513	0.2	82
2												
3												
4												
5								, in the second				
	Total # of Cows Fro	om Expansion	300				8.1	2,958	31.5	11,513	0.2	82

*Multiple emissions units (freestalls, corrals, calf hutch areas, etc.) are combined in these rows.

		Pos	t-Project Totals	5		
Total # of Cows	VOC (lb/day)	VOC (lb/yr)	NH3 (lb/day)	NH3 (lb/yr)	PM10 (lb/day)	PM10 (lb/yr)
1,580	40.3	14,704	154.6	56,477	1.4	520

<u>Calculations</u>:

Annual PE 2 for each pollutant (lb/yr) = Controlled EF (lb/hd-yr) \times # of cows (hd) Daily PE2 for each pollutant (lb/day) = [Controlled EF (lb/hd-yr) \times # of cows (hd)] \div 365 (day/yr)

Increase in Emissions

			SSIPE (lb/y	/r)								
	NOx	SOx	PM10	CO	VOC	NH3	H2S					
Milking Parlor												
Cow Housing 0 0 -404 0 4,115 28,173 0												
Liquid Manure	0	0	0	0	1,402	8,581	0					
Solid Manure	0	0	0	0	305	2,077	0					
Feed Handling	0	0	0	0	3,099	0	0					
Total	Total 0 0 -404 0 9,185 38,924 0											

		Total Daily (Change in Em	nissions (lb/d	lay)						
	NOx	SOx	PM10	CO	VOC	NH3	H2S				
Milking Parlor 0.0 0.0 0.0 0.7 0.2 0.0											
Cow Housing 0.0 0.0 -1.1 0.0 11.2 77.1 0.0											
Liquid Manure	Liquid Manure 0.0 0.0 0.0 0.0 3.8 23.5 0.0										
Solid Manure	0.0	0.0	0.0	0.0	8.0	5.7	0.0				
Feed Handling	0.0	0.0	0.0	0.0	8.5	0.0	0.0				
Total	0.0	0.0	-1.1	0.0	25.0	106.5	0.0				

Total A	Annual Chan	ge in Non-Fuç	gitive Emissi	ons (Major S	ource Emissic	ns) (lb/yr)					
	NOx	SOx	PM10	CO	VOC	NH3	H2S				
Milking Parlor	0	0	0	0	0	0	0				
Cow Housing 0 0 0 0 0 0											
Liquid Manure 0 0 0 0 676 0											
Solid Manure	0	0	0	0	0	0	0				
Feed Handling	0	0	0	0	0	0	0				
Total	Total 0 0 0 676 0 0										

						PM ₁₀ PM ₁₀	(lb/hr) (lb/yr)	9 00000	-0.0208 -167	-0.0417 -386	9 00000	0.0042 6	0.0083 82	0.0042 41	00000
	*Notes:	1				4	g)	0.0	-0.0	-0.0	0.0	0.0	0.0	0.0	
	ill be linked to iries.		Not Set			NH³	(Ib/yr)	2,379	2,602	4,827	2,602	2,824	11,513	448	020
	Entries here w	r 24, 2018	ON			NH³	(lb/hr)	0.2708	0.2958	0.5542	0.2958	0.3208	1.3125	0.0500	O 440E
ummary	Dairy Calculator RMR workshee	September 24, 2018	0		v Housing	NOC	(Ib/yr)	187	182	138	182	178	2,958	124	166
Cow Housing Summary	the Engineer's [tion, proceed to	Last Update			Potential to Emit - Cow Housing	NOC	(lb/hr)	0.0208	0.0208	0.0167	0.0208	0.0208	0.3375	0.0125	0.0187
Cow	spreadsheet to enter data from the Engineer's Dairy Calculator. Entries here will be other worksheets. After completion, proceed to RMR worksheet for further entries.				Potential 1		# of Cows	160	180	380	180	200	300	80	400
	Use this spreadsheet to enter data from the Engineer's Dairy Calculator. Entries here will be linked to other worksheets. After completion, proceed to RMR worksheet for further entries.	Matthew Cegielski	Silveira Dairy				Type of Cow	Milk	Milk	Milk	Milk	Milk	Milk	Support Stock	Joot O troading// all
Name	Applicability	Author or updater	Facility: ID#:	Project #:			Housing Name(s) or #(s)	Free Stall 1	Free Stall 2	Free Stall 3	Free Stall 4	Free Stall 5	Free Stall 6	Loafing Barn 1	0 5 1

Copy and paste values from the corresponding table in the Engineer Dairy Calculator's RMR Summary worksheet. Paste values only with matched destination formatting. Ensure the same names are lined up by row number. Zero and null entries will be highlighted in red after entry.

	S	SSIPE RMR Summary	Summary				
	PM10 lb/hr	PM10 lb/yr	VOC Ib/hr	VOC lb/yr	NH3 lb/hr	NH3 lb/yr	H2S lb/yr
Milking Parlor	-	•	60.0	263	0.01	93	•
Cow Housing	90'0-	-404	0.47	4,115	3.22	28,173	
Liquid Manure	-	-	0.16	1,402	0.98	8,581	-
Solid Manure	-	-	60.0	302	0.24	2,077	-
Feed Handling	-	-	0.35	3,099	-	-	-
Lagoon/Storage Pond	-	-	80'0	694	0.47	4,088	0
Land Application (Liquid)	-	-	80'0	730	0.51	4,490	-
Land Application (Solid)	-	-	0.02	146	0.13	1,132	-
Solid Manure Storage	-	-	0.01	110	0.11	986	•

SSIPE Total Herd Summary Change in Milk Cows Change in Dairy Head Change in Dairy Head (Flushed) Change in Dairy Head (Flushed)				
SSIPE Total Her Change in Milk Cows Change in Dairy Head Change in Dairy Head (Flushed)	d Summary	410	470	410
	SSIPE Total Here	Change in Milk Cows	Change in Dairy Head	Change in Dairy Head (Flushed)

The migration of the mi	Use from Livestc Uses to Use from Livestc Uses are from Feedlot in rates are from real of Limits and rates are from real of Liveston Resident Company of the Company of the Company of Liveston Resident	ivestock ivestock registry at 10 Cow ed to Cow																
Formula Emission are calculated by the multiplication of the PM ₁₀ Pates and the Emission Factors.	ation of the PM ctors.	1 ₁₀ Rates and	Free Stall 1	tall 1	Free Stall 2	tall 2	Free Stall 3	itall 3	Free Stall 4	tall 4	Free \$	Free Stall 5	Free S	Free Stall 6	Loafing Bam 1	Bam 1	Loafing Barn 2	arn 2
			lb/hr	lb/yr	lb/hr	lb/yr	lb/hr	lb/yr	lb/hr	lb/yr	lb/hr	lb/yr	lb/hr	lb/yr	lb/hr	lb/yr	lb/hr	lb/yr
PM ₁₀ Emissions Rates	Rates		0.00E+00	6.00E+00	0.00E+00	0.00E+00	0.00E+00	0.00E+00	0.00E+00	6.00E+00	4.17E-03	6.00E+00	8.33E-03	8.20E+01	00:00	41.00	0.00E+00	8.00E+00
Substances	CAS#	Dust* Ib/Ib PM ₁₀	LB/HR	LB/YR	LB/HR	LB/YR	LB/HR	LB/YR	LB/HR	LB/YR	LB/HR	LB/YR	LB/HR	LB//R	LB/HR	LB/YR	LB/HR	LB/YR
Aluminum	7429905	4.66E-02	0.00E+00	2.80E-01	0.00E+00	0.00E+00	0.00E+00	0.00E+00	0.00E+00	2.80E-01	1.94E-04	2.80E-01	3.88E-04	3.82E+00	1.94E-04	1.91E+00	0.00E+00	3.73E-01
Antimony	7440360	1.90E-05	0.00E+00	1.14E-04	0.00E+00	0.00E+00	0.00E+00	0.00E+00	0.00E+00	1.14E-04	7.92E-08	1.14E-04	1.58E-07	1.56E-03	7.92E-08	7.79E-04	0.00E+00	1.52E-04
Arsenic	7440382	1.60E-05 4.69F-04	0.00E+00	9.60E-05	0.00E+00	0.00E+00	0.00E+00	0.00E+00	0.00E+00	9.60E-05	6.67E-08	9.60E-05	1.33E-07 3 91E-06	1.31E-03 3.85E-02	6.67E-08 1 95E-06	6.56E-04	0.00E+00	1.28E-04 3.75E-03
Bromine	7726956	4.40E-05	0.00E+00	2.64E-04	0.00E+00	0.00E+00	0.00E+00	0.00E+00	0.00E+00	2.64E-04	1.83E-07	2.64E-04	3.67E-07	3.61E-03	1.83E-07	1.80E-03	0.00E+00	3.52E-04
Chromium	7440473	1.40E-05	0.00E+00	8.40E-05	0.00E+00	0.00E+00	0.00E+00	0.00E+00	0.00E+00	8.40E-05	5.83E-08	8.40E-05	1.17E-07	1.15E-03	5.83E-08	5.74E-04	0.00E+00	1.12E-04
Copper Hexavalent Chromium**	7440508	1.32E-04	0.00E+00	7.92E-04 4.20E-06	0.00E+00	0.00E+00	0.00E+00	0.00E+00	0.00E+00	7.92E-04	5.50E-07	7.92E-04 4.20E-06	1.10E-06 5.83E-09	1.08E-02 5.74E-05	5.50E-07 2 92E-09	5.41E-03	0.00E+00	1.06E-03
Lead	7439921	3.50E-05	0.00E+00	2.10E-04	0.00E+00	0.00E+00	0.00E+00	0.00E+00	0.00E+00	2.10E-04	1.46E-07	2.10E-04	2.92E-07	2.87E-03	1.46E-07	1.44E-03	0.00E+00	2.80E-04
Manganese	7439965	7.59E-04	0.00E+00	4.55E-03	0.00E+00	0.00E+00	0.00E+00	0.00E+00	0.00E+00	4.55E-03	3.16E-06	4.55E-03	6.33E-06	6.22E-02	3.16E-06	3.11E-02	0.00E+00	6.07E-03
Mercury	7439976	4.00E-06	0.00E+00	2.40E-05	0.00E+00	0.00E+00	0.00E+00	0.00E+00	0.00E+00	2.40E-05	1.67E-08	2.40E-05	3.33E-08	3.28E-04	1.67E-08	1.64E-04	0.00E+00	3.20E-05
Nickel	7440020	7.00E-06	0.00E+00	4.20E-05	0.00E+00	0.00E+00	0.00E+00	0.00E+00	0.00E+00	4.20E-05	2.92E-08	4.20E-05	5.83E-08	5.74E-04	2.92E-08	2.87E-04	0.00E+00	5.60E-05
Selenium	7782492	1.00F-02	0.001	6.00E-01	0.00=+00	0.00=+00	0.00 0	0.00=+00	0.00	6.00E-01	1.6/E-04 4.17F-09	6.00F-06	3.33E-04	8.20E+00	1.6/E-04 4.17E-09	4 10F-05	0.00	3.2 IE-01
Sulfates	0966	7.28E-03	0.00E+00	4.37E-02	0.00E+00	0.00E+00	0.00E+00	0.00E+00	0.00E+00	4.37E-02	3.03E-05	4.37E-02	6.07E-05	5.97E-01	3.03E-05	2.99E-01	0.00E+00	5.83E-02
Vanadlum	7440622	3.00E-05	0.00E+00	1.80E-04	0.00E+00	0.00E+00	0.00E+00	0.00E+00	0.00E+00	1.80E-04	1.25E-07	1.80E-04	2.50E-07	2.46E-03	1.25E-07	1.23E-03	0.00E+00	2.40E-04
ZIIIC	1440000	3.42E-04	0.00=+00	Z.U5E-U3	0.00=+00	0.00=+00	0.00=+00	0.00=+00	0.00=+00	2.05=-03	1.43E-00	Z.U5E-U3	2.63E-U0	Z.60E-UZ	1.43E-00	1.40E-02	0.00=+00	2.74E-U3
Ammonia	1 0044 11		Z./TE-UI	Z.38E+U3	Z.90E-UT	Z.50E+U3	5.54E-UI	4.83E+U3	2.90E-UI	Z.bUE+U3	3.21E-UI	Z.8ZE+U3	1.31E+00	1.15E+04	5.00E-02	4.48E+02	1.13E-UI	9.78E+UZ

Agricultural Miscellaneous Emissions from Dairy Operations (Cow Housing)	s Emissi w Housi	ons from ng)																
Use this spreadsheet to characterize the miscellanous emission from Dairy sources when VOC rates are known. VOC emission rates linked to Cow Housing worksheet. No entries required on this	e miscellano e known. VC No entries re	us emissions OC emission quired on this																
worksheet. Zero and null entries will be highlighted in red after entry	igniighted in	red after entry.																
Author or updater	Matthew Cegielski	Segielski																
date	opionio O	21, 2010																
racinty.	ella Cally																	
Formula	0															ŀ		
Emissions are calculated by the multiplication of the VOC Rates and Emission Factors.	cation of the ors.	VOC Rates,	Free Stall 1	tall 1	Free Stall 2	tall 2	Free Stall 3	tall 3	Free Stall 4	tall 4	Free Stall 5	all 5	Free Stall 6	9 6	Loafing Bam 1	lam 1	Loafing Bam 2	am 2
			lb/hr	lb/yr	lb/hr	lb/yr	lb/hr	lb/yr	lb/hr	lb/yr								
VOC Emission Rates	ates		2.08E-02	187.0	2.08E-02	182.0	1.67E-02	138.0	2.08E-02	182.0	2.08E-02	178.0	3.38E-01	2,958.0	1.25E-02	124.0	1.67E-02	166.0
Substances	CAS#	Volatiles (Ib/Ib	LB/HR	LB/YR	LB/HR	LB/YR	LB/HR	LB//R	LB/HR	LB/YR	LB/HR	LB//R	LB/HR	LB/YR	LB/HR	LB/YR	LB/HR	LB/YR
1.1.2.2-Tetrachloroethane	79345	8.73E-06	1.82E-07	1.63E-03	1.82E-07	1.59E-03	1.46E-07	1.20E-03	1.82E-07	1.59E-03	1.82E-07	1.55E-03	2.95E-06	1.37E-04	1.09E-07	1.08E-03	1.46E-07	1.45E-03
1,1,2-Trichloroethane	79005	2.26E-04	4.71E-06	4.23E-02	4.71E-06	4.11E-02	3.77E-06	3.12E-02	4.71E-06	4.11E-02	4.71E-06	4.02E-02	7.63E-05	6.69E-01	2.83E-06	2.80E-02	3.77E-06	3.75E-02
	96184	2.76E-04	5.75E-06	5.16E-02	5.75E-06	5.02E-02	4.60E-06	3.81E-02	5.75E-06	5.02E-02	5.75E-06	4.91E-02	9.32E-05	8.16E-01	3.45E-06	3.42E-02	4.60E-06	4.58E-02
1,2,4-Irichiorobenzene	96128	7.79E-04 4.94E-05	1.62E-05 1.03E-06	1.46E-01	1.62E-05	1.42E-01 8.99F-03	1.30E-05 8.23E-07	1.08E-01 6.82E-03	1.62E-05	1.42E-01 8 99F-03	1.62E-05 1.03E-06	1.39E-01 8.79E-03	2.63E-04 1.67E-05	2.30E+00	9.74E-06 6.18E-07	9.66E-02 6.13E-03	1.30E-05 8.23E-07	1.29E-01 8.20E-03
	95501	5.48E-04	1.14E-05	1.02E-01	1.14E-05	9.97E-02	9.13E-06	7.56E-02	1.14E-05	9.97E-02	1.14E-05	9.75E-02	1.85E-04	1.62E+00	6.85E-06	6.80E-02	9.13E-06	9.10E-02
1,3-Dichlorobenzene	541731	4.90E-04	1.02E-05	9.16E-02	1.02E-05	8.92E-02	8.17E-06	6.76E-02	1.02E-05	8.92E-02	1.02E-05	8.72E-02	1.65E-04	1.45E+00	6.13E-06	6.08E-02	8.17E-06	8.13E-02
	123911	1.41E-03	2.94E-05	2.64E-01	2.94E-05	2.57E-01	2.35E-05	1.95E-01	2.94E-05	2.57E-01	2.94E-05	2.51E-01	4.76E-04	4.17E+00	1.76E-05	1.75E-01	2.35E-05	2.34E-01
enzene	106467	5.19E-04	1.08E-05	9.71E-02	1.08E-05	9.45E-02	8.65E-06	7.16E-02	1.08E-05	9.45E-02	1.08E-05	9.24E-02	1.75E-04	1.54E+00	6.49E-06	6.44E-02	8.65E-06	8.62E-02
•	75070	2.41E-03	5.02E-05	4.51E-01	5.02E-05	4.39E-01	4.02E-05	3.33E-01	5.02E-05	4.39E-01	5.02E-05	4.29E-01	8.13E-04	7.13E+00	3.01E-05	2.99E-01	4.02E-05	4.00E-01
Renzene	71432	3 19F-04	9.00E-00 6.65E-06	5 97F-02	9.06E-06	5.81F-02	5.32F-06	3.33E-02 4.40E-02	9.00E-06 6.65E-06	5.81E-02	9.08E-08	5.68F-02	0.20E-03	9.44F-01	3.99F-06	3.01E-02	5.32F-06	5.30F-02
hloride	100447	2.89E-04	6.02E-06	5.40E-02	6.02E-06	5.26E-02	4.82E-06	3.99E-02	6.02E-06	5.26E-02	6.02E-06	5.14E-02	9.75E-05	8.55E-01	3.61E-06	3.58E-02	4.82E-06	4.80E-02
	123728	1.14E-04	2.38E-06	2.13E-02	2.38E-06	2.07E-02	1.90E-06	1.57E-02	2.38E-06	2.07E-02	2.38E-06	2.03E-02	3.85E-05	3.37E-01	1.43E-06	1.41E-02	1.90E-06	1.89E-02
	75150	2.49E-03	5.19E-05	4.66E-01	5.19E-05	4.53E-01	4.15E-05	3.44E-01	5.19E-05	4.53E-01	5.19E-05	4.43E-01	8.40E-04	7.37E+00	3.11E-05	3.09E-01	4.15E-05	4.13E-01
oride	56235	5.87E-05	1.22E-06	1.10E-02	1.22E-06	1.07E-02	9.78E-07	8.10E-03	1.22E-06	1.07E-02	1.22E-06	1.04E-02	1.98E-05	1.74E-01	7.34E-07	7.28E-03	9.78E-07	9.74E-03
Chloroform	67663	1315-04	2.5/E-06	2.09E-02	2.73E-06	7.38F-02	7.18E-06	3.75E-02 1.81E-02	2.5/E-06	7.38E-02	2.73F-06	2.33E-02	9. 10E-05 4.42E-05	3.87E-01	3.40E-06 1.64E-06	3.37E-02	4.33E-06 2.18E-06	7.32E-02
Chloromethane	74873	7.93E-04	1.65E-05	1.48E-01	1.65E-05	1.44E-01	1.32E-05	1.09E-01	1.65E-05	1.44E-01	1.65E-05	1.41E-01	2.68E-04	2.35E+00	9.91E-06	9.83E-02	1.32E-05	1.32E-01
, ep.	4170303	1.41E-04	2.94E-06	2.64E-02	2.94E-06	2.57E-02	2.35E-06	1.95E-02	2.94E-06	2.57E-02	2.94E-06	2.51E-02	4.76E-05	4.17E-01	1.76E-06	1.75E-02	2.35E-06	2.34E-02
Cyclolickarie Ethyl Chloride	75003	2.39E-04	4 98F-06	4.47F-02	4 98F-06	4.35F-02	3 98F-04	3.30F-01	4 98F-04	4.35F-02	4 98F-06	4.25E-02	8.07F-05	Z.02E+01	2.94E-05	2 96F-02	3 98F-04	3 97F-02
	100414	3.47E-04	7.23E-06	6.49E-02	7.23E-06	6.32E-02	5.78E-06	4.79E-02	7.23E-06	6.32E-02	7.23E-06	6.18E-02	1.17E-04	1.03E+00	4.34E-06	4.30E-02	5.78E-06	5.76E-02
omide (EDB)	106934	3.06E-04	6.38E-06	5.72E-02	6.38E-06	5.57E-02	5.10E-06	4.22E-02	6.38E-06	5.57E-02	6.38E-06	5.45E-02	1.03E-04	9.05E-01	3.83E-06	3.79E-02	5.10E-06	5.08E-02
	107062	5.89E-05	1.23E-06	1.10E-02	1.23E-06	1.07E-02	9.82E-07	8.13E-03	1.23E-06	1.07E-02	1.23E-06	1.05E-02	1.99E-05	1.74E-01	7.36E-07	7.30E-03	9.82E-07	9.78E-03
lehyde	20000	3.98E-04	8.29E-06	7.44E-02	8.29E-06	7.24E-02	6.63E-06	5.49E-02	8.29E-06	7.24E-02	8.29E-06	7.08E-02	1.34E-04	1.18E+00	4.98E-06	4.94E-02	6.63E-06	6.61E-02
	110543	8.12E-04	1.69E-05	1.52E-01	1.69E-05	1.48E-01	1.35E-05	1.12E-01	1.69E-U5	1.48E-01	1.69E-U5	1.45E-01	2.745-04	2.40E+00	1.0ZE-05	1.01E-01	1.35E-05	1.35E-01
Isopropyl Alciloi Isopropylhenzene (Cumene)	98828	5.61E-05	3.30E-03 1 17E-06	3.03E-01	3.36E-03	1.02E-01	9.35F-07	7 74F-03	3.30E-03 1 17E-06	1.02E-01	1.17F-06	2.00E-01	1 89F-05	1.66F-01	Z.03E-03	6.96F-03	9.35F-07	9.31F-03
	78933	1.46E-02	3.04E-04	2.73E+00	3.04E-04	2.66E+00	2.43E-04	2.01E+00	3.04E-04	2.66E+00	3.04E-04	2.60E+00	4.93E-03	4.32E+01	1.83E-04	1.81E+00	2.43E-04	2.42E+00
	108101	7.09E-04	1.48E-05	1.33E-01	1.48E-05	1.29E-01	1.18E-05	9.78E-02	1.48E-05	1.29E-01	1.48E-05	1.26E-01	2.39E-04	2.10E+00	8.86E-06	8.79E-02	1.18E-05	1.18E-01
	91203	1.16E-03	2.42E-05	2.17E-01	2.42E-05	2.11E-01	1.93E-05	1.60E-01	2.42E-05	2.11E-01	2.42E-05	2.06E-01	3.92E-04	3.43E+00	1.45E-05	1.44E-01	1.93E-05	1.93E-01
Perchioroethylene	127184	3.59F-04	7.48F-06	1.22E-01 6.71F-02	7.48F-06	1.18E-01 6.53F-02	1.09E-05 5.98F-06	8.98E-02 4.95F-02	7.48F-06	1.18E-01 6.53F-02	7.48F-06	1.16E-01 6.39F-02	1.21E-04	1.93E+00 1.06F+00	8.14E-06 4.49F-06	8.07E-02 4.45E-02	1.09E-05 5.98F-06	1.08E-01 5.96F-02
:hloro-2-butene	764410	8.92E-04	1.86E-05	1.67E-01	1.86E-05	1.62E-01	1.49E-05	1.23E-01	1.86E-05	1.62E-01	1.86E-05	1.59E-01	3.01E-04	2.64E+00	1.12E-05	1.11E-01	1.49E-05	1.48E-01
	108883	1.07E-03	2.23E-05	2.00E-01	2.23E-05	1.95E-01	1.78E-05	1.48E-01	2.23E-05	1.95E-01	2.23E-05	1.90E-01	3.61E-04	3.17E+00	1.34E-05	1.33E-01	1.78E-05	1.78E-01
Trichlorofluoromethane*	108054	1.08E-07	2.25E-09 4.10F-05	2.02E-05	2.25E-09 4.10F-05	1.97E-05	1.80E-09	1.49E-05	2.25E-09 4.10E-05	1.97E-05	2.25E-09 4.10F-05	1.92E-05	3.65E-08 6.65F-04	3.19E-04 5.83E+00	1.35E-09 2.46E-05	1.34E-05 2.44E-01	1.80E-09	1.79E-05
	1330207	1 80F-03	3.75E-05	3.37E-01	3.75F-05	3.28F-01	3.00F-05	2.72E-01	3 75 05	3.28E-01	3.751-05	3.20 -0.1	6.035-04	5.32E+00	2.40E-03	2.23E-01	3.00E-05	2.27 E-01

Name			Agricu	Itural Misc	ellaneous	Emissions fr	Agricultural Miscellaneous Emissions from Dairy Operations (Milk Parlors)
Applicability	Use this spread	sheet to chara	cterize the misce	lanous emissio	ns from Dairy sc th	sources when VOC rates are knov there is more than one Milk Parlor.	Use this spreadsheet to characterize the miscellanous emissions from Dairy sources when VOC rates are known. VOC emission rates linked to RMR worksheet. Enter VOC and Ngrates if there is more than one Milk Parlor.
Author or updater	Matthew Cegielski	Segielski	Last Update	August 26, 201	26, 2016		
lity:	Silveira Dairy						
ID#: Project #:	0 0						
More than one Milk Parlor?	>			Formula	nula		
Innute	VOC	NH ₃	Select N or Y Milk Parlor, er	from the dropdo ter VOC and N	Select N or Y from the dropdown. If there is more than one Milk Parlor, enter VOC and NH ₈ rates. Toxic emissions are	nore than one missions are	
Milk Parlor 1	263	93	calculated	by the multiplication of the Emission Factors.	calculated by the multiplication of the VOC Rates and Emission Factors.	Rates and	
Milk Parlor 2	0	0	lb/hr	lb/yr	lb/hr	lb/yr	
VOC Emission Rates	n Rates		3.00E-02	2.63E+02	0.00E+00	0.00E+00	
o di chi	***	Toxic EF's	979	axia i	97,0	220	
1,1,2,2-Tetrachloroethane	79345	8.73E-06	2.62E-07	2.30E-03	0.00E+00	0.00E+00	
1,1,2-Trichloroethane	79005	2.26E-04	6.79E-06	5.94E-02	0.00E+00	0.00E+00	
1,2,3-Trichloropropane	96184	2.76E-04	8.29E-06	7.26E-02	0.00E+00	0.00E+00	
1,2,4-I richioropenzene 1,2-Dibromo-3-chloropropane	120821	4.94E-05	2.34E-05 1.48E-06	2.05E-01	0.00E+00	0.00E+00	
1,2-Dichlorobenzene	95501	5.48E-04	1.65E-05	1.44E-01	0.00E+00	0.00E+00	
1,3-Dichlorobenzene	541731	4.90E-04	1.47E-05	1.29E-01	0.00E+00	0.00E+00	
1,4 Dioxane	123911	1.41E-03	4.23E-05	3.71E-01	0.00E+00	0.00E+00	
Acetaldehyde	75070	2.41E-03	7.24E-05	6.34E-01	0.00E+00	0.00E+00	
Acrylonitrile	107131	2.43E-04	7.30E-06	6.39E-02	0.00E+00	0.00E+00	
Benzene	71432	3.19E-04	9.58E-06	8.39E-02	0.00E+00	0.00E+00	
Benzyl chloride	100447	2.89E-04 1.14F-04	3.42F-06	7.60E-02	0.00E+00	0.00E+00	
Carbon Disulfide	75150	2.49E-03	7.48E-05	6.55E-01	0.00E+00	0.00E+00	
Carbon tetrachloride	56235	5.87E-05	1.76E-06	1.54E-02	0.00E+00	0.00E+00	
Chlorobenzene	108907	2.72E-04	8.17E-06	7.15E-02	0.00E+00	0.00E+00	
Chloromethana	67663	1.31E-04	3.93E-06 2.38E-05	3.45E-02	0.00E+00	0.00E+00	
Crotonaldehyde	4170303	1.41E-04	4.23E-05	3.71E-02	0.00E+00	0.00E+00	
Cyclohexane	110827	6.83E-03	2.05E-04	1.80E+00	0.00E+00	0.00E+00	
Ethyl Chloride	75003	2.39E-04	7.18E-06	6.29E-02	0.00E+00	0.00E+00	
Ethylbenzene	100414	3.47E-04	1.04E-05	9.13E-02	0.00E+00	0.00E+00	
Ethylene Dibromide (EDB) Ethylene Dichloride (EDC)	106934	3.00E-04 5.89E-05	9.19E-06 1.77E-06	8.05E-02 1.55E-02	0.00=+00	0.00E+00	
Formaldehyde	20000	3.98E-04	1.19E-05	1.05E-01	0.00E+00	0.00E+00	
Hexane	110543	8.12E-04	2.44E-05	2.14E-01	0.00E+00	0.00E+00	
Isopropyl Alchol	67630	1.62E-03	4.86E-05	4.26E-01	0.00E+00	0.00E+00	
Methyl Ethyl Ketone (2-butanone)	78933	1.46E-02	4.38E-04	3.84E+00	0.00E+00	0.00E+00	
Methyl Isobutyl Ketone	108101	7.09E-04	2.13E-05	1.86E-01	0.00E+00	0.00E+00	
Napthalene	91203	1.16E-03	3.48E-05	3.05E-01	0.00E+00	0.00E+00	
Perchloroethylene	127184	6.51E-04	1.95E-05	1.71E-01	0.00E+00	0.00E+00	
Styrene t-1.4-Dichloro-2-butene	764410	3.59E-04 8.92E-04	1.08E-05	9.44E-02 2.35E-01	0.00E+00	0.00E+00	
Toluene	108883	1.07E-03	3.21E-05	2.83E-01	0.00E+00	0.00E+00	
Trichlorofluoromethane*	75694	1.08E-07	3.24E-09	2.84E-05	0.00E+00	0.00E+00	
Vinyl acetate	108054	1.97E-03	5.91E-05	5.18E-01	0.00E+00	0.00E+00	
Xylenes	1330207	1.80E-03	5.40E-05	4.73E-01	0.00E+00	0.00E+00	
Ammonia	7664417		1.06E-02	9.25E+01	0.00E+00	0.0	

Applicability			•)	Agricultulai Lagoon Emissions nom Dany Operations						
	Use this spreadsheet whe rates in 'Lagoon/Storage worksheet cells, 'Lagoon/S	adsheet when th oon/Storage Ροης s, 'Lagoon/Storaç	ie emissions are d row'. Enter va ge Pond'. Indivie	e from a Dairy ilues into the L dual Lagoon v	Lagoon source agoon area cal alues are calcu area	urces and the VOC rates are a calculator on the right to de calculated by multiplying the areas, output in gray areas.	c rates are kno right to determ alying the total ay areas.	wn. The VOC r ine area fractio lagoon ammon	ates are linked on(s). Total amn ia by their area	to the RMR wor nonia value is lir fraction. Entries	Use this spreadsheet when the emissions are from a Dairy Lagoon sources and the VOC rates are known. The VOC rates are linked to the RMR worksheet cells VOC rates in 'Lagoon/Storage Pond row'. Enter values into the Lagoon area calculator on the right to determine area fraction(s). Total ammonia value is linked to the RMR rorksheet cells, 'Lagoon/Storage Pond'. Individual Lagoon values are calculated by multiplying the total lagoon ammonia by their area fraction. Entries required in yellow areas.
Author or updater	Matthew Cegielsk		Last Update	September 12, 2018	- 12, 2018						
Facility:	Silveira Dairy										
Project #:	_										
Inputs	lb/hr	lb/yr		Formula	nula						
VOC Rate	0.08	694	Emissions ar VOC rates	re calculated b s, area fracton,	Emissions are calculated by the multiplication of the VOC rates, area fracton, and emission factors.	ation of the factors.					
			Lagoon Area Fraction	a Fraction	0.42	21	0.	0.40	0.18	18	
	70	Emissions Factors		Ç	Lagoon	Lagoon	Lagoon 2	Lagoon 2	Lagoon 3	Lagoon 3	
Substances 1.1.2.2-Tetrachloroethane	CAS# 79345	3 44F-02	2.72E-03	2.38E+01	1.14E-03	9.98E+00	1.08E-03	LB/YK 9.49E+00	4.98E-04	4.36E+00	
1,1,2-Trichloroethane	79005	7.94E-03	6.28E-04	5.50E+00	2.63E-04	2.31E+00	2.50E-04	2.19E+00	1.15E-04	1.01E+00	
1,2,4-Trimethylbenzene	95636	2.94E-02	2.33E-03	2.04E+01	9.74E-04	8.53E+00	9.26E-04	8.11E+00	4.26E-04	3.73E+00	
1,2-Dichlorobenzene	95501	6.25E-02	4.95E-03	4.33E+01	2.07E-03	1.82E+01	1.97E-03	1.73E+01	9.06E-04	7.93E+00	
1,3-Dichlorobenzene 1.3-Dichloropropene	541731	4.94E-02 7.44E-03	3.91E-03 5.89E-04	3.42E+01 5.16F+00	1.64E-03 2.47E-04	1.43E+01 2.16E+00	1.56E-03 2.34F-04	1.36E+01 2.05F+00	7.15E-04 1.08E-04	6.27E+00 9.44F-01	
1.4 Dioxane	123911	2.50F-02	1.98F-03	1 73F+01	8 29F-04	7.26F+00	7.88F-04	6.90F+00	3.62F-04	3.17F+00	
1,4-Dichloro-2-butene	764410	6.88E-02	5.44E-03	4.77E+01	2.28E-03	2.00E+01	2.17E-03	1.90E+01	9.96E-04	8.73E+00	
1,4-Dichlorobenzene	106467	5.19E-02	4.11E-03	3.60E+01	1.72E-03	1.51E+01	1.64E-03	1.43E+01	7.52E-04	6.58E+00	
Acetaldehyde	75070	1.56E-02	1.24E-03	1.08E+01	5.18E-04	4.54E+00	4.93E-04	4.31E+00	2.26E-04	1.98E+00	
Acrylonitrile	7107131	7.31E-03	5.79E-04	5.07E+00	2.42E-04	2.12E+00 8.35E-01	2.31E-04	2.02E+00 7.94E-01	1.06E-04	9.28E-01	
Benzyl chloride	100447	3.13E-02	2.47E-03	2.17E+01	1.04E-03	9.08E+00	9.85E-04	8.63E+00	4.53E-04	3.97E+00	
Carbon disulfide	75150	3.94E-02	3.12E-03	2.73E+01	1.31E-03	1.14E+01	1.24E-03	1.09E+01	5.71E-04	5.00E+00	
Chlorobenzene	108907	1.31E-02	1.04E-03	9.10E+00	4.35E-04	3.81E+00	4.14E-04	3.62E+00	1.90E-04	1.67E+00	
Cullebourge	98828	1.94E-02	1.53E-03	1.34E+01	6.42E-04	5.63E+00	6.11E-04	5.35E+00	2.81E-04	2.46E+00	
Ethyl Chloride	75003	4.63E-03	3.66E-04	3.21E+00	1.53E-04	1.34E+00	1.46E-04	1.28E+00	6.70E-05	5.87E-01	
Ethylbenzene	100414	1.00E-02	7.92E-04	6.94E+00	3.32E-04	2.90E+00	3.15E-04	2.76E+00	1.45E-04	1.27E+00	
Ethylene Dibromide (EDB) Ethylene Dichloride (EDC)	106934	1.44E-02 4.06E-03	3.22E-03	9.9/E+00	4.77E-04 1.35E-04	4.17E+00 1.18E+00	4.53E-04 1.28E-04	3.9/E+00 1 12E+00	2.08E-04 5.89E-05	1.82E+00 5.16E-01	
Formaldehyde	20000	8.13E-03	6.43E-04	5.63E+00	2.69E-04	2.36E+00	2.56E-04	2.24E+00	1.18E-04	1.03E+00	
Hexane	110543	4.31E-03	3.41E-04	2.99E+00	1.43E-04	1.25E+00	1.36E-04	1.19E+00	6.25E-05	5.47E-01	
Isopropyl Alchol	67630	7.50E-03	5.94E-04	5.20E+00	2.49E-04	2.18E+00	2.36E-04	2.07E+00	1.09E-04	9.52E-01	
Methyl Ethyl Ketone	78933	1.38E-02	1.09E-03	9.54E+00	4.56E-04	3.99E+00	4.33E-04	3.80E+00	1.99E-04	1.75E+00 1.44F:00	
Metnyl Isobutyl Ketone Nanthalana	91203	1.13E-02 1.88E-01	8.96E-04 1.48E-02	7.85E+00 1.30E+02	3.75E-04 6.22E-03	3.29E+00 5.45E+01	3.5/E-04 5.91E-03	3.12E+00 5.18E+01	1.64E-04 2.72E-03	1.44E+00 2.38E+01	
Perchloroethylene	127184	1.75E-01	1.39E-02	1.21E+02	5.80E-03	5.08E+01	5.52E-03	4.83E+01	2.54E-03	2.22E+01	
Styrene	100425	1.63E-02	1.29E-03	1.13E+01	5.39E-04	4.72E+00	5.12E-04	4.49E+00	2.35E-04	2.06E+00	
Toluene	108883	1.25E-02	9.90E-04	8.67E+00	4.14E-04	3.63E+00	3.94E-04	3.45E+00	1.81E-04	1.59E+00	
Trichloroethylene	79016	1.12E-02	8.86E-04	7.76E+00	3.71E-04	3.25E+00 6.45E+00	3.53E-04	3.09E+00 5.18E+00	1.62E-04	1.42E+00	
Ammonia	7664417	1.005-02	00-104:1	100.1	1 954F-01	1 712F±03	1 858F-01	1 628E+03	8 542F-07	7 483F±02	
	11100				1.304	1.7 125 100	1.000E-01	1.0201.103	0.0426-02	1.4001.102	

Table 1. Truck Travel: Diesel Particulate Matter Increased Emissions

-	•	Round Trip	Emission	Increase in	Emissions	Emissions
Type of Vehicles	Source	Distance (mi)	Factor (g/mi)	Factor (g/mi) Trucks/Year	(Ib/yr)	(Ib/day)
Milk Tankers	MTT	0.00	0.02	0	0.00E+00	0.00E+00
Commodity Delivery	CTT	0.00	0.02	0	0.00E+00	0.00E+00
Manure Transport	SMTT	0.45	0.02	30	7.26E-04	1.99E-06

10 Stanning emission factors for vehicle category "T7 Single Other Class 8" were obtained from the EMFAC2021 Web Database or Stanislaus County (2021) with an Aggregate Fleet Mix Traveling 10

Note 2: Increases in trucks/yr is from the Initial Study, page 17

Table 2. Truck Idling: Diesel Particulate Matter Increased Emissions

		Emission Factor	Minutes	Increase in	Emissions	Emissions
Type of Vehicles	Source	(g/hr-vehicle)	Idling/Truck	dling/Truck Trucks/Year	(lb/yr)	(lb/day)
Milk Tankers	ILM	0.002	15	0	0.00E+00	0.00E+00
Commodity Delivery	CTI	0.002	15	0	0.00E+00	0.00E+00
Manure Transport	SMTI	0.002	15	30	3.43E-05	9.39E-08

Note 1: Running emission factors for vehicle category "T7 Single Other Class 8" were obtained from the EMFAC2021 Web Database for Stanislaus County (2021) with an Aggregate Fleet Mix Idling. Note 2: Increases in trucks/yr is from the Initial Study, page 17

Table 3. Tractors: Diesel Particulate Matter Increased Emissions

	Source				Emission		
	(# Volume				Factor	Emissions	Emissions
	Sources)	윺	Load Factor	Hours/Year	(g/hp-hr)	(lb/yr)	(lb/day)
Feed Loading	FLT	120	0.37	365	1.49E-02	5.33E-01	1.46E-03
Bedding Delivery	FBDT	160	0.37	20	1.49E-02	9.73E-02	1.87E-03
Manure Scraping	MST	160	0.37	0	1.49E-02	0.00E+00	0.00E+00
Manure Loading	MLT	120	0.37	0	1.49E-02	0.00E+00	0.00E+00
Feed Delivery	FBDT	160	0.37	365	1.49E-02	7.10E-01	1.95E-03

Note1: Emissions based on EPA's *Nonroad Compression-Ignition* Engines - Exhaust Emission Standards for the appropriate year and HP https://nepis.epa.gov/Exe/ZyPDF.cgi?Dockey=P100OA05.pdf
Note 2: Increase in hours/day was provided by the project applicant

Table 4. Truck Travel: NOx Increased Emissions

		Round Trip	Emission	Increase in	Emissions	Emissions
	Source	Distance (mi)	Factor (g/mi) Trucks/Year	Trucks/Year	(lb/yr)	(lb/Max hr)
Milk Tankers	MTT	0.00	7.18	0	0.00E+00	0.00E+00
Commodity Delivery	CTT	0.00	7.18	0	0.00E+00	0.00E+00
Manure Transport	LIMS	0.45	7 18	30	2 14F-01	0.0F+00

Note 1: Running emission factors for vehicle category "T7 Single Other Class 8" were obtained from the EMFAC2021 Web Database for Stanislaus County (2021) with an Aggregate Fleet Mix Traveling 10 MF Note 2: Increases in trucks/yr is from the applicant

Table 5. Truck Idling: NOx Increased Emissions

15 0 0.00E+00 0.00E+00 1.00E+00 1.00E+00 0.00E+00 1.5 0 0.00E+00 0.00E+00 1.5 30 1.76E-02 0.00E+00 1.00E+00 1.0	e) Idlina/Truck Trucks/Year
15 0 0.00E+00 0.00E+00 15 30 1.76E-02 0.00E+00 ass 8" were obtained from the EMFAC2021 Web Database for Stanislaus (1
15 30 1.76E-02 0.00E+00 ass 8" were obtained from the EMFAC2021 Web Database for Stanislaus (1.06
ass 8" were obtained from the EMFAC2021 Web Database for Stanislaus (1.06
	Note 1: Running emission factors for vehicle category "17 Single Other Clas Note 2: Increases in trucks/yr is from the Initial Study, page 17

Table 6. Tractors: NOx Increased Emissions

	Source					Emission		
	(# Volume					Factor	Emissions	Emissions
	Sources)	윺	Load Factor	Hours/day	Days/Year	(g/hp-hr)	(lb/yr)	(Ib/Max hr)
Feed Loading	FLT	120	0.37	1	365	2.98E-01	1.066E+01	0.00E+00
Bedding Delivery	BDT	160	0.37	_	20	2.98E-01	1.95E+00	0.00E+00
Manure Scraping	MST	160	0.37	0	0	2.98E-01	0.00E+00	0.00E+00
Manure Loading	MLT	120	0.37	0	0	2.98E-01	0.00E+00	0.00E+00
Feed Delivery	FDT	160	0.37	-	365	2.98E-01	1.42E+01	0.00E+00

Note1: Emissions based on EPA's Nonroad Compression-Ignition Engines - Exhaust Emission Standards for the appropriate year and HP https://nepis.epa.gov/Exe/ZyPDF.cgi?Dockey=P100OA05.pdf
Note 2: Increase in hours/day was provided by the project applicant
Note 3: Load factors from CalEEMod's Appendix D Table 3.3 OFFROAD Default Horsepower and Load Factors

Table 7. Truck Travel: SOx Increased Emissions

		Round Trip	Emission	Increase in	Emissions	Emissions	Emissions	Emissions
Type of Vehicles	Source	Distance (mi)	Factor (g/mi) Trucks/Year	Trucks/Year	(Ib/yr)	(lb/Max 24-hr)	(Ib/Max 3-hr)	(lb/Max 1-hr)
Milk Tankers	MTT	0.00	0.03	0	0.00E+00	0.00E+00	0.00E+00	0.00E+00
Commodity Delivery	CTT	0.00	0.03	0	0.00E+00	0.00E+00	0.00E+00	0.00E+00
Manure Transport	SMTT	0.45	0.03	30	8.77E-04	2.92E-05	0.00E+00	0.00E+00

Note 1: Running emission factors for vehicle category "T7 Single Other Class 8" were obtained from the EMFAC2021 Web Database for Stanislaus County (2021) with an Aggregate Fleet Mix Traveling 10 Note 2: Increases in trucks/yr is from the applicant

Table 8. Truck Idling: SOx Increased Emissi	x Increased Err	nissions						
		Emission Factor	Minutes	Increase in	Emissions	Emissions	Emissions	Emissions
Type of Vehicles	Source	(g/hr-vehicle)	Idling/Truck	Trucks/Year	(lb/yr)	(lb/Max 24-hr)	(Ib/Max 3-hr)	(lb/Max 1-hr)
Milk Tankers	MTI	0.002	15	0	0.00E+00	0.00E+00	0.00E+00	0.00E+00
Commodity Delivery	CI	0.002	15	0	0.00E+00	0.00E+00	0.00E+00	0.00E+00
Manure Transport	SMTI	0.002	15	30	3.07E-05	1.02E-06	0.00E+00	0.00E+00

Note 1: Running emission factors for vehicle category "T7 Single Other Class 8" were obtained from the EMFAC2021 Web Database for Stanislaus County (2021) with an Aggregate Fleet Mix Idling. Note 2: Increases in trucks/yr is from the Initial Study, page 17

Table 9. Tractors: SOx Increase Emissions

	Source					Emission				
	(# Volume					Factor	Emissions	Emissions (Ib/Max	Emissions	Emissions
	Sources)	₽	Load Factor	Hours/day	Days/Year	(g/hp-hr)	(lb/yr)	24-hr)	(Ib/Max 3-hr)	(lb/Max 1-hr)
Feed Loading	FLT	120	0.37	1	365	5.00E-03	1.79E-01	4.89E-04	0.00E+00	0.00E+00
Bedding Delivery	BDT	160	0.37	-	20	5.00E-03	3.26E-02	6.53E-04	8.16E-05	2.72E-05
Manure Scraping	MST	160	0.37	0	0	5.00E-03	0.00E+00	0.00E+00	0.00E+00	0.00E+00
Manure Loading	MLT	120	0.37	0	0	5.00E-03	0.00E+00	0.00E+00	0.00E+00	0.00E+00
Feed Delivery	FDT	160	0.37	_	365	5.00E-03	2.38E-01	6.53E-04	0.00E+00	0.00E+00
	L									

Note1: Emissions based on CalEEmod's Appendix D, dafualts for the appropriate year and HP

Note 2: Increase in hours/day was provided by the project applicant

Note 3: Load factors from CalEEMod's Appendix D Table 3.3 OFFROAD Default Horsepower and Load Factors

Table 10. Truck Travel: CO Increased Emissions

		Round Trip	Emission	Increase in	Increase in Emissions	Emissions
Type of Vehicles	Source	Distance (mi)	Factor (g/mi)	Trucks/Year	(lb/Max 8-yr)	(lb/Max hr)
Milk Tankers	MTT	0.00	1.25	0	0.00E+00	0.00E+00
Commodity Delivery	CTT	0.00	1.25	0	0.00E+00	0.00E+00
Manure Transport	SMTT	0.45	1.25	30	1.25E-03	0.00E+00

Note 1: Running emission factors for vehicle category "T7 Single Other Class 8" were obtained from the EMFAC2021 Web Database for Stanislaus County (2021) with an Aggregate Fleet Mix Trav Note 2: Increases in trucks/yr is from the applicant

Table 11. Truck Idling: CO Increased Emissions

		Emission Factor	Minutes	Increase in	Emissions	Emissions
Type of Vehicles	Source	(g/hr-vehicle)	Idling/Truck	dling/Truck Trucks/Year (Ib/Max 8-hr)	(Ib/Max 8-hr)	(lb/Max hr)
Milk Tankers	MTI	0.98	15	0	0.00E+00	0.00E+00
Commodity Delivery	CTI	0.98	15	0	0.00E+00	0.00E+00
Manure Transport	SMTI	0.98	15	30	5.43E-04	0.00E+00

Note 1: Running emission factors for vehicle category "17 Single Other Class 8" were obtained from the EMFAC2021 Web Database for Stanislaus County (2021) with an Aggregate Fleet Mix Idlin Note 2: Increases in trucks/yr is from the Initial Study, page 17

Table 12. Tractors: CO Increase Emissions

	Source					Emission			
	(# Volume					Factor	Emissions	Emissions	Emissions
	Sources)	H	Load Factor	Hours/day	Days/Year	(g/hp-hr)	(lb/yr)	(lb/Max 8-hr)	(lb/Max hr)
Feed Loading	FLT	120	0.37	1	365	2.61E+00	9.32E+01	2.55E-01	0.00E+00
Bedding Delivery	BDT	160	0.37	1.00	20.00	3.73E+00	2.43E+01	6.67E-02	0.00E+00
Manure Scraping	MST	160	0.37	0.00	0.00	3.73E+00	0.00E+00	0.00E+00	0.00E+00
Manure Loading	MLT	120	0.37	0.00	0.00	3.73E+00	0.00E+00	0.00E+00	0.00E+00
Feed Delivery	FDT	160	0.37	_	365	2.61E+00	1.24E+02	3.41E-01	0.00E+00

Note1: Emissions based on EPA's Nonroad Compression-Ignition Engines - Exhaust Emission Standards for the appropriate year and HP

https://nepis.epa.gov/Exe/ZyPDF.cgi?Dockey=P1000A05.pdf

Note 2: Increase in hours/day was provided by the project applicant Note 3: Load factors from CalEEMod's Appendix D Table 3.3 OFFROAD Default Horsepower and Load Factors

Page 1 of 22

Date: 2/16/2022 2:05 PM

Silveira Dairy - Stanislaus County, Annual

EMFAC Off-Model Adjustment Factors for Gasoline Light Duty Vehicle to Account for the SAFE Vehicle Rule Not Applied

Silveira Dairy

Stanislaus County, Annual

1.0 Project Characteristics

1.1 Land Usage

Land Uses	Size	Metric	Lot Acreage	Floor Surface Area	Population
General Heavy Industry 32,480.00 0 0 0 0 0 0 0 0 0 0 0 0 0 0 0 0 0	32.48	1000sqft	0.75	32,480.00	0

1.2 Other Project Characteristics

Urbanization	Rural	Wind Speed (m/s)	2.2	Precipitation Freq (Days)	46
Climate Zone	ဧ			Operational Year	2022
Utility Company	Pacific Gas and Electric Company	Company			
CO2 Intensity (Ib/MWhr)	203.98	CH4 Intensity (Ib/MWhr)	0.033	N2O Intensity (Ib/MWhr)	0.004

1.3 User Entered Comments & Non-Default Data

Project Characteristics -

Land Use -

Construction Phase - Construction occurs during 6-month period

Trips and VMT -

Grading -

Vehicle Trips - Operational emissions not calculated.

Consumer Products - Operational emissions not calculated.

Area Coating - Operational emissions not calculated.

Landscape Equipment - Operational emissions not calculated.

Energy Use - Operational emissions not calculated.

Water And Wastewater - Operational emissions not calculated.

Silveira Dairy - Stanislaus County, Annual

Page 2 of 22

EMFAC Off-Model Adjustment Factors for Gasoline Light Duty Vehicle to Account for the SAFE Vehicle Rule Not Applied

Solid Waste - Operational emissions not calculated.

Construction Off-road Equipment Mitigation -

Fleet Mix -

Table Name	Column Name	Default Value	New Value
tblAreaCoating	ReapplicationRatePercent	10	0
tblConstDustMitigation	WaterUnpavedRoadVehicleSpeed	0	15
tblConstructionPhase	NumDays	100.00	117.00
tblConstructionPhase	NumDays	2.00	10.00
tblConstructionPhase	NumDays	1.00	5.00
tblConstructionPhase	PhaseEndDate	12/13/2022	8/31/2022
tblConstructionPhase	PhaseEndDate	3/8/2022	3/21/2022
tblConstructionPhase	PhaseEndDate	3/2/2022	3/7/2022
tblConstructionPhase	PhaseStartDate	3/9/2022	3/22/2022
tblConstructionPhase	PhaseStartDate	3/3/2022	3/8/2022
tblConsumerProducts	ROG_EF	2.14E-05	0
tblConsumerProducts	ROG_EF_Degreaser	3.542E-07	0
tblConsumerProducts	ROG_EF_PesticidesFertilizers	5.152E-08	0
tblEnergyUse	LightingElect	2.70	0.00
tblEnergyUse	NT24E	4.16	0.00
tblEnergyUse	NT24NG	3.84	0.00
tblEnergyUse	T24E	1.75	0.00
tblEnergyUse	T24NG	16.86	0.00
tblLandscapeEquipment	NumberSummerDays	180	0
tblProjectCharacteristics	UrbanizationLevel	Urban	Rural
tblSolidWaste	SolidWasteGenerationRate	40.28	0.00
tbIVehicleTrips	ST_TR	6.42	0.00
tbIVehicleTrips	SU_TR	5.09	0.00
tblVehicleTrips	WD_TR	3.93	0.00

Page 3 of 22

Date: 2/16/2022 2:05 PM

Silveira Dairy - Stanislaus County, Annual

EMFAC Off-Model Adjustment Factors for Gasoline Light Duty Vehicle to Account for the SAFE Vehicle Rule Not Applied

0.00	
	•
7,511,000.00	
	•
IndoorWaterUseRate	
	•
tblWater	

2.0 Emissions Summary

2.1 Overall Construction

Unmitigated Construction

C02e		82.0225	82.0225
NZO		1.0600e- 003	1.0600e- 82 003
CH4	MT/yr	0.0219	0.0219
Total CO2	M	81.1589	81.1589
NBio- CO2		81.1589	81.1589
Bio- CO2		0.000.0	0.000.0
Exhaust PM2.5 Total Bio- CO2 NBio- CO2 Total CO2 PM2.5		0.0252 0.0657 0.0164 0.0232 0.0396 0.0000 81.1589 81.1589 0.0219 1.0600e- 82.0225 0.0252 0.03	0.0396
Exhaust PM2.5		0.0232	0.0232
Fugitive PM2.5		0.0164	0.0164
PM10 Total		0.0657	0.0657
Exhaust PM10	tons/yr	0.0252	0.0252
Fugitive PM10	ton	0.0405	0.0405
SO2		0.0517 0.5063 0.4985 9.1000e- 0.0405	0.4985 9.1000e-
00		0.4985	0.4985
NOX		0.5063	0.5063
ROG		0.0517	0.0517
	Year	2022	Maximum

Mitigated Construction

C02e		82.0224	82.0224
NZO		1.0600e- 003	1.0600e- 82 003
CH4	/yr	0.0219	0.0219
Total CO2	MT/yr	81.1588	81.1588
NBio- CO2		81.1588	81.1588
Bio- CO2		0.000.0	0.000
Exhaust PM2.5 Total Bio- CO2 NBio- CO2 Total CO2 CH4 PM2.5		0.0252 0.0487 8.4500e- 0.0232 0.0317 0.0000 81.1588 81.1588 0.0219 1.0600e- 82.0224 0.03	0.0317
Exhaust PM2.5		0.0232	0.0232
Fugitive PM2.5		8.4500e- 003	8.4500e- 003
PM10 Total		0.0487	0.0487
Exhaust PM10	s/yr	0.0252	0.0252
Fugitive PM10	tons/yr	0.0235	0.0235
SO2		9.1000e- 004	0.4985 9.1000e-
00		0.4985	0.4985
×ON		0.5063	0.0517 0.5063
ROG		0.0517 0.5063 0.4985 9.1000e- 0.0235	0.0517
	Year	2022	Maximum

Page 4 of 22

Date: 2/16/2022 2:05 PM

Silveira Dairy - Stanislaus County, Annual

EMFAC Off-Model Adjustment Factors for Gasoline Light Duty Vehicle to Account for the SAFE Vehicle Rule Not Applied

C02e	0.00	
N20	0.00	
СН4	0.00	
Total CO2	0.00	
Bio- CO2 NBio-CO2 Total CO2	0.00	
Bio- CO2	0.00	
PM2.5 Total	20.02	
Exhaust PM2.5	0.00	
Fugitive PM2.5	48.38	
PM10 Total	25.90	
Exhaust PM10	0.00	
Fugitive PM10	42.04	
S02	0.00	
00	0.00	
NOx	0.00	
ROG	0.00	
	Percent Reduction	

Quarter	Start Date	End Date	Maximum Unmitigated ROG + NOX (tons/quarter)	Maximum Mitigated ROG + NOX (tons/quarter)
1	3-1-2022	5-31-2022	0.2897	0.2897
2	6-1-2022	8-31-2022	0.2656	0.2656
		Highest	0.2897	0.2897

2.2 Overall Operational

Unmitigated Operational

CO2e		0.0000	0.0000	0.0000	0.0000	0.0000	0.0000
N20		0.0000	0.0000	0.0000	0.0000	0.000	0.0000
CH4	/yr	0.000.0	0.0000	0.0000	0.0000	0.0000	0.0000
Total CO2	MT/yr	0.000.0	0.000.0	0.0000	0.000.0	0.000.0	0.0000
NBio- CO2		0.0000	0.0000	0.0000	0.0000	0.0000	0.0000
Bio- CO2 NBio- CO2 Total CO2		0.0000	0.0000	0.0000	0.0000	0.0000	0.0000
PM2.5 Total		0.0000	0.0000	0.0000	0.0000	0.0000	0.0000
Exhaust PM2.5		0.0000	0.0000	0.0000	0.0000	0.0000	0.0000
Fugitive PM2.5			 	0.0000	 		0.0000
PM10 Total		0.0000	0.0000	0.0000	0.0000	0.0000	0.0000
Exhaust PM10	s/yr	0.0000 0.0000	0.0000	0.0000	0.0000	0.0000	0.0000
Fugitive PM10	tons/yr			0.0000			0.0000
SO2		0.0000	0.0000	0.0000	r 		0.0000
00		0.0000	0.0000	0.0000			0.000
×ON		0.0000 0.0000 0.0000	0.0000 0.0000 0.0000	0.0000 0.0000			0.0000
ROG		0.0000	0.0000	0.0000			0.0000
	Category	Area	Energy	Mobile	Waste	Water	Total

Page 5 of 22

Date: 2/16/2022 2:05 PM

Silveira Dairy - Stanislaus County, Annual

EMFAC Off-Model Adjustment Factors for Gasoline Light Duty Vehicle to Account for the SAFE Vehicle Rule Not Applied

2.2 Overall Operational

Mitigated Operational

CO2e		0.0000	0.0000	0.0000	0.0000	0.0000	0.0000
N20		0.0000	0.0000	0.0000	0.0000	0.0000	0.0000
CH4	yr	0.000.0	0.000.0	0.000.0	0.000.0	0.0000	0.0000
Total CO2	MT/yr	0.0000	0.0000	0.0000	0.0000	0.0000	0.000
VBio- CO2		0.0000	0.0000	0.0000	0.0000	0.0000	0.000
Bio- CO2 NBio- CO2 Total CO2		0.000.0	0.000.0	0.000.0	0.000.0	0.000.0	0.0000
PM2.5 Total		0000.0	0000.0	0000.0	0000.0	0.000.0	0.0000
Exhaust PM2.5		0.000.0	0.0000	0.000.0	0.000.0	0.000.0	0.000
Fugitive PM2.5				0.0000			0.000
PM10 Total		0.0000	0.0000	0.0000	0.0000	0.0000	0.000
Exhaust PM10	s/yr	0.0000	0.0000	0.0000	0.0000	0.0000	0.0000
Fugitive PM10	tons/yr			0.0000			0.000
SO2		0.0000	0.0000	0.0000			0.0000
00		0.0000 0.0000 0.0000	0.0000	0.0000			0.0000
XON		0.0000	0.0000	0.0000			0.0000
ROG		0.0000	0.0000	0.000			0.000
	Category	Area	Energy	Mobile	Waste	Water	Total

CO2e	00'0
N20	00'0
СН4	0.00
Total CO2	0.00
NBio-CO2	00:00
Bio- CO2 NBio-CO2 Total CO2	00:0
PM2.5 Total	00:00
Exhaust PM2.5	00:0
Fugitive PM2.5	00'0
PM10 Total	00:0
Exhaust PM10	00'0
Fugitive PM10	00'0
80 2	0.00
00	00'0
×ON	00'0
ROG	00'0
	Percent Reduction

3.0 Construction Detail

Construction Phase

Phase Description			
	2.	10	117
Num Days Num Days Week	2		5
End Date	3/7/2022	3/21/2022	8/31/2022
Start Date	3/1/2022	3/8/2022	3/22/2022 8/31/2022
Phase Type	Site Preparation		Building Construction
Phase Name	Site Preparation	Grading	Building Construction
Phase Number	_	7	3

Silveira Dairy - Stanislaus County, Annual

EMFAC Off-Model Adjustment Factors for Gasoline Light Duty Vehicle to Account for the SAFE Vehicle Rule Not Applied

Acres of Grading (Site Preparation Phase): 2.5

Acres of Grading (Grading Phase): 7.5

Acres of Paving: 0

Residential Indoor: 0; Residential Outdoor: 0; Non-Residential Indoor: 0; Non-Residential Outdoor: 0; Striped Parking Area: 0 (Architectural Coating – sqft)

OffRoad Equipment

Graders 1 Tractors/Loaders/Backhoes 1 Graders 1 Rubber Tired Dozers 1 Stion Cranes Stion Forklifts Tractors/Loaders/Backhoes 2 Stion Tractors/Loaders/Backhoes	Phase Name	Offroad Equipment Type	Amount	Usage Hours	Horse Power	Load Factor
Tractors/Loaders/Backhoes Graders Graders Rubber Tired Dozers Tractors/Loaders/Backhoes tion Tractors/Loaders/Backhoes 1 Tractors/Loaders/Backhoes 2	Site Preparation	Graders		8.00	187	0.41
Graders Rubber Tired Dozers Tractors/Loaders/Backhoes Construction Forklifts Construction Tractors/Loaders/Backhoes 2	aration	Tractors/Loaders/Backhoes		8.00	97	0.37
Rubber Tired Dozers Tractors/Loaders/Backhoes Cranes Forklifts Tractors/Loaders/Backhoes		Graders	; ; ; ; ; ; ; ;	00.9	187	0.41
Tractors/Loaders/Backhoes 1 Cranes 1 Forklifts 2 Tractors/Loaders/Backhoes 2		Rubber Tired Dozers		0.00	247	0.40
Cranes 1 Forklifts 2 Tractors/Loaders/Backhoes 2		Tractors/Loaders/Backhoes		7.00	76	0.37
Forklifts 2		Cranes	;	4.00	231	0.29
Tractors/Loaders/Backhoes -	Building Construction	Forklifts	7	0.00	68	0.20
	Building Construction	Tractors/Loaders/Backhoes	2-	8.00	26	0.37

Trips and VMT

350	100000000000000000000000000000000000000		T //		14/0.le. T	T	The children	-1-:4-/////	, open //	
Orroad Equipment Worker Inp Count Number			Vendor I rip Number	nauiing I rip Number	ndor rip Hauling rip Vendor rip Hauling rip Number Length Length Length	vendor I rip Length	Hauling Trip Length	worker venicle Class	vendor Vehicle Class	vendor Hauling Vehicle Class
		2.00	00:00					20.00 LD_Mix	HDT_Mix	HHDT
က	! !	8.00	:			9.9	20.00 LD_	!	HDT_Mix	HHDT
٥ .		14.00	5.00	0.00		16.80 6.60 20.00 LD_Mix	20.00		HDT_Mix	ННОТ

3.1 Mitigation Measures Construction

Water Exposed Area

Reduce Vehicle Speed on Unpaved Roads

Date: 2/16/2022 2:05 PM Page 7 of 22 CalEEMod Version: CalEEMod.2020.4.0

Silveira Dairy - Stanislaus County, Annual

EMFAC Off-Model Adjustment Factors for Gasoline Light Duty Vehicle to Account for the SAFE Vehicle Rule Not Applied

3.2 Site Preparation - 2022

Unmitigated Construction On-Site

Unmitigated Construction Off-Site

CO2e		0.0000	0.0000	0.1291	0.1291
NZO		0.0000 0.0000 0.0000	0.000.0	0.000.0	0.0000
CH4	/yr	0.0000	0.0000	0.0000	0.0000
Total CO2	MT/yr	0.0000	0.0000	0.1280	0.1280
Bio- CO2 NBio- CO2 Total CO2		0.0000	0.0000	0.0000 0.1280	0.1280
Bio- CO2		0.0000	0.0000	0.0000	0.0000
PM2.5 Total		0.0000 0.0000 0.0000 0.0000 0.0000	0.0000	4.0000e- 005	4.0000e- 005
Exhaust PM2.5		0.000.0	0.0000	0.0000	0.0000
Fugitive PM2.5		0.0000	0.0000	4.0000e- 005	4.0000e- 005
PM10 Total		0.0000	0.0000	1.6000e- 004	1.6000e- 004
Exhaust PM10	s/yr	0.0000	0.0000	0.0000	0.0000
Fugitive PM10	tons/yr	0.0000	0.0000	1.6000e- 004	1.6000e- 004
SO2		0.0000	0.0000	0.0000	0.0000 1.6000
00		0.0000	0.0000	5.2000e- 004	5.2000e- 004
XON		0.0000	0.0000	4.0000e- 005	6.0000e- 4.0000e- 5.2000e- 005 004
ROG		0.0000 0.0000 0.0000 0.0000 0.0000	0.0000	6.0000e- 4.0000e- 5.2000e- 0.0000 1.6000e- 005 005 004	6.0000e- 005
	Category			Worker	Total

Date: 2/16/2022 2:05 PM Page 8 of 22 CalEEMod Version: CalEEMod.2020.4.0

Silveira Dairy - Stanislaus County, Annual

EMFAC Off-Model Adjustment Factors for Gasoline Light Duty Vehicle to Account for the SAFE Vehicle Rule Not Applied

3.2 Site Preparation - 2022

Mitigated Construction On-Site

	ROG	NOx	00	802	Fugitive PM10	Exhaust PM10	PM10 Total	Fugitive PM2.5	Exhaust PM2.5	PM2.5 Total	Bio- CO2	NBio- CO2	Bio- CO2 NBio- CO2 Total CO2	CH4	NZO	CO2e
Category					tons/yr	s/yr							MT/yr	/yr		
#					ф	0.0000	5.2000e- 004	0.0000 5.2000e- 6.0000e- 0.0000 004 005	0.0000	6.0000e- 005	0.000.0	0.0000	0.0000	0.0000	0.000.0	0.0000
Off-Road	1.4500e- 0.0173 9 003	0.0173	9.9000e- 2.0000e- 003 005	2.0000e- 005		6.4000e- 6.4000e- 004 004	6.4000e- 004		5.9000e- 5. 004	5.9000e- 004	0.000.0	0.0000 2.1376	2.1376	6.9000e- 004	6.9000e- 0.0000 004	2.1549
Total	1.4500e- 003	0.0173	9.9000e- 2.0000e- 5.2000e- 003 005 004	2.0000e- 005		6.4000e- 004	1.1600e- 003	6.0000e- 005	5.9000e- 004	6.5000e- 004	0.0000	2.1376	2.1376	6.9000e- 004	0.0000	2.1549

Mitigated Construction Off-Site

	ROG	×ON	8	S02	Fugitive PM10	Exhaust PM10	PM10 Total	Fugitive PM2.5	Exhaust PM2.5	PM2.5 Total	Bio- CO2	Bio- CO2 NBio- CO2 Total CO2	Total CO2	CH4	N20	CO2e
Category					tons/yr	s/yr							MT/yr	yr		
Hauling 0.0000 0.0000 0.0000 0.0000	0.0000	0.0000	0.0000	0.000.0		0.0000	0.0000	0.0000	0.0000	0.0000 0.0000 0.0000 0.0000 0.0000 0.0000 0.0000 0.0000 0.0000 0.0000	0.000.0	0.0000	0.0000	0.000.0	0.000.0	0.0000
:	0.0000	0.0000 0.0000 0.0000 0.0000	0.0000	0.000.0	0.0000	0.0000	0.0000	0.0000	0.0000	0.000.0	0000.0	0.0000	0.0000	0.0000	0.000.0	0.0000
Worker	6.0000e- 005	6.0000e- 4.0000e- 5.2000e- 0.0000 1.6000e- 005 005 004 004	5.2000e- 004	0.0000	1.6000e- 004	0.0000	1.6000e- 004	1.6000e- 4.0000e- 004 005	0.0000	4.0000e- 005	0.0000	0.1280	0.1280	0.0000	0.0000	0.1291
Total	6.0000e- 005	6.0000e- 0.05 0.000 0.0000 0.0000 0.0000 0.000e- 0.005 0.000 0.0000 0.00	5.2000e- 004	0.0000	1.6000e- 004	0.000	1.6000e- 004	4.0000e- 005	0.0000	4.0000e- 005	0.0000	0.1280	0.1280	0.0000	0.0000	0.1291

Date: 2/16/2022 2:05 PM Page 9 of 22 CalEEMod Version: CalEEMod.2020.4.0

Silveira Dairy - Stanislaus County, Annual

EMFAC Off-Model Adjustment Factors for Gasoline Light Duty Vehicle to Account for the SAFE Vehicle Rule Not Applied

3.3 Grading - 2022

Unmitigated Construction On-Site

	ROG	×ON	00	S02	Fugitive PM10	Exhaust PM10	PM10 Total	Fugitive PM2.5	Exhaust PM2.5	PM2.5 Total	Bio- CO2	Bio- CO2 NBio- CO2 Total CO2	Total CO2	CH4	N20	CO2e
Category					tons/yr	s/yr							MT/yr	/yr		
					0.0266	0.0000 0.0266		0.0128	0.000.0	0.0128	0.0000	0.0000	0.0000	0.0000 0.0000	0.000.0	0.0000
Off-Road	5.4200e- 0.0600 0.0297 7.0000e- 003 005	0.0600	0.0297	7.0000e- 005		2.5900e- 2.5900e- 003 003	2.5900e- 003		2.3800e- 2.3800e- 003 003	2.3800e- 003	0.0000	6.1907	6.1907 2.0000e- 003	2.0000e- 003	0.0000	6.2408
Total	5.4200e- 003	0.0600 0.0297 7.0000e- 005	0.0297	7.0000e- 005	0.0266	2.5900e- 003	0.0292	0.0128	2.3800e- C	0.0152	0.0000	6.1907	6.1907	2.0000e- 0.0	0.0000	6.2408

Unmitigated Construction Off-Site

CO2e		0.0000	0.0000	0.4132	0.4132
NZO		0.000.0	0.000.0	1.0000e- 005	1.0000e- 005
CH4	ýr	0.000.0	0.0000	1.0000e- 005	1.0000e- 005
Total CO2	MT/yr	0.000.0	0.0000	0.4095	0.4095
Bio- CO2 NBio- CO2 Total CO2		0.000.0	0.0000	0.4095	0.4095
Bio- CO2		0.0000	0.0000 0.0000	0.0000	0.0000
PM2.5 Total		0.0000	0.000.0	1.3000e- 004	1.3000e- 004
Exhaust PM2.5		0.000.0	0000	.0000	0000
Fugitive PM2.5		0.0000	0.0000	1.3000e- C	1.3000e- 0 004
PM10 Total		0.0000	0.0000	5.0000e- 004	5.0000e- 004
Exhaust PM10	s/yr	0.0000	0.0000	0.0000	0.000
Fugitive PM10	tons/yr	0.000.0	0.000.0	5.0000e- 004	5.0000e- 004
S02		0.000.0	0.000.0	0.000.0	0.0000
00		0.0000	0.0000	1.6600e- 003	1.9000e- 1.4000e- 1.6600e- 004 003
NOx		0.0000	0.0000	1.4000e- 004	1.4000e- 004
ROG		0.0000 0.0000 0.0000 0.0000 0.0000 0.0000 0.0000 0.0000 0.0000 0.0000 0.0000 0.0000 0.0000 0.0000 0.0000	0.0000 0.0000 0.0000 0.0000	1.9000e- 1.4000e- 1.6600e- 0.0000 004 004 003	1.9000e- 004
	Category		:	Worker	Total

Date: 2/16/2022 2:05 PM Page 10 of 22 CalEEMod Version: CalEEMod.2020.4.0

Silveira Dairy - Stanislaus County, Annual

EMFAC Off-Model Adjustment Factors for Gasoline Light Duty Vehicle to Account for the SAFE Vehicle Rule Not Applied

3.3 Grading - 2022

Mitigated Construction On-Site

CO2e		0.000.0	6.2408	6.2408				
N2O		0.0000 0.0000 0.0000 0.0000 0.0000	0.000.0	0000				
CH4	yr	0.0000	2.0000e- 0.0000 003	2.0000e- 003				
Bio- CO2 NBio- CO2 Total CO2	tons/yr	MT	TM	0.0000	6.1907	6.1907		
NBio- CO2				0.0000	6.1907	6.1907		
Bio- CO2		0.000.0	0.0000	0.000.0				
PM2.5 Total		5.0100e- 003	2.3800e- 003	7.3900e- 003				
Exhaust PM2.5						0.0000 0.0104 5.0100e- 0.0000 5.0100e- 0.00	2.3800e- 003	2.3800e- 003
Fugitive PM2.5				5.0100e- 003		0 5.0100e- 003		
PM10 Total			0.0104	2.5900e- 003	.013			
Exhaust PM10		0.0000	2.5900e- 2.5900e- 003 003	2.5900e- 0 003				
Fugitive PM10		0.0104						
8O5				7.0000e- 005	0.0297 7.0000e- 0.0104 005			
00			0.0297	0.0297				
×ON			0.0600	5.4200e- 0.0600 003				
ROG			5.4200e- 0.0600 0.0297 7.0000e- 003 005	5.4200e- 003				
	Category	st	Off-Road	Total				

Mitigated Construction Off-Site

	ROG	×ON	8	802	Fugitive PM10	Exhaust PM10	PM10 Total	Fugitive PM2.5	Exhaust PM2.5	PM2.5 Total	Bio- CO2	Bio- CO2 NBio- CO2 Total CO2	Total CO2	CH4	N20	CO2e
Category					tons/yr	s/yr							MT/yr	'yr		
	0.0000	0.0000	0.0000	0.000.0	0.0000	0.0000	0.0000	0.0000	0.0000	0.0000 0.0000 0.0000 0.0000 0.0000 0.0000 0.0000 0.0000 0.0000 0.0000	0.000.0	0.0000	0.0000	0.000.0	0.000.0	0.0000
	0.0000 0.0000 0.0000 0.0000	0.0000	0.0000	0.000.0	0.0000	0.0000	0.0000	0.0000 0.0000	0.0000	0.0000	0.000.0	0.0000	0.0000	0.0000	0.0000	0.0000
Worker	1.9000e- 1.4000e- 1.6600e- 0.0000 5.0000e- 004 004 003 004	1.4000e- 004	1.6600e- 003	0.0000	5.0000e- 004	0.0000	5.0000e- 004	e- 1.3000e- 004	0.0000	1.3000e- 004	0.0000	0.4095	0.4095	1.0000e- 1.0000e- 005 005	1.0000e- 005	0.4132
Total	1.9000e- 004	1.9000e- 1.4000e- 1.6600e- 004 004 003	1.6600e- 003	0.0000	0.0000 5.0000e- 004	0.0000	5.0000e- 004	1.3000e- 004	0.000	1.3000e- 004	0.0000	0.4095	0.4095	1.0000e- 005	1.0000e- 005	0.4132

Date: 2/16/2022 2:05 PM Page 11 of 22 CalEEMod Version: CalEEMod.2020.4.0

Silveira Dairy - Stanislaus County, Annual

EMFAC Off-Model Adjustment Factors for Gasoline Light Duty Vehicle to Account for the SAFE Vehicle Rule Not Applied

3.4 Building Construction - 2022
Unmitigated Construction On-Site

CO2e		59.0601	59.0601
N20		0.0000	0.0000
CH4	/yr	0.0190	0.0190
Total CO2	MT/yr	58.5864	58.5864
Bio- CO2 NBio- CO2 Total CO2		58.5864	58.5864
Bio- CO2		0.0000 58.5864 58.5864 0.0190 0.0000 59.0601	0.000.0
PM2.5 Total		0.0200 0.0200	0.0200
Exhaust PM2.5		0.0200	0.0200
Fugitive PM2.5			
PM10 Total		0.0218	0.0218
Exhaust PM10	tons/yr	0.0218	0.0218
Fugitive PM10			
8O5		6.7000e- 004	6.7000e- 004
00		0.4184	0.4184
×ON		0.4110	0.0402 0.4110 0.4184 6.7000e-
ROG		0.0402 0.4110 0.4184 6.7000e-	0.0402
	Category	Off-Road	Total

Unmitigated Construction Off-Site

CO2e		0.0000	5.5637	8.4606	14.0244		
N20	MT/yr	0.0000 0.0000 0.0000 0.0000	8.1000e- 004	2.4000e- 004	1.0500e- 003		
СН4		0.000.0	4.0000e- 005	2.4000e- 2. 004	2.8000e- 004		
Total CO2	MT,	0.0000	5.3229	8.3838	13.7068		
Bio- CO2 NBio- CO2 Total CO2				0.0000	5.3229	8.3838	13.7068 13.7068
Bio- CO2		0.0000	0.000.0	0.000.0	0.0000		
PM2.5 Total	tons/yr	0.0000	6.6000e- 004	2.7600e- 003	3.4200e- 003		
Exhaust PM2.5		0.0000	1.5000e- 004	0000e- 005	2.0000e- 004		
Fugitive PM2.5		0.0000	e- 5.1000e- 004	2.7000e- 5. 003	3.2100e- 003		
PM10 Total		0.0000	1.9100e- 003	0.0102	0.0121		
Exhaust PM10		tons/yr	0.000.0	1.7500e- 1.6000e- 1.9100e- 003 004 003	6.0000e- 005	2.2000e- 004	
Fugitive PM10			tons	0.000.0	1.7500e- 003	0.0102	0.0119
802		0.000.0	6.0000e- 005	9.0000e- 005	0.0383 1.5000e-		
00		0.0000	4.2300e- 003	0.0340	0.0383		
×ON		0.0000	0.0149	2.8500e- 003	4.4200e- 0.0177 003		
ROG		0.0000 0.0000 0.0000 0.0000 0.0000 0.0000 0.0000	5.7000e- 0.0149 4.2300e- 6.0000e- 004 003 005	3.8500e- 003	4.4200e- 003		
	Category		Vendor	Worker	Total		

Date: 2/16/2022 2:05 PM Page 12 of 22 CalEEMod Version: CalEEMod.2020.4.0

Silveira Dairy - Stanislaus County, Annual

EMFAC Off-Model Adjustment Factors for Gasoline Light Duty Vehicle to Account for the SAFE Vehicle Rule Not Applied

3.4 Building Construction - 2022

Mitigated Construction On-Site

C02e		29.0600	59.0600
N20		0.0000	0.0000
CH4	/yr	0.0190	0.0190
Total CO2	MT/yr	58.5863	58.5863
Bio- CO2 NBio- CO2 Total CO2		58.5863	58.5863
Bio- CO2		0.0200 0.0200 0.0000 58.5863 58.5863 0.0190 0.0000 59.0600	0.0000
PM2.5 Total		0.0200	0.0200
Exhaust PM2.5	ýsr	0.0200	0.0200
Fugitive PM2.5			
PM10 Total		0.0218	0.0218
Exhaust PM10		0.0218	0.0218
Fugitive PM10	tons/yr		
SO2		6.7000e- 004	6.7000e- 004
00		0.4184	0.4184
×ON		0.4110	0.4110 0.4184 6.7000e-
ROG		0.0402 0.4110 0.4184 6.7000e-	0.0402
	Category	Off-Road	Total

Mitigated Construction Off-Site

2e		000	337	906	244	
CO2e		0.00	5.5637	8.4606	14.0244	
NZO		0.0000	8.1000e- 004	2.4000e- 004	1.0500e- 003	
CH4	/yr	0.0000	4.0000e- 8. 005	2.4000e- 2. ⁴ 004	2.8000e- 004	
Total CO2	MT/yr	0.0000	5.3229	8.3838	13.7068	
Bio- CO2 NBio- CO2 Total CO2		0.0000 0.0000 0.0000	5.3229	8.3838	13.7068	
Bio- CO2		0.000.0	0.000.0	0.000.0	0000'0	
PM2.5 Total		0.0000 0.0000 0.0000 0.0000	6.6000e- 004	2.7600e- 003	3.4200e- 003	
Exhaust PM2.5		0.000.0	5000e- 004	0000e- 005	0000e- 004	
Fugitive PM2.5			0.0000	000	2.7000e- 5. 003	3.2100e- 2 003
PM10 Total		0.0000	.9100e- 003	.0102	0.0121	
Exhaust PM10	/yr	tons/yr	0.0000	3000e 004	6.0000e- 005	2.2000e- 004
Fugitive PM10	ton	0.0000	1.7500e- 003	0.0102	0.0119	
SO2		0.0000	6.0000e- 005	9.0000e- 005	1.5000e- 004	
00		0.0000	4.2300e- 003	0.0340	0.0383	
XON		0.0000	0.0149	2.8500e- 003	0.0177	
ROG		0.000 0.0000 0.0000 0.0000	5.7000e- 0.0149 4.2300e- 6.0000e- 004 005	3.8500e- 003	4.4200e- 003	
	Category		:	Worker	Total	



DEPARTMENT OF PLANNING AND COMMUNITY DEVELOPMENT



1010 10TH Street, Suite 3400, Modesto, CA 95354 Planning Phone: (209) 525-6330 Fax: (209) 525-5911 Building Phone: (209) 525-6557 Fax: (209) 525-7759

MITIGATED NEGATIVE DECLARATION

NAME OF PROJECT: Use Permit Application PLN2021-0056 – N&C Silveira Dairy

Hultberg Road

LOCATION OF PROJECT: 6025 Hultberg Road, between Bradbury Road and the

Merced County line, in the Turlock area. (APN: 057-017-006

and 057-017-007).

PROJECT DEVELOPER: N&C Silveira Dairy

DESCRIPTION OF PROJECT: Request to expand an existing dairy facility, operating on 32.57± acres of a 40 acre parcel in the General Agriculture (A-2-40) zoning district, to allow the herd size to increase from 897 mature cows to 1,500 and from 40 support stock to 80, and to allow construction of a 32,480± square-foot animal housing structure, and installation of a new mechanical separator.

Based upon the Initial Study, dated <u>June 10, 2022</u> the Environmental Coordinator finds as follows:

- 1. This project does not have the potential to degrade the quality of the environment, nor to curtail the diversity of the environment.
- 2. This project will not have a detrimental effect upon either short-term or long-term environmental goals.
- 3. This project will not have impacts which are individually limited but cumulatively considerable.
- 4. This project will not have environmental impacts which will cause substantial adverse effects upon human beings, either directly or indirectly.

The aforementioned findings are contingent upon the following mitigation measures (if indicated) which shall be incorporated into this project:

1. The following Best Management Practices shall be implemented as applicable: Positive drainage shall be included in project design and construction to ensure that excessive ponding does not occur. The design shall comply with Title 3, Division 2, Chapter 1, Article 22, Section 646.1 of the Food and Agriculture Code for construction and maintenance of dairy or facility surroundings, corrals, and ramps, as described below. Dirt or unpaved corrals, or unpaved lanes, shall not be located closer than 25 feet from the milking barn or closer than 50 feet from the milk house. Corral drainage must be provided. A paved (concrete or equivalent) ramp or corral shall be provided to allow the animals to enter and leave the milking barn. This paved area shall be curbed (minimum of 6 inches high and 6 inches wide) and sloped to a drain. Cow washing areas shall be paved (concrete or equivalent) and sloped to a drain. The perimeter of the area shall be constructed in a manner that will retain the wash water to a paved drained area. Paved access shall be provided to permanent feed racks, mangers, and water troughs. Water troughs shall be provided with: (1) a drain to carry the water from the corrals; and (2) pavement (concrete or equivalent) which is at least 10 feet wide at the drinking area. The cow standing platform at permanent feed racks shall be paved with concrete or equivalent for at least 10 feet back of the stanchion line. As unpaved areas are cleaned, depressions tend to form, allowing ponding and increased infiltration. Regular maintenance shall include filling of depressions. Personnel shall be taught the correct use of manure collection machines (wheel loaders or elevating scrapers).

- 2. The applicant shall comply with requirements of the approved Nutrient Management Plan (NMP) and Waste Management Plan (WMP) and implement Central Valley Regional Water Quality Control Board (CVRWQCB) requirements included in the individual Waste Discharge Requirements (WDR) for the proposed expansion. The application rates of liquid and/or solid manure identified within the NMP shall not exceed agronomic rates. Compliance shall be verified by the collection of nutrient samples for nitrogen, potassium, phosphorus, and salts prior to and during application periods to confirm agronomic rates within all portions of cropped areas receiving manure, and to protect water supplies.
- 3. The applicant shall comply with the permit requirements to protect surface waters and groundwater from salts in wastewater, in conformance with the Central Valley Regional Water Quality Control Board's (CVRWQCB) Resolution R5-2018-0034.
- 4. Groundwater monitoring of the on-site domestic and irrigation wells as required under the General Order and individual Waste Discharge Requirements (WDR) shall be completed by the dairy operator. Potential future groundwater monitoring wells may be sampled as required by the WDR or depending on the success of the regional representative monitoring program. A well monitoring schedule shall be incorporated into the WDR issued for the facility.
- 5. After project implementation and subsequent groundwater monitoring, if the dairy shows increased concentration in groundwater of constituents of concern, additional manure exportation, a reduction in herd size, or additional crop acres may be necessary to accommodate the proposed expansion. A new Report of Waste Discharge (ROWD) may be required by the Central Valley Regional Water Quality Control Board (CVRWQCB). The ROWD shall clearly demonstrate that the herd size will not constitute a threat to groundwater quality. If necessary, the CVRWQCB shall revise the WDR issued to the facility.

The Initial Study and other environmental documents are available for public review at the Department of Planning and Community Development, 1010 10th Street, Suite 3400, Modesto, California.

Initial Study prepared by: <u>Teresa McDonald, Associate Planner.</u>

Submit comments to: Stanislaus County

Planning and Community Development Department

1010 10th Street, Suite 3400 Modesto, California 95354

SUMMARY OF RESPONSES FOR ENVIRONMENTAL REVIEW REFERRALS

PROJECT: USE PERMIT APPLICATION NO. PLN2021-0056 - N&C SILVEIRA DAIRY - HULTBERG ROAD

REFERRED TO:					ONDED		RESPONSE			ATION SURES	COND	ITIONS
	2 WK	30 DAY	PUBLIC HEARING NOTICE	YES	ON	WILL NOT HAVE SIGNIFICANT IMPACT	MAY HAVE SIGNIFICANT IMPACT	NO COMMENT NON CEQA	YES	ON	YES	ON
CA DEPT OF FISH & WILDLIFE	Х	Х	Х		Х							
CA DEPT OF CONSERVATION	Х	Х	Х		Х							
CA OPR STATE CLEARINGHOUSE	Х	Х	Х		Х							
CA RWQCB CENTRAL VALLEY REGION	Х	Х	Х	Х				Х		Х	Х	
COOPERATIVE EXTENSION	Х	Х	Х		Х							
COUNTY OF: MERCED	Х	Х	Х		Х							
FIRE PROTECTION DIST: MOUNTAIN VIEW	Х	Х	Х		Х							
GSA: WEST TURLOCK SUBBASIN	Х	Х	Х		Х							
IRRIGATION DISTRICT: TURLOCK	Х	Х	Х	Х				Х		Х	Х	
MOSQUITO DISTRICT: TURLOCK	Х	Х	Х		Х							
MT VALLEY EMERGENCY MEDICAL	Х	Х	Х		Х							
PACIFIC GAS & ELECTRIC	Х	Х	Х		Х							
SAN JOAQUIN VALLEY APCD	Х	Х	Х	Х				Х		Х	Х	
SCHOOL DISTRICT 1: CHATOM UNION	Х	Х	Х		Х							
SCHOOL DISTRICT 2: TURLOCK UNIFIED	Х	Х	Х		Х							
STAN CO AG COMMISSIONER	Х	Х	Х		Х							
STAN CO BUILDING PERMITS DIVISION	Х	Х	Х		Х							
STAN CO CEO	Х	Х	Х		Х							
STAN CO DER	Х	Х	Х	Х				Х		Х		Х
STAN CO ERC	Х	Х	Х	Х				Х		Х		Х
STAN CO FARM BUREAU	Х	Х	Х		Х							
STAN CO HAZARDOUS MATERIALS	Х	Х	Х	Х				Х		Х	Х	
STAN CO MILK AND DAIRY		Х	Х	Х				Х		Х		Х
STAN CO PUBLIC WORKS	Х	Х	Х	Х				Х		Х	Х	
STAN CO SHERIFF	Х	Х	Х		Х							
STAN CO SUPERVISOR DIST 2: CHIESA	Х	Х	Х		Х							
STAN COUNTY COUNSEL	Х	Х	Х		Х							
STANISLAUS FIRE PREVENTION BUREAU	Х	Х	Х		Х							
STANISLAUS LAFCO	Х	Х	Х		Х							
SURROUNDING LAND OWNERS		Х	Х		Х							
STATE OF CA SWRCB DIVISION OF	v	v	V		V							
DRINKING WATER DIST. 10	X	X	X		X							
TELEPHONE COMPANY: AT&T	X	X	X		X							
USDA NRCS	X	X	X		X							
US FISH & WILDLIFE	Х	Х	Х		Х				ĺ	I	I	1

176 EXHIBIT F

I:\Planning\Staff Reports\UP\2021\PLN2021-0056 - N&C Silveira Dairy-Hultberg Road\Planning Commission\August 18, 2022\Staff Report\Exhibit F - Environmental Review Referrals