#### THE BOARD OF SUPERVISORS OF THE COUNTY OF STANISLAUS AGENDA ITEM

DEPT: Chief Executive Office

BOARD AGENDA:6.1 AGENDA DATE: November 23, 2021

CONSENT

CEO CONCURRENCE: YES

4/5 Vote Required: No

#### SUBJECT:

Public Hearing to Accept an Update on the County's 2021 Redistricting Project and Receive Comments Regarding Draft Supervisorial District Map Alternative 1 and Visualizations 2 and 3

#### **STAFF RECOMMENDATION:**

- 1. Receive an update on the County's 2021 Redistricting Project;
- 2. Open the public hearing to receive comments on the Draft Supervisorial District Map Alternative 1 and Visualizations 2 and 3; and
- 3. Direct staff to make modifications to maps as needed or for purposes of review.

#### **DISCUSSION:**

Redistricting is the process by which supervisorial district boundaries are drawn every 10 years to ensure each district has the same number of people. The boundaries of the supervisorial districts shall be adopted by the Board no earlier than August 1, 2021. The final map must be adopted 174 days before the June 7, 2022, Statewide Direct Primary Election, which is December 15, 2021.

In adopting the updated supervisorial districts, the Board of Supervisors must comply with the requirements of the U.S. and California Constitutions, the Voting Rights Act, and Elections Code Section 21500 et seq. These authorities require that districts be based on total population and must have substantially equal population per district. Additionally, these authorities generally prohibit using race as a predominate criteria for redrawing districts or diluting the voting rights of racial or language minority communities to elect representatives of their choice. Further, under the California Elections Code, the updated districts must be redrawn using the following criteria, in order of priority:

- 1. To the extent practicable, districts must be geographically contiguous;
- 2. To the extent practicable, districts must maintain the geographic integrity of neighborhoods and communities of interest;
- 3. To the extent practicable, districts must minimize division of cities or census designated places;
- 4. Boundaries must be easily identifiable and, if possible, bound by natural/artificial barriers; and
- 5. To the extent practicable, districts must not favor or discriminate against any political party.

#### Voting Rights Act - Section 2 Analysis

The California Fair and Inclusive Redistricting for Municipalities and Political Subdivisions (FAIR MAPS) Act mandates that supervisorial district boundaries comply with the Federal Voting Rights Act (VRA) of 1965 (U.S.C Sec. 10301 et seq.). To ensure compliance with the VRA, the County contracted with census and redistricting experts at Q2 Data and Research, LLC, as well election law experts at Olson Remcho. Also, the County consulted with Dr. Megan A. Gal, PhD, GISP, an expert in VRA compliance, research, and instruction. County Counsel, the experts, the Redistricting Steering Committee, and Ad Hoc Citizen Advisory Redistricting Commission have worked together to draw maps that are in compliance with the VRA.

County Counsel and attorneys from Olson Remcho (the "legal team") have identified an issue concerning the VRA. Section 2 of the VRA aims to ensure equal opportunity to participate in the political process. It does this by taking a "results based" approach (i.e., analyzing past elections to determine whether a minority group has the ability to elect representatives of their choice). Case law derived from Section 2, primarily *Thornburg v. Gingles* (*Thornburg v. Gingles*, 478 U.S. 30 1986) lays out the relevant test. To bring an action for a VRA Section 2 violation, a minority group must be able to show that (1) they are geographically compact enough to comprise a majority in a district, (2) that they typically vote together for a shared candidate of choice, and (3) that they typically vote together in a way that usually prevails over the minority candidate of choice. The experts analyzed the census results and identified that Hispanics in Stanislaus County likely meet the above listed factors. Consequently, there is a risk that, as currently drawn, the district lines could result in Hispanic vote dilution.

After their analysis, the legal team has determined the appropriate way to remedy this situation is to increase the Hispanic citizen voting age population ("CVAP") in a "majority minority district" to create a single district that has a sufficiently large number of Hispanic voters to elect candidates of choice. Currently, District 5 is a majority-plus Hispanic CVAP district with a Hispanic CVAP of 53.93%. While it would be theoretically possible to draw two Hispanic CVAP majority districts of 50.1%, those districts are expected to underperform due to historically low voter turnout in the demographic and would not be a sufficient remedy.

The best option is to compensate for low voter turnout and to create a single district that exceeds the current Hispanic CVAP of 53.93%. Currently, the Commission is working to draw district boundaries to increase that number while adhering to the redistricting criteria required by state law.

#### Map-Drawing Meetings

The Commission has met 10 times—and will meet four additional times—to review County Census data and maps, give feedback and input on the data and maps, and recommend Supervisorial District (map) alternatives in consultation with and assistance from the Steering Committee and Project Team (who were in attendance as well and will continue to be so).

	Meeting Type	Date	Time	Location
1.	Map-Drawing Meeting	Monday, October 4, 2021	6:00–7:00 p.m.	County Veteran's Center
2.	Map-Drawing Meeting	Thursday, October 7, 2021	6:00–7:00 p.m.	County Veteran's Center
3.	Map-Drawing Meeting	Monday, October 18, 2021	6:00–7:30 p.m.	County Veteran's Center
4.	Map-Drawing Meeting	Thursday, October 21, 2021	6:00–7:00 p.m.	County Veteran's Center
5.	Map-Drawing Meeting	Thursday, October 28, 2021	6:00–7:00 p.m.	County Veteran's Center
6.	Map-Drawing Meeting	Thursday, November 4, 2021	6:00–7:30 p.m.	County Veteran's Center
7.	Map-Drawing Meeting	Tuesday, November 9, 2021	6:00–7:30 p.m.	County Veteran's Center
8.	Map-Drawing Meeting	Wednesday, November 10, 2021	6:00–7:30 p.m.	County Veteran's Center
9.	Map-Drawing Meeting	Monday, November 15, 2021	6:00–8:00 p.m.	County Veteran's Center
10.	Map-Drawing Meeting	Wednesday, November 17, 2021	6:00–8:00 p.m.	County Veteran's Center
11.	Map-Drawing Meeting	Monday, November 22, 2021	6:00–9:00 p.m.	County Veteran's Center
12.	Map-Drawing Meeting	Tuesday, November 23, 2021	6:00–9:00 p.m.	County Veteran's Center
13.	Map-Drawing Meeting	Monday, November 29, 2021	6:00–9:00 p.m.	County Veteran's Center
14.	Map-Drawing Meeting	Tuesday, November 30, 2021	6:00–9:00 p.m.	County Veteran's Center

#### Draft Supervisorial District Map Alternative 1

The State of California released redistricting data later than was originally anticipated. Redistricting data was first available in late September, but was originally anticipated in late March. As Information Technology Central (ITC) completed their analysis of the available data, the relevant data and maps were provided to the Commission. The late release of data has slowed the Commission's work, but the Commission is available and committed to meet as needed to complete the necessary work at hand.

Discussions on the first draft map alternative began with an analysis of the County's total population, which is now 554,730. According to the 2020 Census, the majority of the County's 554,730 residents are Hispanic (48%) and Non-Hispanic White (38%) with the remaining population being Black/African American (3%), Asian (6%), Native Hawaiian or Other Pacific Islander (1%), American Indian/Alaska Native (1%), and Other (1%) (percentages do not total 100% because of rounding).

After reviewing this data from the State of California Official 2021 Redistricting Database, ITC identified four Census Blocks that spanned more than one existing Supervisorial District. These Census Blocks, labeled A, B, C, and D, were the focus of the Commission's review.

After review, the Commission voted unanimously on November 9, 2021 to assign these four Census Blocks into a Supervisorial District boundary. The results are listed in the table below (a more detailed description of the location of each Census Block is available in Attachment 2) and Supervisorial District Map Alternative 1 reflects the Commission's recommendation (see Attachment 3).

Census Block	Location	Spans Districts	District Recommendation
A	Northwest Modesto	3 and 4	3
В	East Modesto	1 and 4	1
С	East Modesto	1 and 4	4
D	South Modesto	4 and 5	4

The table listed below provides data on the County's 2020 population in each District (as outlined in Supervisorial District Map Alternative 1), the equal population target (Elections Code 21500(b)), County's 2010 population, and the population change.

District	2020 Equal Population		2010	Population Change	Percent Change
	Population	Target	Population	(2010 to 2020)	(2010 to 2020)
1	111,386	110,946	101,747	+9,639	+9%
2	108,668	110,946	102,201	+6,467	+6%
3	109,511	110,946	103,640	+5,871	+6%
4	110,068	110,946	101,971	+8,097	+8%
5	115,147	110,946	104,892	+10,255	+10%

State law requires that each draft district boundary map be accompanied by information on the total population, citizen voting age population (CVAP), and racial and ethnic characteristics of the citizen voting age population of each proposed supervisorial district, to the extent the county as that data. Attachment 4 provides this required data.

#### Draft Supervisorial District Visualization 2 and 3 (Under Development)

After finalizing Draft Supervisorial District Map Alternative 1, the Commission agreed to pursue further discussions that would lead to additional draft maps. The Commission has reviewed, and is continuing to review, redistricting data and Supervisorial boundaries. Although these discussions have not yet resulted in a formal recommendation of an additional draft map(s), the Commission has been working toward identifying new District boundaries, which are titled Visualizations 2 and 3 (see Attachments 5 and 6). Because these visualizations have not been finalized and ITC has yet to conduct a final analysis and review of these visualizations, it has not yet been determined if these visualizations comply with the required Redistricting criteria. Therefore, detailed data and boundaries are not yet available on these visualizations.

#### Map-Drawing Tutorial Sessions

To assist the Commission and general community members on how to use the County's online Redistricting mapping data and tool, the Project Team held four map-drawing tutorial sessions: two sessions specifically for Commission members and two sessions in the community for community members at large.

	Meeting Type	Date	Time	Location
1.	Tutorial Session	Monday, November 8, 2021	10:00 a.mNoon	Human Relations Department
2.	Tutorial Session	Tuesday, November 9, 2021	4:00–6:00 p.m.	County Veteran's Center
3.	Tutorial Session	Wednesday, November 17, 2021	10:00 a.mNoon	West Modesto Collaborative
4.	Tutorial Session	Thursday, November 18, 2021	6:00–8:00 p.m.	Assyrian American Civic Club

#### Public Hearings

The County will hold four public hearings to receive comments and input from the public on the proposed redistricting options (currently, Supervisorial District Map Alternative 1) submitted by the Commission. The four public hearing dates and details are as follows:

	Meeting Type	Date	Time	Location
1.	Draft Public Hearing	Monday, November 8, 2021	6:00 p.m.	Board Chambers
2.	Draft Public Hearing	Tuesday, November 23, 2021	11:00 a.m.	Board Chambers
3.	Draft Public Hearing	Monday, December 6, 2021	11:00 a.m.	Board Chambers
4.	Adoption Public Hearing	Monday, December 13, 2021	11:00 a.m.	Board Chambers

The Commission has discussed having additional public outreach sessions. The Project Team is considering the possibility of holding these sessions, time permitting.

The County is also required to publish all draft maps, along with specified information regarding the maps, at least seven days prior to their adoption. Throughout the redistricting process, the County must allow the public to submit testimony or draft maps in writing and electronically. The County must also record all public comments and Board deliberation regarding proposed maps.

#### POLICY ISSUE:

In accordance with the requirements of the U.S. and State of California Constitutions, the Voting Rights Act, and Elections Code Sections 21500 et seq., the Board of Supervisors is required to use decennial U.S. Census data to adjust its supervisorial districts so that the districts are substantially equal in population and comply with additional criteria as outlined in the Elections Code.

#### FISCAL IMPACT:

There is no additional fiscal impact associated with the staffing recommendations to hold a public hearing. The project budget for redistricting is \$100,000, as approved by the Board of Supervisors in the First Quarter 2020–2021 Financial Review. Sufficient appropriations exist in the legal budget to support this project.

#### BOARD OF SUPERVISORS' PRIORITY:

This project is consistent with the Board Priority of *Delivering Efficient Public Services*, as this project will provide fair and effective representation for all residents of the County and ensure maximum public participation in the 2021 Supervisorial Redistricting process.

#### **STAFFING IMPACT:**

Existing County staff will continue to manage and support the Redistricting Project.

#### CONTACT PERSON:

Damian J. Martinez, Senior Management Consultant

(209) 353-6435

#### ATTACHMENT(S):

- 1. Updated Communities of Interest Form Submissions Spreadsheet
- 2. Census Block Descriptions
- 3. Supervisorial District Map Alternative 1
- 4. Race and Ethnicity and Citizen Voting Age Population Data
- 5. Supervisorial District Visualization 2
- 6. Supervisorial District Visualization 3

#	Submission Type	Question 1 Are you a resident of Stanislaus County?	<u>Question 2</u> If you had to name and identify your community, what would it be?	<u>Question 3</u> What interests and activities does your community share?	<u>Ouestion 4</u> What is important to your community that brings it together?		Question 5 s your community located?	Contact Information	BOS District
1	COI Website Tool	yes	Small town feel	outdoor walking	pride in home ownership	Described	Dana Lane near Sunrise	Not Provided	4
2	COI Website Tool	yes	Grayson/Westley	We are sa Spanish speaking community that enjoys cultural events and recreational events.	Our common Language and our need to improve activities for our youth and seniors.	Drew on Map		rmataka@yahoo.com	5
3	COI Website Tool	yes	in art and kids social	families, school, music, art, good food, cultural diversities as it brings in different flavors.	Individuall freedom with out harm to others. Options and choices.	Described	City of Oakdale Westside	Not Provided	1
4	COI Website Tool	yes	Turlock/Modesto	College	Diversity	Described	Between Stan State and Turlock Jr. High	Kami khushvirs_mail@yahoo. com	2
5	COI Website Tool	yes	Modesto	none as far as I am aware of	integration and cohesion.	Described	Village one	Not Provided	1
6	Spanish Form	yes		At Patterson we like to do events to help small businesses, like the Apricot Party that was held every year before COVID.	The peacefulness of the city, and scanty vandalism. What we want is for there to be more rental homes because many of us have lived here for more than ten years. We would like to see houses made specifically for rent.	Described	It is off [Interstate] I-5 and Highway [State Route] 33. In between [the towns of] Newman and Westley.	Not Provided	Not Provided

### Community of Interest (COI) Submissions

#	Submission Type	Ouestion 1 Are you a resident of Stanislaus County?	<u>Ouestion 2</u> If you had to name and identify your community, what would it be?	<u>Question 3</u> What interests and activities does your community share?	<u>Question 4</u> What is important to your community that brings it together?	Where is	Question 5 s your community located?	Contact Information	BOS District
7	Spanish Form	yes	Nice city	Football (soccer), Children, Riding bicycles	I would like a hospital because when a child get sick s/he has to be taken [all the way] to Modesto. •I would like them to make more streets or highways so that there would not be so much traffic on Ward Street.	Described		Not Provided	Not Provided
8	Spanish Form	yes	Clean and tidy	There is sports for children in the community — for example, swimming; Activities for the elderly; Activities for people of all ages, for example: dancing, exercise.	I wish there were more activities in schools for children — for example, sports; Also that there would be a hospital and another secondary school.	Described	Sprerry and Balwin Street	Not Provided	Not Provided
9	Spanish Form	yes	A quiet community; A clean community	(community volunteerism promoters) bring dance and	More roads because there is a lot of traffic on Ward Street and also that they do another high school because there is only one in the community and many people come from Westley and Newman. I would like you to make another one for the convenience of the students.	Described	South Del Puerto Ave. and E Street	Not Provided	Not Provided
10	Spanish Form	yes	Patterson, CA	In my community the activity we share is the Apricot Fair	The most important thing that unites us in our community is the opportunities for new things.	Described	It is located in Patterson, California.	Melissa Garcia (209) 400-4669	Not Provided

#	Submission Type	Question 1 Are you a resident of Stanislaus County?	Question 2 If you had to name and identify your community, what would it be?	Question 3 What interests and activities does your community share?	<u>Ouestion 4</u> What is important to your community that brings it together?	Where is	Question 5 s your community located?	Contact Information	BOS District
11	Spanish Form	yes	Patterson, and S. Street	Parades at Christmas and Halloween help people. That there were more programs for people	Helping children when they enter school. Help people more.	Described	Patterson and S Street	Andrea Canela (209) 895-0365	Not Provided
12	Spanish Form	yes	First Street on Walnut	The Fair of the Eggs (Easter). The children really enjoy it.	1 2 11	Described	First Street on Walnut	Elias Gavela	Not Provided
13	Spanish Form	yes	Patterson, C Street	School Fair; Christmas trees in Central Park in Patterson.	That there is a control over rental [pricing] because they are high and the owners do not care about the economic problem[s] of the tenants. Also more opportunities for young people [access to] college [and for them] to be able to pay it	Described	Patterson, C Street	Gerardo Morales (209) 570-9422	Not Provided
14	Spanish Form	yes	First Street on Walnut	Christmas parades. Very exciting. Santa makes the tour of Patterson.	Get First Street fixed. It is in very bad condition. Establish [speed] limits. Do road markings	Described	First Street on Walnut	Fatima Morales (209) 262-4426	Not Provided
15	Spanish Form	yes	First Street on Walnut	The Halloween parade. It is exciting. All the children in costumes. Families get together.	Provide more security in the community. More job opportunities.	Described	First Street on Walnut	Oscar Gavela (209) 894-5342	Not Provided
16	Spanish Form	yes		Donations and programs	More programs for the undocumented	Described	Patterson	Guadalupe L. (510) 953-9379	Not Provided
17	Spanish Form	yes	Patterson and S Street	The field and the parades	More benefits for people who need help	Described	Patterson and S Street	Jose Morales (209) 229-6152	Not Provided

#	Submission Type	Question 1 Are you a resident of Stanislaus County?	<u>Question 2</u> If you had to name and identify your community, what would it be?	Question 3 What interests and activities does your community share?	<u>Question 4</u> What is important to your community that brings it together?	Where is	Question 5 s your community located?	Contact Information	BOS District
18	Spanish Form	yes	[Preserve the Del Puerto Canyon] ; Traffic Congestion: Las Palmas - to Walnut and to Olive; This Reduces Traffic Congestion	The hours that mothers drop their children off at school; Stop signs - traffic lights, and another route for transportation, to reduce traffic congestion.	Support groups, Schools, Meetings with 'Promotoras' (community volunteerism promoters), to serve the community, That we contribute with the Fiesta del Apricot —and other activities.	Described	[Preserve Del Puerto Canyon and make it a National Park] Las Palmas - Fig Avenue to Sperry or Las Palmas to Sycamor - Olive - Baldwin	Maria Quintana 209 -353 -6852	Not Provided
19	Spanish Form	yes	[Preserve Del Puerto Canyon and make it a National Park] Las Palmas, Walnut and Olive.	Traffic congestion in the morning and afternoon and during school hours. Place Stop signs, traffic lights and re-formulate routes to eliminate or reduce so much traffic	exercise; Meetings with	Described	The Del Puerto Canyon 250 E Las Palmas Ave. Las Palmas, Walnut and Olive	Maria Aldana	Not Provided
20	Spanish Form	yes	Patterson	The benefit of the community in general	More attention on street and park lights, making sure streets are well maintained, and that parks and trees are well maintained.	Described	Parque Condor Ct. and Blue Heron: check lights.	Patricia Jiménez (408) 772-1615	Not Provided

#	Submission Type	Ouestion 1 Are you a resident of Stanislaus County?	<u>Ouestion 2</u> If you had to name and identify your community, what would it be?	<u>Ouestion 3</u> What interests and activities does your community share?	<u>Ouestion 4</u> What is important to your community that brings it together?	Question 5 Where is your community located?	Contact Information	BOS District
21	Spanish Form	yes	Patterson	Need of clean water, more schools as our population has grown. Fix the traffic lights, hospitals for emergencies. Reserve Del Puerto Canyon for recreational activities and our natural habitats	The apricot Fiesta brings all our community together. Recreational activity, as a Patterson 'Promotora', our volunteer group activity brings us together. Parks, fairs, community events	Described There has been construction going on for months on Hartley, Las Palmas heading towards West Main, the traffic lights have been a problem there is always road rage, accidents. It is a big problem that goes to students and commuters —people like me that live in the neighborhood	Marlene Leal (209) 895-0948	Not Provided
22	Spanish Form	yes	Patterson, M St and Second St.	Community exercise for all ages, and educational workshops on mental health and physical health.	More schools. (There is overcrowding in schools). 4- hour medical care (Hospital). Spaces to exercise (Gymnasiums). Construction of alternate roads to reach schools —especially Walnut Grove School— that only has one entrance and one exit; Water quality; Preserve the Del Puerto Canyon. •Construc•on of Community Center; Construction of new streets due to the high traffic in and out of schools.	Described Patterson M St. and Second St.	Shanet C. Rangel	Not Provided

#	Submission Type	Question 1 Are you a resident of Stanislaus County?	<u>Ouestion 2</u> If you had to name and identify your community, what would it be?	Question 3 What interests and activities does your community share?	<u>Question 4</u> What is important to your community that brings it together?	Where is	Question 5 s your community located?	Contact Information	BOS District
23	Spanish Form	yes	It is a community of East Toyon Ln., Patterson	Exercise, biking, walking, Walk in the park, Water quality, Preserve the Grand Canyon	Living with my fellow 'Promotoras' (community volunteerism promoters) from Patterson, food delivery and substance control. We need other schools —because they are overcrowded— and a hospital - that's a priority	Described	Toyon Ln.	Dolores Ramírez	Not Provided
24	Spanish Form	yes	Sperry and Ward	In my community we meet for exercise and different physical activities; More schools are needed for the population; Community Center	Improve the Traffic congestion situation, access roads; The Apricot Festival; Exercise; School activities; Volunteering	Described	Sperry and Clover. Traffic signals are needed. Also at Sperry & Ward. We need more traffic signaling and more access roads and alternate roads.	Mirna Market	Not Provided
25	Spanish Form	yes	Heartland Ranch	Exercise for women, walks.	We are united by the need for more night lighting, and more control with traffic during school hours. The need for an emergency path or exit at Walnut Grove School.	Described	American Eagle — heavy traffic on this street. Preserve the area of the Del Puerto Canyon.	Nora Loza	Not Provided

#	Submission Type	Question 1 Are you a resident of Stanislaus County?	<u>Question 2</u> If you had to name and identify your community, what would it be?	Question 3 What interests and activities does your community share?	<u>Question 4</u> What is important to your community that brings it together?	Question 5 Where is your community located?	Contact Information	BOS District
26	Spanish Form	yes	Patterson	I believe that the main interest that I share with my community is the education of our children. We are a community that has many school-age children.	Everything! The city itself UNITES us as a community. Its streets are clean and orderly. Its schools, its supermarkets and other commercial establishments that are in the city. Our parks.	Described Patterson is located within the Stanislaus County limits near International [Interstate] Highway 5 heading East towards the city of Turlock or Interstate [State Route] 99. The Stanislaus River runs through the city [County]. We are very close to the communities of Newman, Greyson, Wesley, among others.	Avelina Peraza	Not Provided
27	Spanish Form	yes	Patterson; Del Puerto Canyon; Traffic congestion	Better water, Lack of jobs, Need for schools, Improve transportation routes to different points, Preserve the Del Puerto Canyon to be converted into a National Park, Routes to improve traffic flow - Olive and Hartly, Route Ivy [Ave] to get to Baldwin. Build a gym for the general public's health on Walnut and First Street; Another place to locate the gym is [would be] on Sperry and Clover streets.	Voluntary 'Promotoras' (community volunteerism promoters), Community Center, exercise at Dance with the 'Promotoras', Go to Del Puerto Canyon and connect with nature.	Described Ivy and Baldwin Olive and Hartly Hwy 33 to Sperry to Del Puerto Canyon.	Alberto M Reynoso	Not Provided

#	Submission Type	Ouestion 1 Are you a resident of Stanislaus County?	<u>Ouestion 2</u> If you had to name and identify your community, what would it be?	Question 3 What interests and activities does your community share?	What is important to your Where i community that brings it together?		Question 5 s your community located?	Contact Information	BOS District
28	Spanish Form	yes	Walnut; Bennett Drive	There too much traffic on Walnut and Bennet streets when people drop off and pick up their children from school. I wish they were to open a street from Hartly to Olive Street. I would like a Stop sign on Lojan and Walnut streets. I also want the Del Puerto Canyon to be conserved and converted into a National Park. Improve the water we drink.	Participation in events like the Apricot Festival; Events with 'Promotoras' (community volunteerism promoters); Sports. The exercise with the 'Promotoras'; Social groups; Church; events in the [Del Puerto] Canyon	Described	Walnut and Bennett Dr., with Bennett and Del Puerto Canyon. Sperry and Clover	Maricela Rodriguez (209) 846-5959	Not Provided
29	Spanish Form	yes	Patterson & C Street	Hold events in the park to give backpacks to children.	Fighting vandalism and fights, That people do not litter in the fields, That there be more sports programs for low-income youth.	Described	Patterson & C Street	Susana Morales (209) 894 - 9275	Not Provided
30	COI Website Tool	yes	Southwest Modesto	language, food, neighborhood culture, social activities	Language, food, neighborhood culture, social activities	anguage, food, Drew on eighborhood culture, Map			3,5
31	COI Website Tool	yes	Punjabi/Sikh Community	Sikh Temple gatherings, Indian grocery stores/restaurants, park related activities, sports gatherings	My community is primarily brought together by religion and culture	Drew on Map		Jasmine Kaur - jasmine@jakara.org	5
32	COI Website Tool	yes	agricultural and rural	agriculture, r-H, baseball, Shiloh School	agriculture	Described	About 4 miles on the west side of Modesto. Near Paradise and Stone St.	Mary-Lynn Ott	3

# Submission Type	Question 1 Are you a resident of Stanislaus County?	Question 2 If you had to name and identify your community, what would it be?	Question 3 What interests and activities does your community share?	Question 4 What is important to your community that brings it together?	Question 5 Where is your community located?	Contact Information	BOS District
Total Submission	S						
Online:	8						
Spanish Paper Form:	24						
English Paper Form:	0						
Orally at Meeting:	0						
Mail (Clerk of the Board):	0						
Phone/Text:	0						
Email:	0						
Libraries:	0					Last Updated:	11/9/2021



Stanislaus County Chief Executive Office 1010 10<sup>th</sup> Street, Suite 6800 Modesto, CA 95354

### **STANISLAUS COUNTY REDISTRICTING 2021**

#### **CENSUS BLOCK DESCRIPTIONS**

Block "A"

Starting in the southwest corner located in the middle of Ladd Road between Stoddard Road and Dale Road. Then, traveling north to the Stanislaus River. Then, east along the Stanislaus River until the northern tip of the property line of parcel 004-075-049. Then, southeast along the property line of parcel 004-075-049 to Carver Road. Then south along Carver Road to Ladd Road. Then, west along Ladd Road to the starting point.

Block "B"

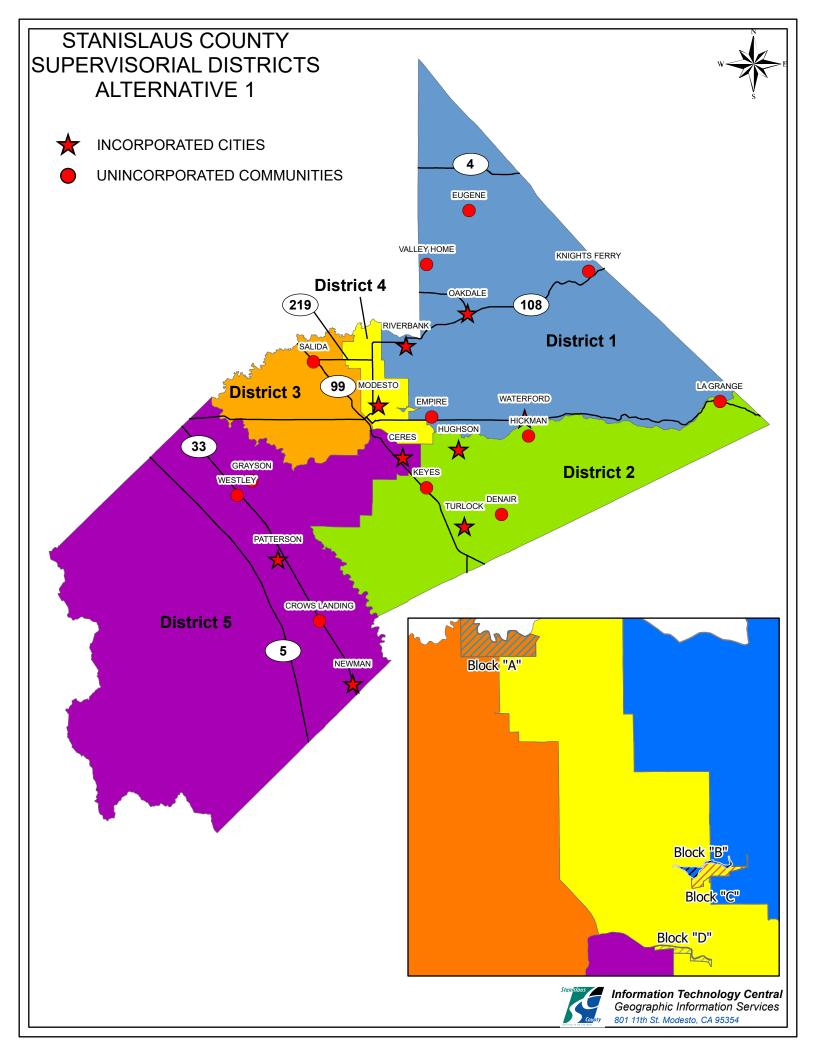
Starting at the intersection of Oakdale Road and Scenic Road, travel east along Scenic Road until Scenic Bend. Then, travel along Scenic Bend until it meets Scenic Road. Then, travel east along Scenic Road until Wycliffe Drive. Then, travel along Wycliffe Drive until it meets Scenic Road. Then travel east on Scenic Road for 150 feet. Then, travel southeast along the east side of property line of parcel 068-023-001 until Dry Creek. Then travel west along Dry Creek until it meets El Vista Avenue. Then, north along El Vista Avenue to the starting point.

Block "C"

Starting at the intersection of North Riverside Drive and El Pasado Drive, travel north along North Riverside drive until it meets Dry Creek. Then, travel east along the Dry Creek until it meets the property southern boundary of parcel 068-024-003. Then, travel east along the southern boundary of parcel 068-024-003 until the southeast corner. Then, travel north along the east site boundary of parcel 068-024-003 until it meets Dry Creek. Then, travel east along the Dry Creek until it meets Claus Road. Then, travel south along Claus Road until the intersection of Claus Road and Garst Road. Then, travel west along the northern side of Modesto Irrigation District cannel number 2 until it meets North McClure Road. Then, travel south along North McClure Road until it meets Dry Creek Road. Then, travel west along Dry Creek Road until it meets Lincoln Avenue. Then, travel south along Lincoln Avenue for 890 feet to the entrance of property, "The Villas At Creekside," parcel 033-093-121. Then, travel west until the end. Then, travel north along the road inside the property until it meets Pamplona Way. Then, travel west along Pamplona way until it meets Capistrano Road. Then, travel south on Capistrano Road until the intersection at El Pasado Drive. Then, travel west along El Pasado Drive to the starting point.

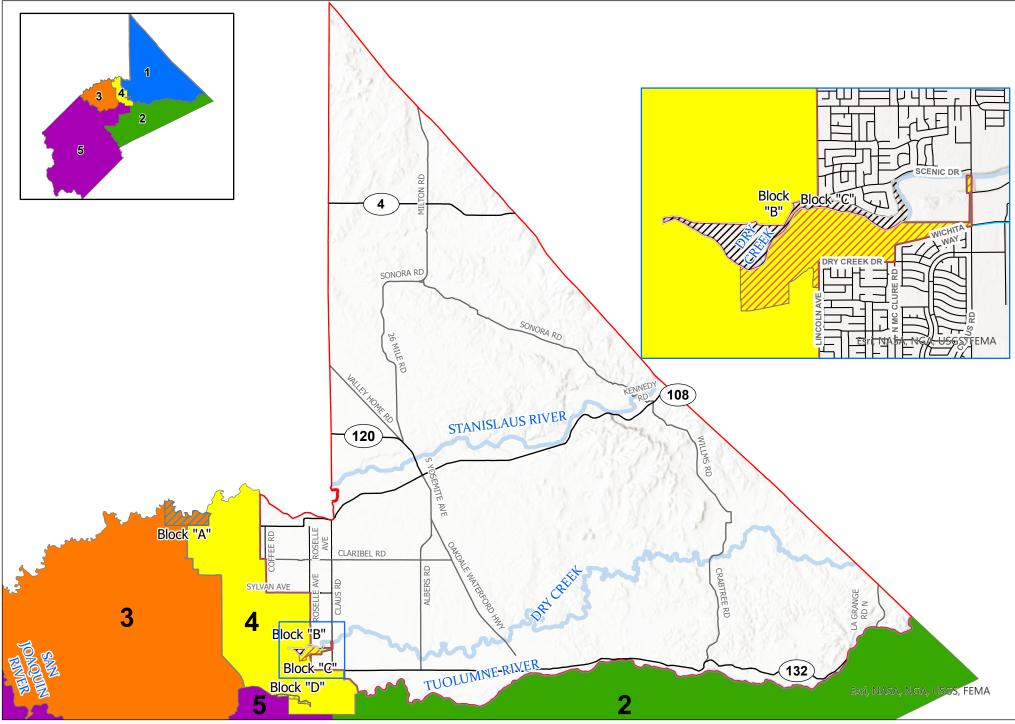
Block "D"

Starting at the intersection of River Road and Richland Avenue, travel north to the Tuolumne river. Then, travel east along the Tuolumne River until it meets Mitchell Road. Then, travel south along Mitchell Road until it meets River Road. Then, travel west along River Road until it meets North Central Avenue. Then, travel north along Central Avenue until it meets River Road. Then, travel west along River Road to the starting point.



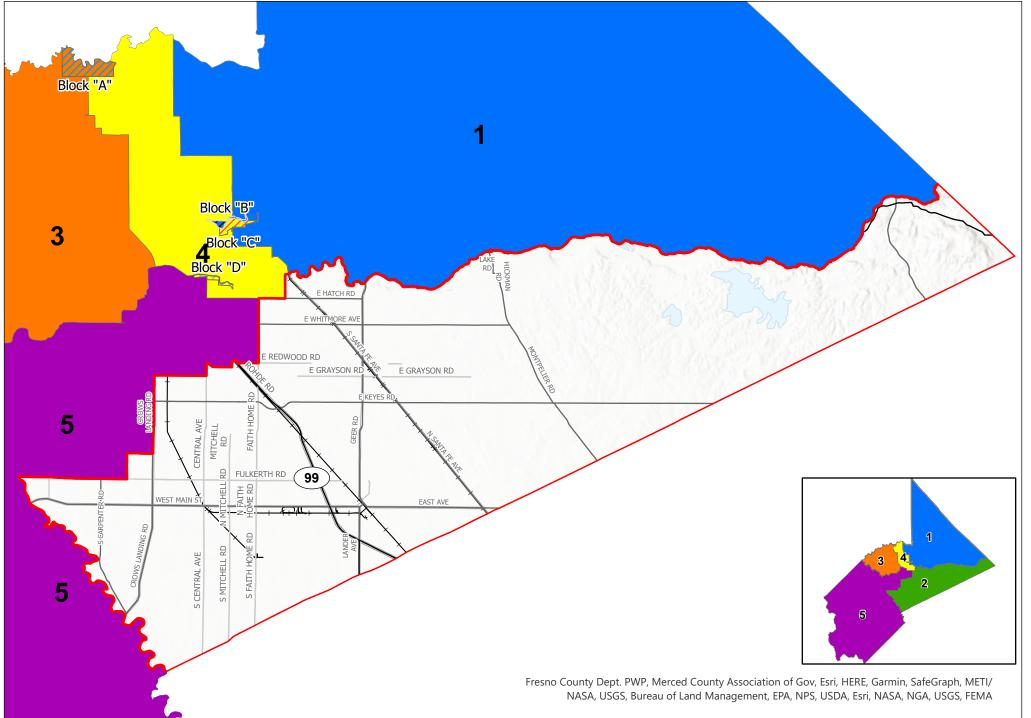


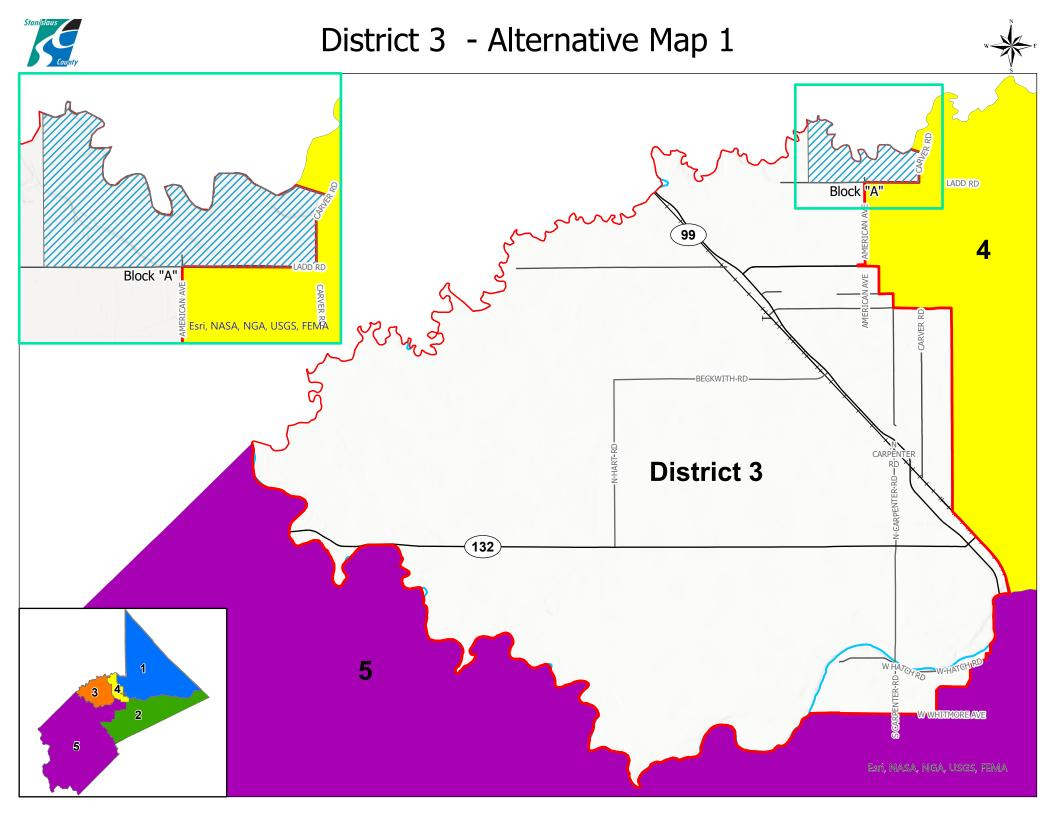
# **District 1 - Supervisorial Alternative Map 1**





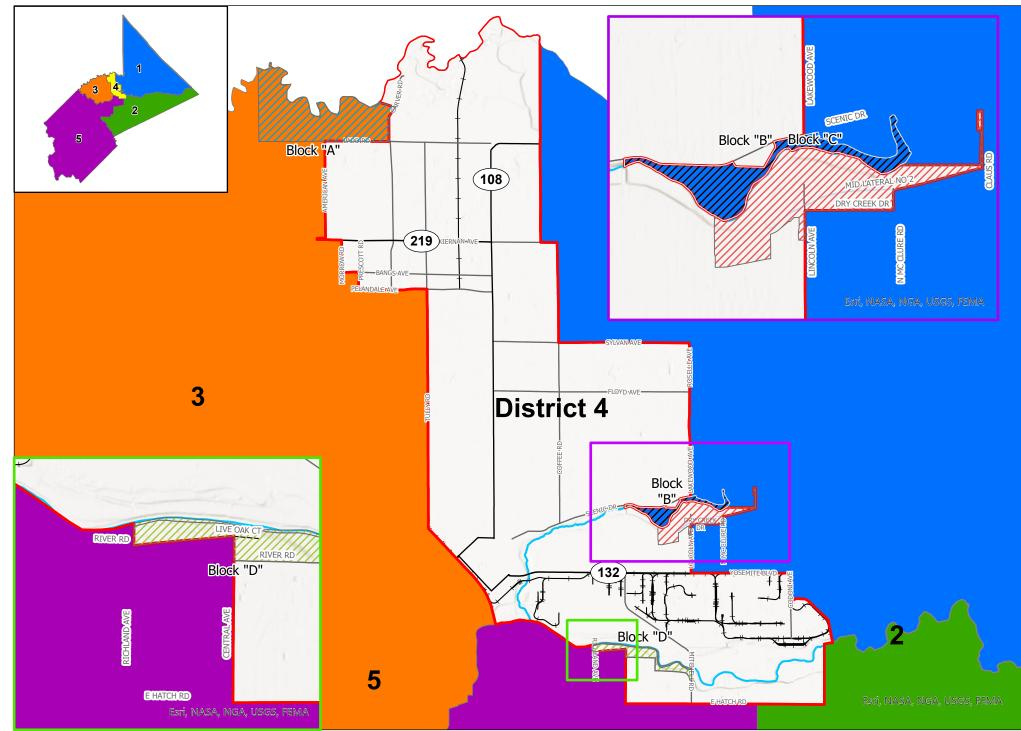
## District 2 - Alternative Map 1







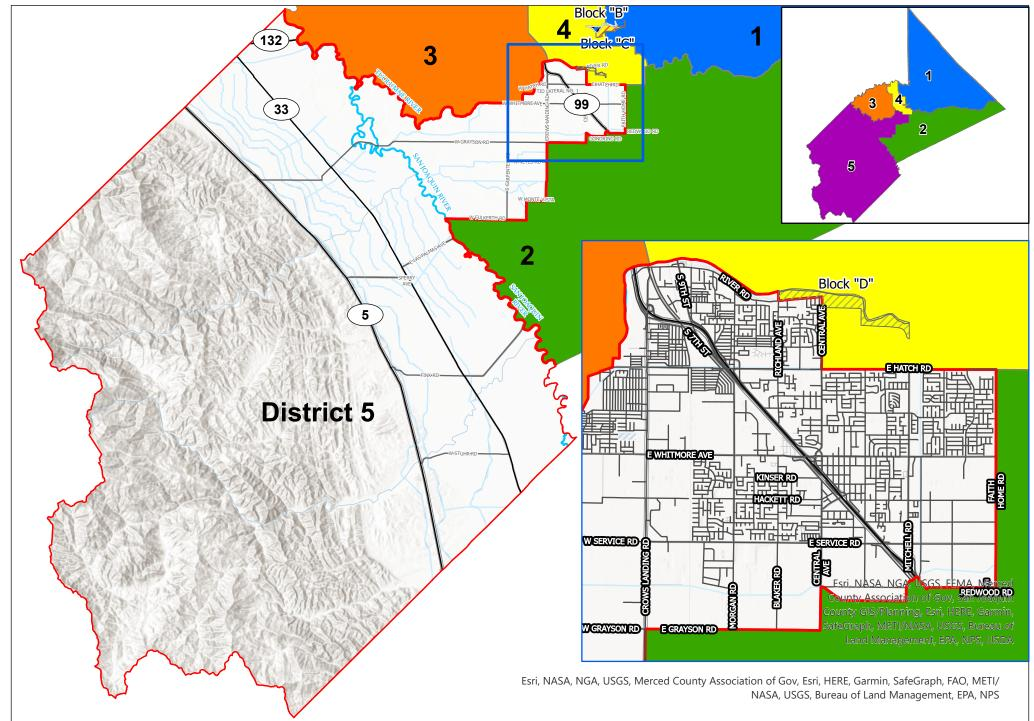
## District 4 - Alternative Map 1





# District 5 - Alternative Map 1





#### Supervisorial District Map Alternative 1

#### Census Population with Race/Ethnicity and Citizen Voting Age Population

			CRITERIA #1														
											0/ - <b>( )</b>	All LAL Com			% NH		
											% of NH	NH Native		NH American			
										NH Black or	Black or	Hawaiian or	% of NH Native	Indian or	Indian or		
		Population							% of NH	African	African	Other Pacific			Alaska	NH	% of NH
Supervisorial	Population	Difference	% Deviation	Hispanic	% of Hispanic	NH White	% of NH White	NH Asian	Asian	American	American	Islander	Pacific Islander	Native	Native	Other	Other
District 1	111,336	390	0.35%	44,524	39.99%	52,814	47.44%	5,066	4.55%	2,086	1.87%	737	0.66%	511	0.46%	567	0.51%
District 2	108,668	-2,278	-2.10%	46,527	42.82%	49,037	45.13%	5,935	5.46%	1,580	1.45%	324	0.30%	539	0.50%	522	0.48%
District 3	109,511	-1,435	-1.31%	57,886	52.86%	33,046	30.18%	8,566	7.82%	3,642	3.33%	1,030	0.94%	516	0.47%	540	0.49%
District 4	110,068	-878	-0.0080	40,248	36.57%	50,329	45.73%	7,330	6.66%	4,046	3.68%	870	0.79%	665	0.60%	664	0.60%
District 5	115,147	4,201	0.0365	77,563	67.36%	23,392	20.31%	6,286	5.46%	3,168	2.75%	761	0.66%	413	0.36%	529	0.46%
Total Pop	554,730			266,748	48.09%	208,618	37.61%	33,183	5.98%	14,522	2.62%	3,722	0.67%	2,644	0.48%	2,822	0.51%
-																	

			CRITERIA #2											
								-	DOJ NH	% of DOJ			DOJ NH	% DOJ NH
									Black or	NH Black or	NH Native		American	American
							DOJ NH	% of DOJ	African	African	Hawaiian or	% of NH Native	Indian or	Indian or
		CVAP 2019 % of	Hispanic CVAP	% of Hispanic	NH White	% of NH White	Asian CVAP	NH Asian	American	American	Other Pacific	Hawaiian or Other	Alaska	Alaska
Supervisorial	CVAP 2019	Total Pop	2019	CVAP 2019	CVAP 2019	CVAP 2019	2019	CVAP 2019	CVAP 2019	CVAP 2019	Islander	Pacific Islander	Native	Native
District 1	70,580	63.39%	20,489	29.03%	43,751	61.99%	3,193	4.52%	1,280	1.81%	606	0.86%	1,022	1.45%
District 2	69,849	64.28%	20,639	29.55%	42,802	61.28%	3,673	5.26%	1,409	2.02%	230	0.33%	936	1.34%
District 3	66,285	60.53%	25,565	38.57%	30,472	45.97%	5,154	7.78%	2,896	4.37%	720	1.09%	921	1.39%
District 4	73,566	66.84%	20,113	27.34%	43,476	59.10%	4,811	6.54%	3,270	4.44%	452	0.61%	988	1.34%
District 5	60,680	52.70%	32,723	53.93%	20,024	33.00%	3,237	5.33%	3,233	5.33%	422	0.70%	555	0.91%
Total Pop	340,960	61.46%	119,529	35.06%	180,525	52.95%	20,068	5.89%	12,088	3.55%	2,430	0.71%	4,422	1.30%

